MINUTES OF MEETING OF BOARD OF DIRECTORS OCTOBER 21, 2021

THE STATE OF TEXAS COUNTY OF HARRIS HARRIS COUNTY MUNICIPAL UTILITY DISTRICT NO. 132

The Board of Directors (the "*Board*") of Harris County Municipal Utility District No. 132 (the "*District*") met in regular session, open to the public, at the office of Norton Rose Fulbright US LLP, 1301 McKinney, Suite 5100, Houston, Texas 77010, and via teleconference, on October 21, 2021 at 3:00 p.m.; whereupon the roll was called of the Board, to-wit:

Tim Stine, President Don House, Vice President Gregg Mielke, Secretary Michael Whitaker, Assistant Secretary Vacancy 5000

All members of the Board were present. Also attending all or parts of the meeting were Mr. Nick Bailey of BGE, Inc. ("BGE"), engineers for the District; Ms. Lina Loaiza of Bob Leared Interests, Tax Assessor and Collector for the District; Ms. Karrie Kay of Myrtle Cruz, Inc.("MCI"), bookkeepers for the District; Mr. Allen Jenkins of Inframark ("Inframark"), operator of the District's facilities; and Ms. Kathleen Ellison and Ms. Jane Maher of Norton Rose Fulbright US LLP ("NRF"), attorneys for the District.

Call to Order. The President called the meeting to order in accordance with notice posted pursuant to law, copies of certificates of posting of which are attached hereto as *Exhibit* "A", and the following business was transacted:

1. Board finding of existence of emergency or public necessity making the convening at one location of a quorum of the governmental body difficult or impossible and permitting a meeting by telephone pursuant Section 551.125 of the Texas Open Meetings Act. Upon motion by Director Mielke, seconded by Director House, after full discussion and the question being put to the Board, the Board voted unanimously to find the existence of an emergency or public necessity making the convening at one location of a quorum of the governmental body difficult or impossible and permitting a meeting by telephone pursuant to Section 551.125 of the Texas Open Meetings Act due to COVID-19.

2. **Public Comments**. There were no comments.

3. **Minutes.** Proposed minutes of the regular meeting of September 16, 2021, previously distributed to the Board, were presented for approval. Upon motion by Director Mielke, seconded by Director Whitaker, after full discussion and the question being put to the Board, the Board voted unanimously to approve the minutes of the meeting of September 16, 2021, as presented.

4. **Public Hearing on 2021 Tax Rate.** The President opened the public hearing on the proposed tax rate. There were no public comments. The President closed the hearing.

5. **Adopt Order Setting Tax Rate and Levying Tax.** Ms. Ellison presented to and reviewed with the Board an Order Setting Tax Rate and Levying Tax for 2021 (the "Order"), a

copy of which is attached hereto as *Exhibit B*. Upon motion by Director House, seconded by Director Whitaker, after full discussion and the question being put to the Board, the Board voted unanimously to adopt the Order, thereby levying a tax rate of \$0.083 per \$100 assessed valuation for operation and maintenance purposes.

6. **Approve Amended District Information Form.** Ms. Ellison stated that because the District's tax rate has changed, an amended District Information Form to reflect the new rate needs to be approved. The Board reviewed the Amended and Restated District Information Form reflecting the 2021 tax rate, a copy of which is attached hereto as *Exhibit C*.

The President requested that NRF confirm the language on the Notice to Purchasers section regarding annexation and outstanding bonds. Ms. Ellison stated that the language follows the required language in the Texas Water Code, and that NRF would make sure the language had not been updated.

Upon motion by Director House, seconded by Director Mielke, after full discussion and the question being put to the Board, the Board voted unanimously to approve the Amended District Information Form and authorize its filing in the Harris County Real Property Records.

7. **Review Tax Assessor and Collector's Report and authorize payment of certain bills.** The President recognized Ms. Loaiza, who reviewed with the Board the Tax Assessor and Collector's Report, a copy of which is attached hereto as *Exhibit D*. She reported that 99.49% of the District's 2019 taxes and 99.29% of the District's 2020 taxes had been collected as of September 30, 2021.

Ms. Loaiza presented to and reviewed with the Board the Delinquent Tax Report, a copy of which is attached hereto as *Exhibit E*.

Upon motion by Director House, seconded by Director Mielke, after full discussion and the question being put to the Board, the Board voted unanimously to approve the Tax Assessor and Collector's Report and to authorize payment of check numbers 1691 through 1703 from the Tax Account to the persons, in the amounts, and for the purposes stated in the report.

8. **Review Bookkeeper's Report, authorize payment of bills and approve Investment Report.** The President recognized Ms. Kay, who reviewed the Bookkeeper's Report, the Investment Report, and the Deposit Collateral Report, copies of which are attached hereto as *Exhibit F.*

Upon motion by Director Whitaker, seconded by Director House, after full discussion and the question being put to the Board, the Board voted unanimously to accept the Bookkeeper's Report and to authorize payment of check numbers 11214 through 11251 from the Operating Account to the persons, in the amounts, and for the purposes stated therein.

9. **Review Operations Report and authorize District maintenance and termination of delinquent account.** The President recognized Mr. Jenkins, who reviewed the Operations Reports for September 2021, a copy of which is attached as *Exhibit G*. He reported a 83.9% accountability for the period August 31, 2021 through September 29, 2021. Mr. Jenkins said Inframark would arrange for the commercial meters bigger than 2-inches to be checked for accuracy and would drive the district and check the storm sewer manholes to try and determine if there are any water leaks running directly into storm sewers. Inframark is also going to build a flushing tool with a meter to flush the dead end lines throughout the district to get a more accurate

accountability of the water flushed monthly. Director Whitaker presented to and reviewed with the Board a spreadsheet outlining accountability and the resulting monetary loss to the District from water losses and a diagram of a Differential Pressure Instrument, copies of which are attached hereto as *Exhibit H*. Discussion ensued. The President suggested that Inframark recalibrate the meters at the apartments. It was noted that 94.8% accountability recorded in the September minutes, approved earlier in this meeting, for August was revised subsequent to the September meeting to 88% because it was determined the leak at Lowes was actually metered and the volume was duplicated in the August calculation.

Mr. Jenkins reviewed the Executive Summary and the Major Maintenance Summary for September 2021.

Mr. Jenkins reviewed delinquency. He reported that 107 letters were mailed, 30 delinquent tags were hung, and six accounts were disconnected for non-payment. He noted that there are seven accounts totaling \$1,136.15 to send to Collections for the month.

Upon motion by Director Whitaker, seconded by Director Mielke, after full discussion and the question being put to the Board, the Board voted unanimously to approve the Operations Report, to approve termination of the delinquent accounts in accordance with the terms of the District's Rate Order, and to turn seven accounts totaling \$1,136.15 over to Collections Unlimited of Texas for collection.

10. **Review Engineer's Report, authorize necessary capital projects and authorize capacity commitments.** The President recognized Mr. Bailey, who presented to and reviewed with the Board the Engineer's Report, a copy of which is attached hereto as *Exhibit I*.

Mr. Bailey updated the Board on the District's annual tank evaluations. He stated that additional tank inspections are scheduled for the summer months in 2022.

Mr. Bailey reported on the Waterline Replacement, Phase 2. He stated that the contractor, Android Construction Services, LLC, continues the waterline installation on the project. He presented Pay Estimate No. 6 in the amount of \$101,019.78 for the Board's approval. He discussed extra costs incurred for materials by the contractor and the Board indicated they would consider a change order for such costs.

Mr. Bailey reported on the Waterline Replacement, Phase 3 and stated that BGE has resubmitted construction plans to Harris County and the City of Houston for final approvals.

Mr. Bailey stated that the contractor for the Rehabilitation of Lift Station Nos. 2 and 3, T. Gray Utility & Rehab, has completed the work at Lift Station No. 3 and is waiting on the material to arrive to proceed with Lift Station No. 2.

Mr. Bailey reported on the rehabilitation of the Water Plant facilities and stated that BGE held a preconstruction meeting last week with the contractor, D&M Tank, LLC, and the Notice to Proceed was issued on Monday. He noted that the contractor should be mobilizing to start work at Water Plant No. 1.

Mr. Bailey discussed the drainage on Kings River Road. He stated that at the last meeting, BGE was authorized to move forward on the design of the lowering of the roadside ditch on the south side of Kings River Road to help facilitate drainage in the areas behind the houses on the east side of Kings Crown Ct. He noted that the construction plans will need to be approved and

permitted through Harris County as the proposed work will be located within the county road rightof-way.

Mr. Bailey discussed the Point Holes 8 and 9 Drainage Improvements. He stated that the project involves construction of swales across Point Holes 8 and 9, which will help take flow out of the Sunny Shores drainage system. He noted that BGE presented the golf course staff with the draft easement agreement. He stated that the golf course had a question regarding the payment for the sod. Discussion ensued. It was the consensus of the Board to authorize payment of half of the golf course's cost to purchase sod up to \$10,500.00. The Board discussed the need for a specific location where the golf course expects to put the dirt from construction of the swales.

Mr. Bailey reported on the Storm Sewer on Kings River Point. He stated that T. Gray Utility Rehab has finished the work for the point repairs on the damaged 24" CGMP outfall pipe and restoration of the sink hole areas on the surface. He stated that an invoice in the amount of \$10,810.00 was submitted for payment.

Mr. Bailey reported on the Drainage Channel Outfall to Atascocita Shores and stated that there are a number of areas where a significant amount of dirt and silt have built up, which impedes the drainage capabilities of the channel and reduces the amount of storage capacity in the channel during large rainfall events. He noted that he would continue to search for partnership programs with the Harris County precinct, which might provide partial funding for this type of drainage improvement project.

Mr. Bailey discussed the American Water Infrastructure Act ("AWIA"). He stated that BGE is moving forward with the Emergency Response Plan ("ERP"), which has a December 31, 2021 deadline for certification of compliance. He requested that an agenda item be added for authorization to submit certification of completion for the ERP.

Mr. Bailey reported that the Atascocita Joint Operations Board met on Tuesday, October 19, and stated that design on rehabilitation work for the wastewater treatment plant continues.

Upon motion by Director House, seconded by Director Mielke, after full discussion and the question being put to the Board, the Board voted unanimously to: (1) approve the Engineer's Report; (2) approve Pay Estimate No. 6 to Android Construction Services, LLC in the amount of \$101,019.78 for the Waterline Replacement, Phase 2; and (3) approve the invoice to T. Gray Utility for the storm sewer repair on Kings River Point in the amount of \$10,810.00.

11. **Consider FM 1960 Widening issues, including hook up of new meters.** Mr. Jenkins reported that Inframark finished moving waterlines for the carwash, the apartments at the Lodge at Westlake and at the Scottish Inn. He also stated that Inframark moved the meter at the church. Mr. Bailey reported that the contractor has a few remaining tie-ins. He noted that he submitted a reimbursement request to the Texas Department of Transportation ("TxDOT") for the easement acquisitions and received an initial rejection from TxDOT. He stated that he is coordinating with TxDOT on the resubmission.

12. **Discuss and take action in connection with District communications and website.** The President said that the notice of director vacancy, the notice from the West Harris County Regional Water Authority regarding the fee increase, the 2020 water quality report and the updated budget summary were posted to the website.

13. **Discuss appointment of a director.** The Board reviewed the responses and resumes for the open director position. Discussion ensued. It was the consensus of the Board to authorize Director Mielke to conduct a phone interview with Darrell Jamison, and to report back to the Board.

14. **Other director and consultant reports.** Ms. Ellison reported that Inframark received a demand letter from the owner of the residential property located at 7827 Lake Mist Court in the amount of \$168,827.12. Mr. Jenkins reported that there was a sewer back-up due to a water leak that went into a broken portion of another resident's sanitary sewer line. He noted that the house at 7827 Lake Mist Court was damaged during Hurricane Harvey and had not been repaired. Discussion ensued. It was the consensus of the Board to notify the District's insurance provider of the claim.

Discussion ensued regarding a sinkhole near the private sanitary sewer line serving the former Overlook, the golf center and Life Time Fitness. Mr. Jenkins stated that Inframark can check the line on Sunny Shores to make sure it isn't filling up with sand. The President suggested that NRF draft a letter to the relevant parties requiring them to repair the line within 60 days, or have their water/wastewater services disconnected. Ms. Ellison stated that she would review the District's Rate Order.

15. **Discuss meeting location and time and take appropriate action.** Discussion ensued regarding the location and time of the November Board meeting. It was the consensus of the Board to hold the next meeting on November 18, 2021, at 3:00 p.m. at the NRF office and by teleconference.

THERE BEING NO FURTHER BUSINESS TO COME BEFORE THE BOARD, the meeting was adjourned.

* *

*

The above and foregoing minutes were passed and approved by the Board of Directors on November 18, 2021.

President, Board of Directors

ATTEST:

Secretary, Board of Directors





HARRIS COUNTY MUNICIPAL UTILITY DISTRICT NO. 132 <u>NOTICE</u>

In accordance with Chapter 551, Texas Government Code, take notice that the Board of Directors of Harris County Municipal Utility District No. 132 will meet in regular session, open to the public, at Norton Rose Fulbright US LLP, 1301 McKinney, Suite 5100, Houston, Texas 77010, and by teleconference at <u>3:00 p.m. on Thursday, October 21, 2021</u>. Directors, consultants, and the general public may participate in the meeting by attending the meeting at the location listed or dialing the following number: <u>1-346-248-7799, Meeting ID: 991 4635 8502</u>. Meeting documents can be found at https://www.hcmud132.com/.

VIDEOCONFERENCE MEETING. You can join by computer or any smart device with the Zoom app. Join Zoom Meeting:

https://nortonrosefulbright.zoom.us/j/99146358502

At such meeting, the Board will consider and act on the following matters:

- 1. Board finding of existence of emergency or public necessity making the convening at one location of a quorum of the governmental body difficult or impossible and permitting a meeting by telephone pursuant to Section 551.125 of the Texas Open Meetings Act;
- 2. Receive comments from the public (3 minutes maximum per person);
- 3. Approve minutes of meeting of September 16, 2021;
- 4. Public Hearing on 2021 Tax Rate;
- 5. Adopt Order Setting Tax Rate and Levying Tax;
- 6. Approve Amended District Information Form;
- 7. Approve Tax Assessor and Collector's Report and authorize payment of bills;
- 8. Approve Bookkeeper's Report, authorize payment of bills, review investment report and any necessary changes;
- 9. Approve Operations Report and authorize District maintenance and termination of delinquent accounts;
- 10. Approve Engineer's Report, authorize necessary capital projects, and authorize capacity commitments;
- 11. Consider FM 1960 Widening issues, including hook up of new meters;
- 12. Discuss and take action in connection with District communications and website;
- 13. Discuss appointment of a director;
- 14. Other director and consultant reports;
- 15. Discuss meeting location and time and take appropriate action, and such other matters as may properly come before it.



If, during the course of the meeting covered by this Notice, the Board should determine that a closed or executive session of the Board should be held or is required in relation to any agenda item included in this Notice, then such closed or executive meeting or session, as authorized by the Texas Open Meetings Act, will be held by the Board at the date, hour, and place given in this Notice concerning any and all subjects for any and all gurposes permitted by Sections 551.071-551.084 of the Texas Government Code and the Texas Open Meetings Act, including, but not limited to, Section 551.071 - for the purpose of a private consultation with the Board's attorney on any or all subjects or matters authorized by law.

Persons with disabilities who plan to attend this meeting and would like to request auxiliary aids or services are requested to contact the District's paralegal at (713) 651-5589 at least three business days prior to the meeting so that appropriate arrangements can be made.

Exhibit A

CERTIFICATE OF POSTING NOTICE OF MEETING OF BOARD OF DIRECTORS

623

THE STATE OF TEXAS HARRIS COUNTY MUNICIPAL UTILITY DISTRICT NO. 132 COUNTY OF HARRIS

A

QUALIFIED MERUNHING ACCOMPANIED

I hereby certify that on October 18 2021, I posted the Notice of Meeting of the Board of Directors of Harris County Municipal Utility District No. 132, a true copy of which is attached hereto, in a glass enclosed bulletin board located on the grounds of the District's water plant at 8502 Rebawood, Humble, Texas, within said political subdivision, as required by law.

EXECUTED this <u>18</u> day of October, 2021.

-

Ta

NO PI

con con con

Olen Dustaka



Maher, Jane

From:	The Texas Network <support@texasnetwork.com></support@texasnetwork.com>
Sent:	Saturday, October 16, 2021 11:47 AM
То:	Maher, Jane; Russell Lambert
Subject:	RE: HCMUD No. 132 October Posting

Posted. https://www.hcmud132.com/meetings/index.html

I believe they now need to post an official notice of hearing for tax rates, right? – along with other important tax related documents.

Thank you!

The Texas Network support@texasnetwork.com <u>https://texasnetwork.com</u>

From: Maher, Jane <jane.maher@nortonrosefulbright.com>
Sent: Friday, October 15, 2021 2:27 PM
To: Russell Lambert <russ@texasnetwork.com>
Cc: The Texas Network <support@texasnetwork.com>
Subject: HCMUD No. 132 October Posting

Hi Russ,

Please post the attached documents to the website and return the COP at your earliest convenience.

Thanks,

Jane Maher | Senior Paralegal Norton Rose Fulbright US LLP 1301 McKinney, Suite 5100, Houston, Texas 77010-3095, United States Tel +1 713 651 5589 | Fax +1 713 651 5246 jane.maher@nortonrosefulbright.com

NORTON ROSE FULBRIGHT

Law around the world nortonrosefulbright.com

CONFIDENTIALITY NOTICE: This email, including any attachments, is confidential and may be privileged. If you are not the intended recipient please notify the sender immediately, and please delete it; you should not copy it or use it for any purpose or disclose its contents to any other person. Norton Rose Fulbright entities reserve the right to monitor all email communications through their networks.

Norton Rose Fulbright Australia, Norton Rose Fulbright LLP, Norton Rose Fulbright Canada LLP, Norton Rose Fulbright

CERTIFICATE FOR ORDER SETTING TAX RATE AND LEVYING TAX FOR 2021

THE STATE OF TEXAS COUNTY OF HARRIS HARRIS COUNTY MUNICIPAL UTILITY DISTRICT NO. 132

We, the undersigned officers of the Board of Directors (the "Board") of Harris County Municipal Utility District No. 132 (the "District") hereby certify as follows:

1. The Board convened in regular session, open to the public, on October 21, 2021, via teleconference at 1-346-248-7799 Meeting ID: 991 4635 8502 and at Norton Rose Fulbright US LLP, 1301 McKinney, Suite 5100, Houston, Texas 77010, and the roll was called of the members of the Board, to-wit:

Tim Stine, President Don House, Vice President Gregg Mielke, Secretary Michael Whitaker, Assistant Secretary *Vacant*, Assistant Secretary

All members of the Board were present. Whereupon among other business, the following was transacted at such Meeting: A written

ORDER SETTING TAX RATE AND LEVYING TAX FOR 2021

was duly introduced for the consideration of the Board and read in full. It was then duly moved and seconded that such Order be adopted; and, after due discussion, such motion, carrying with it the adoption of such Resolution, prevailed and carried by the following votes:

AYES: _____ NOES: : _____

2. A true, full, and correct copy of the aforesaid Order adopted at the Meeting described in the above and foregoing paragraph is attached to and follows this Certificate; such Order has been duly recorded in the Board's minutes of such Meeting; the above and foregoing paragraph is a true, full, and correct excerpt from the Board's minutes of such Meeting pertaining to the adoption of such Resolution; the persons named in the above and foregoing paragraph are the duly chosen, qualified, and acting officers and members of the Board as indicated therein; each of the officers and members of the Board was duly and sufficiently notified officially and personally, in advance, of the time, place, and purpose of such Meeting and each of such officers and members consented, in advance, to the holding of such Meeting for such purpose; and such Meeting was open to the public, and public notice of the time, place, and purpose of such Meeting was given, all as required by Chapter 551, Texas Government Code, as amended, and Section 49.063, Texas Water Code, as amended.

SIGNED AND SEALED this 21st day of October, 2021.

HARRIS COUNTY MUNICIPAL UTILITY DISTRICT NO. 132

ATTEST:

President, Board of Directors

Secretary, Board of Directors

(DISTRICT SEAL)

ORDER SETTING TAX RATE AND LEVYING TAX FOR 2021

WHEREAS, the Appraisal Review Board of the Harris County Appraisal District (the "HCAD") has approved the appraisal records of Harris County Municipal Utility District No. 132 (the "*District*") and the chief appraiser of the HCAD has prepared and certified to the District's tax assessor and collector the District's tax roll for 2021;

WHEREAS, the Board of Directors (the "Board") of the District is authorized to levy and collect a tax for operation and maintenance purposes; and

WHEREAS, all actions required to be taken prior to levying such tax have been taken;

IT IS, THEREFORE, ORDERED BY THE BOARD OF DIRECTORS OF HARRIS COUNTY MUNICIPAL UTIITY DISTRICT NO. 132 THAT:

I.

The Board hereby levies and causes to be assessed upon all taxable property within the District an ad valorem tax for the year 2021 at the rate of \$0.083 per \$100 assessed valuation for operation and maintenance purposes pursuant to the Texas Property Tax Code.

II.

Taxes shall be due and payable on receipt of the tax bill and shall be paid on or before January 31, 2022 or as otherwise provided by section 31.02 of the Texas Property Tax Code.

III.

The Tax Assessor and Collector for the District is hereby authorized and instructed to proceed to collect the aforesaid tax upon the basis of this Order.

IV.

Pursuant to Section 49.455 of the Texas Water Code, the District has filed an Amended Information Form indicating the most recent rate of District taxes on property located in the District. If such rate is changed by this Order, the District shall file within seven days an amendment to such Information Form indicating that the most recent rate of District taxes on property located in the District is \$0.083 per \$100 assessed valuation.

V.

The President or the Vice President and Secretary or Assistant Secretary are authorized on behalf of the Board to evidence adoption of this Order and to do any and all things appropriate or necessary to give effect to the intent hereof.

* * *

AMENDMENT TO AMENDED AND RESTATED DISTRICT INFORMATION FORM

STATE OF TEXAS COUNTY OF HARRIS HARRIS COUNTY MUNICIPAL UTILITY DISTRICT NO. 132

The District Information Form for Harris County Municipal Utility District No. 132 is hereby amended by amending Sections 3 and 9 as follows:

"3. The most recent rate of taxes on property located in the District is \$0.083 per \$100 of assessed valuation."

"9. The form of Notice to Purchasers required by Section 49.452 of the Texas Water Code as furnished by a seller to a purchaser of real property in the District, is to read as follows:

Notice to Purchaser

The real property, described below, which you are about to purchase is located in Harris County Municipal Utility District No. 132. The district has taxing authority separate from any other taxing authority, and may, subject to voter approval, issue an unlimited amount of bonds and levy an unlimited rate of tax in payment of such bonds. As of this date, the rate of taxes levied by the district on real property located in the district is \$0.083 on each \$100 of assessed valuation. The total amount of bonds, excluding refunding bonds and any bonds or any portion of bonds issued that are payable solely from revenues received or expected to be received under a contract with a governmental entity, approved by the voters and which have been or may, at this date, be issued is \$23,725,000 plus refunding authorization, and the aggregate initial principal amounts of all bonds issued for one or more of the specified facilities of the district and payable in whole or in part from property taxes is \$23,725,000.

The District is located in whole or in part in the extraterritorial jurisdiction of the City of Houston. By law, a district located in the extraterritorial jurisdiction of a municipality may be annexed without the consent of the district or the voters of the district. When a district is annexed, the district is dissolved.

The purpose of this district is to provide water, sewer, drainage, or flood control facilities and services within the district through the issuance of bonds payable in whole or in part from property taxes. The cost of these utility facilities is not included in the purchase price of your property, and these utility facilities are owned or to be owned by the district. The legal description of the property which you are acquiring is as follows:

Date

Signature of Seller

PURCHASER IS ADVISED THAT THE INFORMATION SHOWN ON THIS FORM IS SUBJECT TO CHANGE BY THE DISTRICT AT ANY TIME. THE DISTRICT ROUTINELY ESTABLISHES TAX RATES DURING THE MONTHS OF SEPTEMBER THROUGH DECEMBER OF EACH YEAR, EFFECTIVE FOR THE YEAR IN WHICH THE TAX RATES ARE APPROVED BY THE DISTRICT. PURCHASER IS ADVISED TO CONTACT THE DISTRICT TO DETERMINE THE STATUS OF ANY CURRENT OR PROPOSED CHANGES TO THE INFORMATION SHOWN ON THIS FORM.

The undersigned purchaser hereby acknowledges receipt of the foregoing notice at or prior to execution of a binding contract for the purchase of the real property described in such notice or at closing of purchase of the real property.

Date

Signature of Purchaser

(Note: Correct district name, tax rate, bond amount, standby fee amount, and legal description are to be placed in the appropriate space. Except for notices included as an addendum or paragraph of a purchase contract, the notice shall be executed by the seller and purchaser, as indicated. If the district does not propose to provide one or more of the specified facilities and services, the appropriate purpose may be eliminated. If the District has not yet levied taxes, a statement of the district's most recent projected rate of debt service tax, if any, is to be placed in the appropriate space. If the district does not have approval from the commission to adopt and impose a standby fee, the second paragraph of the notice may be deleted. For the purposes of the notice form required to be given to the prospective purchaser prior to execution of a binding contract of sale and purchase, a seller and any agent, representative, or person acting on his behalf may modify the notice by substitution of the words "January 1, 20_" for the words "this date" and place the correct calendar year in the appropriate space.)

This Amendment is dated this October 21, 2021.

HARRIS COUNTY MUNICIPAL UTILITY DISTRICT NO. 132

Tim Stine, President

Don House, Vice President

Gregg Mielke, Secretary

Michael Whitaker, Assistant Secretary

THE STATE OF TEXAS §

COUNTY OF _____ §

BEFORE ME, the undersigned authority on this day personally appeared TIM STINE, the person whose name is subscribed to the foregoing instrument, and acknowledged to me that they executed the same for the purposes therein expressed, and in the capacity therein stated.

GIVEN UNDER MY HAND AND SEAL OF OFFICE, this _____ day of , 2021.

(SEAL)

Notary Public in and for the State of Texas

<u>PLEASE RETURN TO:</u> Jane Maher Norton Rose Fulbright US LLP 1301 McKinney, Suite 5100 Houston, Texas 77010-3095 THE STATE OF TEXAS §

COUNTY OF _____ §

BEFORE ME, the undersigned authority on this day personally appeared DON HOUSE, the person whose name is subscribed to the foregoing instrument, and acknowledged to me that they executed the same for the purposes therein expressed, and in the capacity therein stated.

GIVEN UNDER MY HAND AND SEAL OF OFFICE, this _____ day of _____, 2021.

(SEAL)

Notary Public in and for the State of Texas

PLEASE RETURN TO: Jane Maher Norton Rose Fulbright US LLP 1301 McKinney, Suite 5100 Houston, Texas 77010-3095 THE STATE OF TEXAS §

COUNTY OF _____ §

BEFORE ME, the undersigned authority on this day personally appeared GREGG MIELKE, the person whose name is subscribed to the foregoing instrument, and acknowledged to me that they executed the same for the purposes therein expressed, and in the capacity therein stated.

GIVEN UNDER MY HAND AND SEAL OF OFFICE, this _____ day of _____, 2021.

(SEAL)

Notary Public in and for the State of Texas

<u>PLEASE RETURN TO:</u> Jane Maher Norton Rose Fulbright US LLP 1301 McKinney, Suite 5100 Houston, Texas 77010-3095 THE STATE OF TEXAS §
COUNTY OF §

BEFORE ME, the undersigned authority on this day personally appeared MICHAEL WHITAKER, the person whose name is subscribed to the foregoing instrument, and acknowledged to me that they executed the same for the purposes therein expressed, and in the capacity therein stated.

GIVEN UNDER MY HAND AND SEAL OF OFFICE, this _____ day of _____, 2021.

(SEAL)

Notary Public in and for the State of Texas

PLEASE RETURN TO: Jane Maher Norton Rose Fulbright US LLP 1301 McKinney, Suite 5100 Houston, Texas 77010-3095

HARRIS COUNTY M.U.D. #132 TAX ASSESSOR/COLLECTOR'S REPORT

9/30/2021

Taxes Receivable: 8/31/2021	\$	54	1,782.0	3		
Reserve for Uncollectabl	Les (33	3,277.3	0)		
Adjustments	(367.9	<u>0</u>) \$	21,136.8	<u>33</u>
Original 2021 Tax Levy	\$. 0	n		
	Ŷ					
Adjustments			.0	<u>0</u>	. (00
Total Taxes Receivable				\$	21,136.8	33
Prior Years Taxes Collec	cted \$	-	L,731.3	8		
2021 Taxes Collected (.0%)		.0	0	1,731.3	<u>38</u>
Taxes Receivable at:9/30/2021				\$	19,405.4	<u>45</u>
2021 Receivables:						
Debt Service						
Maintenance						
bob	leared int	terests				
11111 Katy Freeway, Suite Houston, Texas 77079-2197	725				932-9011 932-1150	

		Month of 9/2021	Fiscal to Date 6/01/2021 - 9/30/2021
Beginning Cash Balance	\$	48,289.04	66,315.73
Receipts:			
Current & Prior Years Taxes Penalty & Interest Additional Collection Penalty Stale Dated Checks Overpayments Refund - due to adjustments Rendition Penalty	_	1,138.69- 330.46 412.19 28.20 2,870.07	272.00- 759.99 722.01 825.00 164.70 4,864.50 9.97
TOTAL RECEIPTS	\$	2,502.23	7,074.17
Disbursements:			
Atty's Fees, Delq. collection CAD Quarterly Assessment Refund - due to adjustments Transfer to General Fund Tax Assessor/Collector Fee Bank Charge Rendition Penalty CAD Portion Postage Records Maintenance Copies Envelopes - May Del Stmts Delinguent Report Assistance Positive Pay	_	1,037.00 5,000.00 2,245.45 46.80 19.20 25.00	$\begin{array}{c} 243.21\\ 2,071.00\\ 3,159.98\\ 15,000.00\\ 8,981.80\\ 203.44\\ 7.24\\ 844.47\\ 30.00\\ 124.34\\ 51.60\\ 155.00\\ 100.00\\ \end{array}$
TOTAL DISBURSEMENTS	(\$	8,373.45)	(30,972.08)
CASH BALANCE AT: 9/30/2021	\$_	42,417.82	42,417.82

Disbursements for month of October, 2021

Check@	Payee	Description	Amount
1691	PBFCM	Atty's Fees, Delq. collection	\$ 270.81
1692	Houston Chronicle	Publications, Legal Notice	850.90
1693	MNM Partners LP	Refund - due to adjustments	461.20
1694	SH 760 770 LLC	Refund - due to adjustments	665.39
1695	Atascocita 1692 LLC	Refund - due to adjustments	930.43
1696	State Of Texas	Refund - due to adjustments	333.56
1697	Webber Enterprises Inc	Refund - due to adjustments	105.65
1698	Melgar Carlos & Marjorie	Refund - due to adjustments	73.57
1699	Stewart David E	Refund - due to adjustments	203.38
1700	At 1960 Property LLC	Refund - due to adjustments	18.23
1701	Prosperie Deborah J	Refund - due to adjustments	22.34
1702	Stallion Texas Real Estate	Refund - due to adjustments	56.32
1703	Bob Leared	Tax Assessor/Collector Fee	 2,671.38
TOTAL DIS	BURSEMENTS		\$ 6,663.16
Remaining	Cash Balance		\$ 35,754.66

Wells Fargo Bank, N.A.

- 3 -

HISTORICAL COLLECTIONS DATA

Year	Collections Month Of 9/2021	Adjustments To Collections 9/2021	Total Tax Collections at 9/30/2021	Total Taxes Receivable at 9/30/2021	Collection Percentage
2021					
2020	1,731.38	2,259.00-	568,792.42	4,047.91	99.293
2019		592.84-	559,421.80	2,873.58	99.489
018		18.23-	531,274.52	1,211.55	99.772
017			566,389.66	850.63	99.850
016			567,732.77	635.05	99.888
015			577,188.43	491.64	99.915
014			596,268.19	337.11	99.943
013			592,701.33	328.81	99.945
012			698,937.26	281.88	99.960
011			987,519.33	566.48	99.943
010			1,454,093.59	862.60	99.941
009			1,522,906.66	812.42	99.947
008			1,474,164.14	794.53	99.946
007			1,439,191.03	619.95	99.957
006			1,280,418.91	618.59	99.952
005			1,774,756.21	688.28	99.961
04			2,007,456.15	164.64	99.992
003			1,898,821.26	786.24	99.959
002 001			1,765,848.46	170.52	99.990
			1,702,889.94	176.40	99.990
000 999			1,606,559.30	191.10	99.988 99.987
999 998			1,508,261.67 1,418,394.68	199.19 202.86	99.987
990 997			1,439,047.38	202.00 211.83	99.985
997 996			1,404,559.60	211.03 219.32	99.985 99.984
995			1,351,231.35	223.73	99.983
994			1,272,691.77	214.91	99.983
993			1,190,627.58	212.39	99.982
992			1,118,809.31	212.39	99.981
991			1,064,724.10	199.63	99.981
90			1,010,235.99	199.05	100.000
89			1,038,281.57		100.000
88			1,084,280.96		100.000
87			1,084,794.90		100.000
986			1,157,367.54		100.000
85			1,158,289.16		100.000
984			970,629.19		100.000
	(Percentage d	of collections same	period last year)

HISTORICAL TAX DATA

Year	Taxable Value	SR/CR	Tax Rate	Adjustments	Reserve for Uncollectibles	Adjusted Levy
Year 2021 2020 2019 2018 2017 2016 2015 2014 2013 2012 2011 2010 2009 2008 2007 2006 2005 2004 2003 2002 2001 2000 1999 1998 1997 1996 1995 1994 1993 1992 1991 1990 1988 1987 1986	Value 578,048,345 650,967,136 624,772,817 591,654,616 601,656,888 591,750,572 564,467,611 523,571,842 474,682,503 451,286,318 449,659,888 434,510,941 454,980,097 440,463,925 411,626,399 366,374,335 386,345,294 358,713,310 339,570,610 304,739,010 284,211,440 247,644,090 223,008,520 206,110,430 199,883,920 188,360,160 177,642,980 174,220,060 165,026,400 155,553,340 157,621,010 155,659,125 159,958,894 155,029,730 155,113,920 165,338,220	SR/CR 00 / 00 13 / 13 24 / 24 35 / 35 36 / 36 49 / 49 45 / 45 51 / 51 63 / 63 56 / 56 78 / 78 01 / 51 02 / 67 01 / 10 01 / 82 01 / 73 01 / 39 04 / 35 16 / 39 15 / 40 11 / 34 32 / 32 00 / 00 00 /	Rate .088000 .090000 .090000 .094300 .096100 .102400 .125000 .220000 .350000 .350000 .350000 .350000 .560000 .560000 .560000 .677500 .690000 .720520 .746000 .720520 .746000 .720500 .690000 .720500 .690000 .720500 .720000 .720000 .650000 .720000 .650000 .720000 .650000 .720000 .720000 .720000 .650000 .720000 .720000 .650000 .720000 .720000 .720000 .650000 .700000 .700000 .700000	Adjustments 80,517.32 71,506.13 36,116.41 21,464.44 23,871.57 50,466.59 68,403.31 44,328.86 40,300.52 131,465.45 114,475.12 132,656.05 165,583.65 137,381.75 186,042.05 149,733.52 196,911.56 257,924.17 238,424.45 137,423.36 137,047.67 157,458.98 111,247.62 68,339.32 99,171.01 66,551.99 18,255.63 1,074.65 197.21 199.63 498.61- 620.55- 953.33-	Uncollectibles 10.62 3.24 122.08 304.60 334.65 266.62 324.17 274.77 1,166.21 655.83 464.49 595.67 882.02 1,273.32 1,744.16 1,173.77 1,987.94 1,467.17 2,202.30 2,936.99 2,457.95 3,564.55 944.39 387.62 408.58 634.49 1,261.79 962.10 1,608.93 1,547.84 952.63 306.60 49.21	Levy 572,840.33 562,295.38 532,486.07 567,240.29 568,367.82 577,680.07 596,605.30 593,030.14 699,219.14 988,085.81 1,454,956.19 1,523,719.08 1,474,958.67 1,439,810.98 1,281,037.50 1,775,444.49 2,007,620.79 1,899,607.50 1,766,018.98 1,281,037.50 1,775,444.49 2,007,620.79 1,899,607.50 1,766,018.98 1,703,066.34 1,606,750.40 1,508,460.86 1,418,597.54 1,439,259.21 1,404,778.92 1,351,455.08 1,272,906.68 1,190,839.97 1,119,020.99 1,064,923.73 1,010,235.99 1,038,281.57 1,084,280.96 1,084,794.90 1,157,367.54

TAX RATE COMPONENTS

Year	Debt Service Rate	Debt Service Levy	Maintenance Rate	Maintenance Levy
2021				
2020			.088000	572,840.33
2019			.090000	562,295.38
2018			.090000	532,486.07
2017	.009100	54,738.97	.085200	512,501.32
2016	.009600	56,777.61	.086500	511,590.21
2015	.015900	89,698.35	.086500	487,981.72
2014	.027500	143,917.96	.086500	452,687.34
2013	.030000	142,327.23	.095000	450,702.91
2012 2011	.060000 .125000	270,665.49 561,412.37	.095000 .095000	428,553.65
2011 2010	.240000	1,042,356.66	.095000	426,673.44 412,599.53
2010	.240000	1,042,350.00	.095000	412,599.55
2009	.240000	1,056,686.79	.095000	418,271.88
2008	.250000	1,028,436.39	.100000	411,374.59
2006	.250000	915,026.77	.100000	366,010.73
2005	.360000	1,389,478.30	.100000	385,966.19
2004	.400000	1,434,014.82	.160000	573,605.97
2003	.400000	1,356,862.47	.160000	542,745.03
2002	.400000	1,217,944.17	.180000	548,074.81
2001	.510000	1,447,606.39	.090000	255,459.95
2000	.610000	1,507,873.39	.040000	98,877.01
1999	.637500	1,419,400.43	.040000	89,060.43
1998	.650000	1,336,360.02	.040000	82,237.52
1997	.680000	1,358,319.30	.040520	80,939.91
1996	.710000	1,336,987.94	.036000	67,790.98
1995	.727000	1,291,074.63	.034000	60,380.45
1994	.697000	1,213,701.75	.034000	59,204.93
1993	.690000	1,137,430.20	.032400	53,409.77
1992	.690000	1,072,395.08	.030000	46,625.91
1991	.649000	1,017,872.63	.030000	47,051.10
1990	.620000	963,609.76	.030000	46,626.23
1989	.620000	990,360.93	.030000	47,920.64
1988 1987	.670000 .670000	1,037,811.82	.030000	46,469.14 46,491.16
1987 1986	.670000	1,038,303.74 1,107,766.12	.030000 .030000	40,491.10
1985	.670000	1,108,648.25	.030000	49,601.42
1984	.670000	929,030.84	.030000	41,598.35
	.070000	JZJ,030.04	.050000	TT, 570.55

Notes:

- \$2870.07 REPORTED AS TAXES COLLECTED ON PREVIOUS REPORTS. TRANSFERRED TO REFUND OF ADJUSTMENTS DUE TO CAD C/R #35, 24, 12, 13. MULTIPLE ACCOUNTS. 2018 18.23 2019 592.84 2020 2259.00
- \$ 28.20 STALE DATED CHECK #1622 ISSUED 2/21. 0302-004-0140

Tax Exemptions:	2021	2020	2019
Homestead	.000	.200	.200
Over 65	0	40,000	40,000
Disabled	0	100,000	100,000

Last Bond Premium Paid:

Payee	Date of Check	Amount
McDonald & Wessendorff	12/17/2020	400.00
01/24/2021 - 01/24/2022		

Adjustment Summary: 2021

TOTAL

HARRIS COUNTY M.U.D. #132 Homestead Payment Plans

Account no.	Tax <u>Year</u>	Last Payment <u>Amount</u>	Last Payment <u>Date</u>	Balance <u>Due</u>
*Total Count	= 0			
(I) - BLI Contr	act (A) -	- Delinquent	Attorney	Contract

Standard Payment Plans

		Last	Last	
	Tax	Payment	Payment	Balance
Account no.	Year	Amount	Date	Due

*Total Count 0

PERDUE, BRANDON, FIELDER, COLLINS & MOTT, L.L.P. HARRIS COUNTY M.U.D. # 132 DELINQUENT TAX REPORT

October 21, 2021

I. Lawsuits have been filed on the following accounts.

Ac	count #	Name	Year	Base Tax
1.	114-375-012-0095	Stephanie D. Rodgers — 8323 Rebawood Dr. Suit filed; service is completed. A hearing date will be set shortly.	2019-2020	457.77
2.	2208744	Troy D. Hitt/Crossfit Haste — personal property at 8090 FM 1960 E Suit filed. Judgment was signed on 6/5/2020 and the judgment is final. An abstract of judgment has been filed. A judgment letter was sent to the owner advising that the account needs to be paid but the letter was returned by the post office. The 2020 taxes (base tax of \$83.28) are also delinquent but are not included in the suit because they were not delinquent at the time of judgment.	2015-2019	438.63
3.	2069237	JP Chase Bank NA — personal property at 1924 W Lake Houston Pky Suit filed; we will set a hearing for default judgment.	2020	261.94
4.	123-019-001-0001	Latonya & Charles E. Wyatt — 20815 Kings Crown Ct Suit filed; service is completed. A hearing date will be set shortly.	2019-2020	233.95
5.	2131196	G E S Greystone Energy Service — vehicle account at 8339 Bunker Bend Dr. Suit filed; service is completed. A hearing date will be set shortly.	2018-2020	138.12
6.	2208959	Atascocita Family Dentistry — personal property at 7058 FM 1960 E Suit filed. Service is completed and a hearing date will be set shortly. They also owe another client we represent.	2018-2020	89.06
7.	2219313	Touchstone Wireless Inc. — 6440 FM 1960 Suit filed; judgment was signed on 8/11/2020. The judgment is final. They also owe another client we represent.	2015	76.13

II. The following property owners have an over-65 or disability deferral.

Account #		Name	Year	Base Tax
1.	106-550-000-0006	Patricia K. Spadachene — 7727 Hurst Forest Dr.	2005-2020	3,152.87
2.	106-552-000-0005	Nancy L. Rutherford — 19619 Sweetgum Forest Dr.	2003 &	2,221.02
			2006-2011	
			&	
			2013-2014	
			&	
			2016	
			&	
			2020	
3.	114-375-009-0027	Richard Ambrose — 8302 Bunker Bend Dr.	2008-2020	1,827.10
4.	114-377-004-0042	John D. & Zane E. Holloway — 8503 Pines Place Dr.	2015-2020	395.68
5.	106-482-000-0048	Colin & Joyce Henderson — 8303 Amber Cove Dr.	2020	158.63

Exhibit E

III. Other accounts with base tax greater than \$250.

Account #	Name	Year	Base Tax
1. 114-302-003-0014	Golf Villas Association-Common Area Golf Villas of	1991-2020	3,744.21
	Atascocita on Deaton Dr.		
	We are reviewing title work in preparation for suit.		
2. 114-377-005-0032	Ladamian Rashad Collins — 8630 Summit Pines Dr.	2019-2020	373.35
	There has been no response to our latest demand letter or		
	phone call. The property has no mortgage.		
3. 114-377-005-0023	Gary L. & Phillip J. McManus — 8730 Summit Pines Dr.	2019-2020	296.11
	There has been no response to our latest demand letter or		
	phone call. They own the property with no mortgage.		
4. 106-482-000-0016	Dennis & Irene Trombly — 20323 Allegro Shores Ln	2020	268.72
	There has been no response to our latest demand letter; we		
	are trying to reach the owner. They own the property with		
	no mortgage.		

This report covers accounts with base tax greater than \$250 and all accounts in suit, bankruptcy or deferral.

Report frequency: Quarterly Date of last report: April 15, 2021



Myrtle Cruz, Inc.

3401 Louisiana St, STE 400 .Houston, Tx 77002-9552 . (713)759-1368 . fax 759-1264 . email first_last@mcruz.com

HARRIS CO. MUD # 132

Cash Report for Meeting of October 21st, 2021							
GENERAL OPERATING FUND (1620P) : BBVA BANK XXX3314 (:							
Previous cash balance, September 16th, 2021	198,641.98						
<pre>plus: 1150: water & sewer revenue. plus: 2161: customer meter deposits. plus: 4202: inspection fees. plus: 4300: reg wtr auth revenue. plus: 4300: penalties & interest-svc accts. plus: 09/09 City of Houston SPA June. plus: 09/23 AWBD MW refund ck 906275. plus: 09/24 maint tax ck 1689. plus: 09/24 frontier water tap. plus: 09/28 frontier water tap. plus: 09/28 frontier water tap. plus: AJOB excess op/reserve overage ck 6407. plus: 10/20 frm OR Central to cover cks. plus: 10/21 Stop pymt ck 10655 reissue this report.</pre>	$\begin{array}{r} 2,031.55\\ 2,760.47\\ 121,955.00\\ 6,420.09\\ 192,436.73\\ 425.00\\ 5,000.00\\ 1,765.00\\ 100.868.05\end{array}$						
Total Deposits :	1,000,022.12						
less: 09/10 dep ret less: 09/15 dep ret less: 09/25 IRS payroll tax less: 09/28 dep ret less: 09/28 dep ret	512.50 711.44 126.30 389.55						
less checks completed at or after last meeting : 11210 WHCRWA; 8/1-8/31 billing 11211 Centerpoint Energy; 5 loc 8/23-9/23/21 6352 8411 FM1960 23.68 6352 21305 Atascocita 26.58 6352 7603 Kings River 31.94 6352 19441 W Lake Hstn 21.87 6352 8502 Rebawood 50.08	145,434.75 154.15						
6352 8502 Rebawood 50.08 11212 Hudson Energy; 5 acts 8/20-9/21 6352 8502 Rebawood 5,253.42 6352 8411FM 1960 2,106.50 6352 21305 Atascocita 42.62 6352 19441 W Lake Hstn 3,871.82 6352 7603 Kings River 127.86	11,402.22						
11213 Android Construction Services LLC; PayEst 3 WtrlnRplPh2	355,123.36						
Beginning cash balance, October 21st, 2021	684,501.39						
less checks to be presented at this meeting : 11214 Tim Stine; 09/16,9/21, director fees 6310 regular meeting 150.00 6310 AJOB mtg 9/21 150.00 6514 payroll taxes 22.95-	277.05						
11215 Don House; 09/16 director fees 6310 regular meeting 150.00 6514 payroll taxes 11.47-	138.53						
11216 Michael Whitaker; 09/16,Aug act work director fees 6310 regular meeting 150.00 6514 payroll taxes 22.95- 6310 Aug act work 150.00	277.05						
11217 Gregg Mielke; 09/16 director fees 6310 director fees 150.00 6514 payroll taxes 11.47-	138.53						
11218 Norton Rose Fulbright US LLP; 9495309298 thr 9/30 11219 Myrtle Cruz, Inc.; Sep 2021 bookkeeping/exp 6333 bookkeeping fees 1,935.00	7,423.40 2,262.36						

HARRIS CO. MUD # 132

Cash Report for Meeting of October 21st, 2021 Page : 2	
6340 office expenses 327.36	
11220 Inframark LLC; 68819 Oper. Sep 2021 7,195.00 6332 commerl eq 2878 7,195.00 6340 office expenses 5,613.25 6332 WT plants 1,500.00 6340 diff inv 64607 105.00	17,093.25
11221 Inframark LLC; 1134545/1134546 TX DOT & billing operations 6235 r&m-lift station1 20,420.38 6235 r&m-lift stations 5,068.63 6235 r&m - sewer 13,933.12 6135 r&m - water 105,956.75 6135 r&m - water plant 16,599.35 6275 inspections 2,322.65 6342 chemicals WP 7,066.02 6235 storm sewer maint 600.00 4600 tap connection fees 800.00 6235 TX DOT 91,537.10	264,304.00
6201 schedule B cost 21,374.63	55,545.02
11223 BGE Inc; 9210635/39/41/42/45/47 6322 9210647 gen eng f 5,928.00 6322 9210642wtr1nrp13 6,250.00 6322 9210635FM 1960 wss A 12,000.00 6322 9210639wtr1nrp12 9,600.00 6322 9210645 drngKgsRv 3,324.60 11224 starkards to 2000 (0746 (0747)	37,688.53
II224 Stuckey's LLC; 2696/2/46/2/47 6335 repair & maint-gener 2,499.00 6335 channel trim/qtrinsp 7,000.00 6335 repair & maint-gener 1,999.00	11,498.00
11226 T.Gray Utility&Rehab CoLLC; inv HCMUD132.03 strmswrotf1ptrpr 11227 Android Construction Services LLC; PayEst 5 wtrln rpl ph2 11228 Tracy Wilson; 8307 Acapulco Cove dep ref 2161 customer meter depos 65.00 1150 less final bill 56.00-	10,810.00 101,019.78 9.00
11229 Stephen Cernik; 20206 Atascocita Lake pym ref 11230 Melanie/Martin Rust; 7703 Pinehurst Shadow dep ref 2161 customer meter depos 65.00 1150 less final bill 59.45-	
11231 Cory/Gennevia Marsh; 19526 Autumn Creek dep ref 2161 customer meter depos 65.00	
1150less final bill56.00-11232Chris Ditrich;19511Pine Echo dep ref2161customer meter depos130.001150less final bill90.50-	39.50
11233 Jennifer Hampton; 18903 Atasca Oaks dep ref 2161 customer meter depos 75.00 1150 less final bill 26.00-	49.00
11234 Glenn Crabtree; 19623 Pinehurst dep ref 11235 Offerpad LLC; 20031 AtascaVillas dr dep ref 2161 customer meter depos 65.00 1150 less final bill 56.00-	65.00 9.00
11236 Jesscia Horn; 7911 Deaton dep ref 2161 customer meter depos 75.00 1150 less final bill 59.45-	15.55
11237 Valencia Jiles; 8006 Hurst Forest dep ref 2161 customer meter depos 65.00 1150 less final bill 169.60	234.60
11238 Roy Evans; 8407 Rebawood dep ref	9.00
11239 Wendy Meyer; 20503 Forest Stream dep ref65.00 2161 customer meter depos 65.00 1150 less final bill 56.00-	9.00
11240 Joelle/Kendall Taft; 8235 Shoregrove dep ref 2161 customer meter depos 75.00	128.74

HARRIS CO. MUD # 132

Cash Report for Meeting of October 21st, 2021 Page : 3	
1150less final bill53.7411241Offerpad LLC; 20031Atasca Villas pymt ref11242Matt Ashby; 8014Pine Cup dep ref2161customer meter depos65.001150less final bill56.00-	36.35 9.00
11243 Stephen Cernik; 20206 Atascocita Lake pymt ref 11244 Shana Pope; 19519 Suncove dep ref 2161 customer meter depos 75.00 1150 less final bill 59.45-	52.00 15.55
11245 Diane Emmons; 20259 Atascocita Shores dep ref 2161 customer meter depos 65.00 1150 less final bill 55.10-	9.90
11246 Ashley Cain; 19615 Fairway Island dep ref 2161 customer meter depos 65.00 1150 less final bill 56.00-	9.00
11247 Vista 7702 FM1960 LTD; repl ck 10655 Easement 1960 11249 West Harris County Regional Water Authority; billing 11250 CenterPoint Energy; act @ 5 locations 11251 Hudson Energy; 5 acts	8,580.00
previous cash balance 198,641.98 09/02-09/30 15 receipts 1,000,022.12 37 current checks < 505,326.24 > other disbursements < 514,162.71 > ending cash balance	179,175.15
TIME DEPOSIT INVESTMENTS: Independent Bank; 1/6/2021 due 1/6/2022 @ .35% Austin Capital Bank; 1/6/2021 due 1/6/2022 @ .30% Allegiance Bank; 1/08/21 due 1/08/22 @.25% wallis State Bank; 3/8/21 due 3/8/22 @ .25% Texan Bank; 7/8/21 due 7/8/22 @ .45% Veritex Bank; 8/20/2021 due 8/20/2022 @0.30% spirit of Texas; 8/22/21 due 8/22/2022 @.25% previous balance 244,343.38 interest earned 243.78	240,000.00 240,000.00 246,066.99 240,000.00 241,564.66 244,673.62 244,587.16
DEMAND DEPOSIT INVESTMENTS: BBVA Bank; MMS xxxxx0486 previous balance 40,495.11 Logic (Texstar); xxxxx2001 previous balance 5,965,763.74 08/31 interest 200.21 10/20trf newchck 500,000.00-	40,495.11 5,465,963.95
10/20trf newchck 500,000.00- previous investments 7,702,907.50 interest 443.99 transfers 500,000.00- ending investments	7,203,351.49
GENERAL OPERATING FUNDS AVAILABLE October 21st, 2021	\$7,382,526.64

HARRIS CO. MUD # 132

1.5

Cash Report for Meeting of October 21st, 2021 Page : 4	
GENERAL OPERATING FUND (162OR) : CENTRAL BANK 6009166	
Previous cash balance, October 1st, 2021	0.00
plus: 10/20 trf frm Logic to fund Central	500,000.00
Total Deposits :	500,000.00
less: 10/20 trf to PNC cover cks	418,000.00
less checks completed at or after last meeting : 1001 VOID СК 1001 (1st ck)	0.00
Beginning cash balance, October 21st, 2021	82,000.00
previous cash balance 0.00 1 receipts 500,000.00 other disbursements < 418,000.00 > ending cash balance	82,000.00
GENERAL OPERATING FUNDS AVAILABLE October 21st, 2021	\$82.,000.00

HARRIS COUNTY M.U.D. # 132

Operating Budget for Fiscal Year Ending 5/31/2022 Comparison as of 10/21/2021 Recap of Revenues and Expenditures

Comparison as of 10/21/2021 Recap of Revenues and Expenditures				October 21,	2021 report		
		eptember 2021					
		•				4 months	
Γ	Cur	rent Period		Annual	Fiscal	Year-to-Date	
REVENUES	Actual	Budget	Variance	Budget	Actual	Budget	Variance
Operating Revenue	464.633.52	425,500	39,134	4,836,300	1,580,061.39	1,549,000	31,061
Water Revenue	79,758.33	70,000	9,758	700,000	209,824.21	270,000	(60,176)
Sewer Revenue	59,063.37	55,000	4,063	660,000	214,976.55	220,000	(5,023)
Surface Water Conversion	121,955.00	123,000	(1,045)	1,051,300	363,027.82	419,000	(55,972)
Shared LS(#1)	0.00	6,500	(6,500)	78,000	34,297.32	26,000	8,297
Penalty & Interest	6,420.09	6,000	420	72,000	23,383.11	24,000	(617)
Maintenance Taxes	5,000.00	0	5,000	510,000	15,000.00	0	15,000
Strategic Partnership Rev	192,436.73	165,000	27,437	1,765,000	719,307.48	590,000	129,307
Miscellaneous	0.00	0	0	0	244.90	0	245
Non-Operating Revenue	4,969.46	4,500	469	54,000	14,928.62	18,000	(3,071)
Taps & Inspections	4,525.47	2,500	2,025	30,000	11,561.37	10,000	1,561
Interest Income	443.99	2,000	(1,556)	24,000	3,367.25	8,000	(4,633)
Miscellaneous	0.00	0	0	0	0.00	0	0
TOTAL REVENUES	469,602.98	430,000	39,603	4,890,300	1,594,990.01	1,567,000	27,990
г		rrent Period		Appuel	Fiend	Year-to-Date]
EVENDETIDEO) (_ mi _ m _ m	Annual			
EXPENDITURES	Actual	Budget	Variance	Budget	Actual	Budget	Variance
Operating _	331,127.80	231,883	(99,245)	3,233,739	1,063,025.07	1,099,027	36,002
District Management	1,117.60	800	(318)	55,183	9,708.75	4,895	(4,814)
District Consultants	33,134.72	26,935	(6,200)	330,720	126,237.52	120,240	(5,998)
District Operations	296,875.48	204,148	(92,727)	2,847,836	927,078.80	973,892	46,813
Non-Operating _	576,384.57	255,000	(321,385)	2,910,500	1,171,746.48	1,198,500	26,754
TOTAL EXPENDITURES	907,512.37	486,883	(420,629)	6,144,239	2,234,771.55	2,297,527	62,755
SURPLUS OR (DEFICIT)	(437,909.39)	(56,883)	(381,026)	(1,253,939)	(639,781.54)	(730,527)	90,745
Net Operating Income	133,505.72	193,617	(60,111)	1,602,561	517,036.32	449,973	67,063
Net Non-Operating Income	(571,415.11)	(250,500)		(2,856,500)	(1,156,817.86)	(1,180,500)	23,682
		0	indicates an unfa	worable variance			

Beginning Balance	7,901,549.48		8,099,504.63
Net Surplus or (Deficit)	(437,909.39)		(639,781.54)
Deposits Received	2,031.55		6,953.55
Deposits Refunded	(1,145.00)		(2,150.00)
Ending Balance	7,464,526.64		7,464,526.64
		0.00	
Cash Report Balance	7,464,526.64		
Customer Deposits	204,700.54		82,000.00 OR
Operating Reserve	2,000,000.00		_7,382,526.64_ <i>OP</i>
Capital Projects Reserve	4,000,000.00		7,464,526.64
Debt Service Reserve	0.00		
Net Funds Available	1,259,826.10		

HARRIS COUNTY M.U.D. # 132 Operating Budget for Fiscal Year Ending 5/31/2022 Comparison as of 10/21/2021 Breakout of Expenditures

						4 months	
	Cu	rrent Period		Annual		Fiscal	ear-to-Date
	Actual	Budget	Variance	Budget	Actual	Budget	Variance
EXPENDITURES							
DISTRICT MANAGEMENT	1,117.60	800.00	(318)	55,183	9,708.75	4,895	(4,814)
Director Fees	900.00	900.00	0	13,350	5,550.00	4,800	(750)
Payroll Tax	642.60	-100.00	(743)	503	814.71	95 0	(720)
Election Expense Travel Expenses/Registration	0.00 -425.00	0.00 0.00	0 425	3,000 650	0.00 3,344.04	0	0 (3,344)
Membership Dues	-425.00	0.00	423	680	0.00	Ö	(3,344)
Insurance & Bonds	0.00	0.00	0	37,000	0.00	Ő	0
DISTRICT CONSULTANTS	33,134.72	26,935.00	(6,200)	330,720	126,237.52	120,240	(5,998)
Legal Fees	7,423.40	4,500.00	(2,923)	60,000	23,633.89	18,000	(5,634)
Auditing Fees	3,500.00	0.00	(3,500)	17,500	17,500.00	12,500	(5,000)
Engineering - General	8,796.32	9,000.00	204	92,000	30,546.13	36,000	5,454
Financial Advisor Fees	0.00 1,935.00	0.00 1,935.00	0	0 23,220	0.00 7,772.50	0 7,740	0
Accounting Fees Operator	1,935.00	1,935.00 11,500.00	0 20	23,220 138,000	46,785.00	46,000.00	(33) (785)
Operator Fees - General	11,480.00	11,500.00	20	138,000	46,785.00	46,000	(785)
Operator Fees - Special	0.00	0.00	20	100,000	0.00	40,000	(785)
DISTRICT OPERATIONS	296,875.48	204,148.00	(92,727)	2,847,836	927.078.80	973,892	46,813
Repairs and Maintenance	161,978.23	70,000.00	(91,978)	840,000	341,333.84	280,000	(61,334)
R&M - Water Plant	16,599.35	15,000.00	(1,599)	180,000	35,427.73	60,000	24,572
R&M - Water Distribution	105,956.75	25,000.00	(80,957)	300,000	211,244.60	100,000	(111,245)
R&M - Wastewater Collection	39,422.13	25,000.00	(14,422)	300,000	94,661.51	100,000	5,338
R&M - Storm Water Collection	0.00	5,000.00	5,000	60,000	0.00	20,000	20,000
R&M - General	0.00	0.00	0	0	0.00	0	0
Atascocita Central Plant	-61,319.03	-28,802.00	32,517	396,886	53,506.87	87,292	33,785
Purchased Sewer Service "B"	21,374.63	21,360.00	(15)	256,330	85,498.52	85,440	(59)
Purchased Sewer Service "C"	18,174.39	17,338.00	(836)	208,056	68,876.40	69,352	476
Major Repairs / Adjustments R&M - Shared Lift Stations **	-100,868.05 0.00	-67,500.00 2,500.00	33,368	-67,500 30,000	-100,868.05 40,599.18	(67,500) 10,000	33,368
Bulk Water Purchased	0.00	2,300.00	2,500 0	30,000	40,599.18	10,000	(30,599) 0
Laboratory Fees	0.00	500.00	500	6,000	1,819.36	2,000	181
Chemicals	7,066.02	3,000.00	(4,066)	36,000	17,606.35	12,000	(5,606)
Permits & Assessments	0.00	0.00	0	13,400	0.00	0	0
WHCRWA	145,434.75	136,500.00	(8,935)	1,274,500	366,583.20	498,500	131,917
Utilities	11,556.37	9,700.00	(1,856)	118,300	34,877.49	40,100	5,223
Office Expense, Postage	5,940.61	4,000.00	(1,941)	51,000	18,800.61	17,000	(1,801)
District Communications	0.00	250.00	250	3,750	0.00	1,000	1,000
Drainage Channel Maint(Stuckey's)	11,498.00	6,500.00	(4,998)	78,000	37,231.37	26,000	(11,231)
Miscellaneous	14,720.53	0.00	(14,721)	0	14,720.53	0	(14,721)
NON-OPERATING Cost of Taps and Inspections	576,384.57 3,722.65	255,000 1,500.00	(321,385) (2,223)	3,232,500 19,000	<u>1,171,746</u> 6,398.80	1,198,500 7,000	107,390 601
Major Projects	618,121.83	210,000.00	(408,122)	2,435,000	1,003,626.01	1,020,000	97,011
131-151 Interconnect	0.00	0.00	Ó	0	0.00	0	0
WP#2 HPT Addition	0.00	0.00	0	0	0.00	0	0
Waterline Replacement Ph. 1	0,00	0.00	0	0	0.00	0	0
Waterline Replacement Ph. 2	456,143.14	210,000.00	(246,143)	1,470,000	742,989.32	840,000	97,011
Waterline Replacement Ph. 3	0.00	0.00	0	550,000	0.00	0	0
Lift Station Nos. 2 & 3 Rehab	0.00	0.00	0	180,000	98,658.00	180,000	81,342
Water Plant Rehabilitation FM 1960 Utility Relocation	0.00	0.00	0	120,000 0	0.00	0	0
Smart Meters	161,978.69 0.00	0.00 0.00	(161,979) 0	115,000	161,978.69 0.00	0	(161,979) 0
Weir & Slope Rebuild	0.00	0.00	U	110,000	0.00	0	U
Engineering on Major Projects	-45,459.91	43,500.00	88,960	778,500	161,721.67	171,500	9,778
WP#2 HPT Addition	0.00	0.00	0	456,500	0.00	0	0
Waterline Replacement Ph. 2	9,600.00	10,000.00	400	0	37,900.00	40,000	2,100
Waterline Replacement Ph. 3	6,250.00	12,500.00	6,250	0	39,310.46	50,000	10,690
Waterline Replacement Ph. 4	0.00	0.00	0	60,000	0.00	0	0
Lift Station Nos. 2 & 3 Rehab	0.00	0.00	0	127,000	10,155.00	7,500	(2,655)
Water Plant Rehabilitation	0.00	5,000.00	5,000	120,000	6,719.06	10,000	3,281
FM 1960 Utility Relocation	-58,441.59	15,000.00	73,442	7,500	67,637.15	60,000	(7,637)
Legal-FM 1960 Utility Reloc RRA/ERA AWIA	0.00 -2,868.32	1,000.00 0.00	1,000 2,868	7,500 0	0.00 0.00	4,000 0	4,000 0
TOTAL EXPENDITURES	907,512.37	486,883.00	(420,629)	6,466,239	2,234,771.55	2,297,527	143,392

Operating Reserve Capital Projects Reserve Debt Service Reserve Net Funds Available	Cash Report Balance Customer Deposits On File	Ending Cash Report Balance	SURPLUS OR (DEFICIT) Deposits Received	Beginning Balance	TOTAL EXPENDITURES	TOTAL REVENUES	Miscellaneous	Interest Income	Taps & Inspections	Non-Operating Revenue	Miscellaneous	Strategic Partnership Rev	Maintenance Taxes	Penalty & Interest	Shared Lift Station (#1)	Surface Water Conversion	Sewer Revenue	Water Revenue	Operating Revenue		REVENUES	
Reserve serve able	ance its On File	eu oort Balance	DEFICIT)	8	OITURES	JES	0	ne	ctions	Revenue	U.	nership Rev	Taxes	prest	ation (#1)	r Conversion	ue	ue	enue			
2,000,000 4,000,000 0 1,764,727	7,969,427 204.701	7,969,427	(131,954) 2,352 ⁴⁷⁶	8,099,505	511,453	379,498	0	415	2,406	2,820	102	211,645	0	5,105	6,307	71,499	49,907	32,113	376,678	June	Actuals	
2,000,000 4,000,000 1,623,120	7,827,820 204.701	-330 7,827,820	(142,557) 1,480	7,969,427	533,946	391,390	0	1,870.39	2,385	4,256	143	149,631	10,000	5,106	21,905	87,618	55,099	57,632	387,134	July	Actuals	
0 7,901,549	7,901,549	7,901,549	72,639 1,090	7,827,820	281,860	354,499	0	638	2,245	2,883	0	165,594	0	6,752	6,086	81,956	50,908	40,321	G	August	Actuals	
0 7,464,527	7,464,527	7,464,527	(437,909) 2,032	7,901,549	907,512	469,603	0	444	4,525	4,969	0	192,437	5,000	6,420	0	121,955	59,063	79,758	464,634	September	Actuals	
0 7,464,527	7,464,527	7,464,527	0	7,464,527	0	0				0									0	October	Actuals	
0 7,464,527	7,464,527	7,464,527	o	7,464,527	0	0				0									0	November	Actuals	
0 7,464,527	7,464,527	7,464,527	0	7,464,527	0	0				0									0	December	Actuals	
0 7,464,527	7,464,527	7,464,527	o	7,464,527	0	0				0									0	January	Actuals	
0 7,464,527	7,464,527	7,464,527	o	7,464,527	0	0				0									0	February	Actuals	
0 7,464,527	7,464,527	7,464,527	o	7,464,527	0	0				0									0	March	Actuals	
0 7,464,527	7,464,527	7,464,527	o	7,464,527	0	0				0									0	April	Actuals	
0 7,464,527	7,464,527	7,464,527	0	7,464,527	0	0				0									0	May	Forecast	
4,000,000 8,000,000 0 -4,944,874	7,464,527 409,401	7,464,527	(639,782) 6,954 -2 150	8,099,505	2,234,772	1,594,990	c	3,367	11,561	14,929	245	719,307	15,000	23,383	34,297	363,028	214,977	209,824	1,580,061	Actuals	Total	

HARRIS COUNTY M.U.D. # 132 Total Actuals for year end 5/31/2022 Recap of Revenues and Expenditures

137-1371 Interconnect WP#2 HPT Addition Waterfine Replacement Ph. 1 Waterfine Replacement Ph. 2 Water Plant Rehabilitation FM 1960 Utility Relocation FM 1960 Utility Relocation Smart Meters Engineering on Major Projects Water Plant Replacement Ph. 2 Waterfine Replacement Ph. 2 Waterfine Replacement Ph. 3 Waterfine Replacement Ph. 4 Lift Station Nos. 2 & 3 Rehab Water Plant Rehabilitation FM 1960 Utility Relocation Legal-FM 1960 Utility Reloc RRAJERA AWIA TOTAL EXPENDITURES	NON-OPERATING Cost of Taps and Inspections Major Projects	EXPENDITURES DISTRICT MANAGEMENT Director Fees Payroll Tax Election Expenses/Registration Membership Dues Insurance & Bonds DISTRICT CONSULTANTS Legal Fees Financial Advisor Fees Accounting Fees Financial Advisor Fees Accounting Fees Coperator Fees Accounting Fees Repairs and Maintenance R&M - Water Plant R&M - Water Distribution R&M - Water Collection R&M - Water Collection R&M - Water Collection R&M - General Atascocita Central Plant Purchased Sewer Service "C" Major Repairs / Adjustments Shared Lift Stations Operations Bulk Water Purchased Chemicals Permits & Assessments WHCRWA Utilities Office Expense, Postage District Communications Drainage Channel Maintenenace Miscellaneous*	
110,644 57,708 51,912 12,500 12,500 12,500 12,500 12,500 25,637 25,637 25,637 25,637 25,637 25,637 25,637 25,637 25,637 25,637 25,637 25,637 25,637 25,637 25,637 25,637 25,637 25,637 25,71,453	221,805 1,541 168,352	Actuals June 4,506 2,100 2,039 2,039 2,039 2,039 2,039 1,935 11,3	-
174,613 0 40,950 0 44,950 0 48,527 48,527 48,100 14,090 14,090 1,105 4,364 18,000 1,105 4,364 533,946	265,226 1,135 215,563	Actuals July 3,115 1,500 (115) 1,730 1,730 1,730 1,730 1,730 1,730 1,730 1,730 1,730 1,730 1,730 1,730 1,730 1,730 1,735 11,765	•
1,589 1,589 106,742 106,742 6,470 6,470 7,375 2,355 82,442 0 82,445 82,445 0 84,445 0 84,455 10 10 10 10,455 10 10,455 10 10,455 10 10,455 10 10,455 10,	108,331 0 1,589	Actuals August August 1,050 1,050 1,050 6,101 6,205 7,121 7,128 6,00 7,007 7,000 7,007 7,00000000	
456,143 0 161,979 (45,460) 9,600 6,250 6,250 0 (58,442) 0 (2,868) 0 (2,868)	576,385 3,723 618,122	Actuals September 1,118 900 643 0 (425) 0 1,935 11,480 11,480 11,480 11,935 161,978 161,978 165,957 39,422 0 (61,319) 2296,875 11,557 39,422 0 (61,319) 21,174 (100,867) 11,55611,556 11,5566 11,5566 11,5566 11,5566 11,5566 11,5566 11	•
• •	0 0	October 0 0 0 0 0 0	* - 1 - 5 - 5
o O	0 0	o o o o o o o o o o o o o o o o o o o	
o 0	0 0	Actuals December 0 0 0 0 0	A - L - A A
• •	0 0	o o o o o	A - 4 - 10 - 10
• •	0 0	Pebruary 0 0 0 0 0	1-4-10-10-
• •	0 0	Actuals March 0 0 0 0	1 -4: 1010
• •	0 0		Antonale
• •	0 0	o o o o o o	Compat
0 742,989 98,658 161,979 0 323,443 161,722 37,900 39,310 10,155 6,719 6,7637 6,7637 6,772 0	1,333,468 6,399 1,003,626 0	Actuals <u>9,709</u> <u>5,550</u> 815 815 815 3,344 77,500 30,546 7,773 46,785 46,785 46,785 94,662 94,785 94,662 94,785 94,662 94,785 94,662 94,785 94,662 94,785 94,662 94,785 94,662 94,785 94,662 94,785 94,662 94,785 94,662 94,785 94,662 94,785 94,662 94,785 94,	Total

HARRIS COUNTY M.U.D. # 132 Total Actuals for year end 5/31/2022 Breakout of Expenditures

HC MUD 132 - City of Houston SPA Revenue

2013-2014	\$1,474,848.66
2014-2015	\$1,371,303.15
2015-2016	\$1,662,643.30
2016-2017	\$1,689,937.27
2017-2018	\$1,789,328.31

2018-2019 2019-2020 Report date Chck date Report date Chck date SPA date Amount SPA date Amount Mar 2019 Mar 2018 7/18/2019 6/7/19 152,017.84 7/19/2018 6/7/18 177,157.32 Apr 2019 8/16/2018 7/6/18 Apr 2018 132,507.43 8/15/2019 7/15/19 139,490.52 8/14/18 May 2018 144,374.99 9/19/2019 8/8/19 May 2019 138,741.56 9/20/2018 9/7/18 Jun 2018 158,981.06 10/17/2019 9/16/19 June 2019 161,104.01 10/18/2018 10/10/18 Jul 2018 132,991.92 11/21/2019 10/10/19 July 2019 136,418.68 11/15/2018 Aug 2019 11/9/18 Aug 2018 132,986.54 12/19/2019 11/13/19 133,792.89 12/13/2018 1/17/2019 12/10/18 Sept 2018 147,739.96 1/16/2020 12/6/19 Sep 2019 155,461.86 2/21/2019 1/9/19 Oct 2018 145,314.89 2/20/2020 1/13/20 Oct 2019 137,557.60 2/7/19 Nov 2018 Nov 2019 3/21/2019 129,390.52 3/19/2020 2/7/20 149,539.09 3/7/19 Dec 2018 196,350.53 4/16/2020 3/7/20 Dec 2019 205,115.59 4/18/2019 Jan 2019 Jan 2020 125,736.55 5/16/2019 4/4/19 113,547.83 5/21/2020 4/14/20 6/18/2020 5/8/20 Feb 2020 6/20/2019 5/10/19 Feb 2019 132,871.83 113,811.76 \$1,744,214.82 Total \$1,748,787.95 Total

205,706.02

130,554.68

128,503.35

\$1,782,888.63

2020-2021 Report date	Chck date	SPA date	Amount
7/16/2020	7/10/20	Mar 2020	147,691.11
8/20/2020	7/10/20	Apr 2020	122,005.57
9/17/2020	8/7/20	May 2020	148,029.99
10/15/2020	9/10/20	Jun 2020	169,937.67
11/19/2020	10/14/20	Jul 2020	138,251.12
12/17/2020	11/6/20	Aug 2020	138,697.72
1/21/2021	12/7/20	Sept 2020	164,238.83
2/18/2021	1/8/21	Oct 2020	141,481.17
3/18/2021	2/5/21	Nov 2020	147,791.40

3/5/21

4/8/21

5/7/21

Total

Dec 2020

Jan 2021

Feb 2021

4/15/2021

5/20/2021

6/16/2021

2021-2022			
Report date	Chck date	SPA date	<u>Amount</u>
7/15/2021	6/8/21	Mar 2021	211,645.44
8/19/2021	7/12/21	Apr 2021	149,631.07
9/16/2021	8/9/21	May 2021	165,594.24
10/21/2021	9/9/21	Jun 2021	192,436.73

Total

\$719,307.48

Total Collected \$13,983,259.57



Water District Bookkeeping

10/21/2021

Billing SEPTEMBER 2021

HARRIS COUNTY MUNICIPAL UTILITY DISTRICT # 132 PRORATA SHARE OF COSTS FOR 8411 FM 1960 E LIFT STATION #1

Billing for invoices p	paid through cash reports for:	HC #132	HC #151	HC #153	Total]
AUGUST 2021						•
End of Fiscal Year	5/31/22	2,058	380	1,292	3,729	Connections
		55.18%	10.18%	34.64%	100.00%	J
	UTILITIES					CK#
8/20-9/21	Hudson Energy @8411 FM1960E	1,162.37	214.44	729.69	2,106.50	
	Hudson Energy @8411 FM1960E	0.00	0.00	0.00	0.00	
8/23-9/23/21	CenterPoint @8411 FM1960E 6989363-4	13.07	2.41	8.20	23.68	11211
	CenterPoint @8411 FM1960E 6989363-4	0.00	0.00	0.00	0.00	
	<u>OPERATIONS</u>					
8/1-8/31/21	Repairs and Maintenance LS1/ST	11,267.97	2,078.79	7,073.62	20,420.38	11221
Aug/Sep	Mowing LS1 Stuckeys inv	66.22	12.22	41.57	120.00	11224
	Mowing LS1 Stuckeys inv	0.00	0.00	0.00	0.00	
	CURRENT BALANCE DUE	12,509.62	2,307.86	7,853.08	22,670.56	-
	PRIOR BALANCE DUE		0.00	0.00		
	TOTAL BALANCE DUE	[2,307.86	7,853.08		
Please make your o	check payable to:					

Please make your check payable to: Harris County MUD #132 c/o Myrtle Cruz, Inc 3401 Louisiana Street Ste 400 Houston, TX 77002-9552

If you have any questions, please don't hesitate to call or email: Karrie Kay, bookkeeper for the district 713-759-1368 x125 <u>karrie_kay@mcruz.com</u>

HC MUD 132 TexStar Logic Rate Sheet

<u>Rate</u>	Net.Asset.Value.	<u>Deposits</u>	<u>Withdrawals</u>	<u>Account Balance</u>	<u>Market Balance</u>				
0.6951	1.000280	\$2,157,027.62	-\$377,981.89	\$1,779,045.73	\$1,779,492.27				
1.1643	1.020593	\$1,544,156.21	\$0.00	\$3,323,201.94	\$3,908,750.12				
2.0575	1.275583	\$2,303,394.52	\$0.00	\$5,626,596.46	\$7,314,575.40				
2.3387	1.150061	\$1,149,687.06	\$1,546,381.64	\$8,322,665.16	\$8,323,214.46				
0.7475	1.000779	\$569,625.62	-\$2,524,678.87	\$6,367,611.91	\$6,369,719.59				
0.1289	1.000160	\$705.63	\$0.00	\$6,368,317.54	\$6,369,336.47				
0.1007	1.000150	\$0.00	\$0.00	\$6,368,317.54	\$6,369,272.79				
0.0964	1.000145	\$491.79	\$0.00	\$6,368,809.33	\$6,369,732.81				
0.0113	1.00013	\$966.86	\$0.00	\$6,369,776.19	\$6,370,604.26				
0.0100	1.00011	\$0.00	-\$100,000.00	\$6,269,776.19	\$6,270,465.87				
0.0607	1.00040	\$409.09	-\$150,000.00	\$6,120,185.28	\$6,122,633.35				
0.0518	1.000055	\$305.63	-\$155,000.00	\$5,965,490.91	\$5,965,819.01				
0.0389	1.000054	\$272.83	\$0.00	\$5,965,763.74	\$5,966,085.89				
0.0364	1.000038	\$200.21	-\$500,000.00	\$5,465,963.95	\$5,466,171.66				
	0.6951 1.1643 2.0575 2.3387 0.7475 0.1289 0.1007 0.0964 0.0113 0.0100 0.0607 0.0518 0.0389	0.6951 1.000280 1.1643 1.020593 2.0575 1.275583 2.3387 1.150061 0.7475 1.000160 0.1007 1.000150 0.0964 1.000145 0.0113 1.00013 0.0100 1.00014 0.0103 1.00013 0.0104 1.00014	0.6951 1.000280 \$2,157,027.62 1.1643 1.020593 \$1,544,156.21 2.0575 1.275583 \$2,303,394.52 2.3387 1.150061 \$1,149,687.06 0.7475 1.000179 \$569,625.62 0.1289 1.000160 \$705.63 0.1007 1.000150 \$0.00 0.0964 1.00013 \$966.86 0.0100 1.00011 \$0.00 0.0607 1.00040 \$409.09 0.0518 1.000055 \$305.63 0.0389 1.000054 \$272.83	$\begin{array}{c ccccccccccccccccccccccccccccccccccc$	$\begin{array}{c ccccccccccccccccccccccccccccccccccc$				

INVESTMENT REPORT, AUTHORIZATION AND REVIEW

Report for Harris County MUD #132 AAAm		Prepared for the	reporting pe	eriod ("Period") fro)m	9/1/2021	to	9/30/2021	P12
Investment Pools	Rate	Beginn'	ning Value for	r Period	Gain (Loss) to	Deposits or	Endi'	ing Value for Pe	eriod
fund	· · · · ·	Book	N.A.V.	Market	Market Value	(Withdrawals)	Book	N.A.V.	Market
OP Logic (TexStar)	0.0389%	5,965,763.74	1.00005	5,966,085.89	0.00	(499,799.79)	5,465,963.95	1.000038	5,466,171.66
	0.0389%	5,965,763.74		5,966,085.89	0.00	(499,799.79)	5,465,963.95		5,466,171.66
Certificates of Deposits	,	Purchase	Term in	Begin Value	Interest accrued		Ending Value	Date of	Date of
fund	· · · · · · · · · · · · · · · · · · ·	Value	Days	for Period	this period	(Withdrawals)	for Period	Purchase	Maturity
OA Spirit of Texas	0.20%	244,343.38	181	244,599.10					8/22/2021
OA Veritex Bank	0.30%	244,673.62	1 1	244,697.75		0.00	244,758.08	1 1	8/20/2022
OA Wallis State Bank	0.25%	240,000.00		240,290.96	1	0.00	240,340.27	1 1	3/8/2022
OA Texan Bank	0.45%	241,564.66		241,728.46		0.00	241,820.39	1 1	7/8/2022
OA Allegiance Bank	0.25%	240,000.00	365	240,387.95	49.32	0.00	240,437.26		1/8/2022
<u> </u>	0.3230%	1,210,581.66	365	1,211,704.22	237.50	0.00	1,211,941.72		173
total investments	0.0785%	7,176,345.40	365	7,177,790.11	237.50	(499,799.79)	6,677,905.67	wam:	32
Compliance Statement.	The investme	nts (reported on abc	ove) for the P	eriod are in complia	nce with the investm∉	ent strategy expressed			
	in the District's	's Investment Policy	and the Publi	ic Funds Investmen	t Act.				
Review.					ne Board for its review for the management of	v and to make any chan of District funds.	ıges		
Signatures. Myrtle Cruz, Inc. Vinvest.xls version 2.4	Investment C	Officer		(please sign & date)		Bookkeeper (Myrtle	Cruz, Inc.)		

Mary Jarmon - Recent PFIA Training Date: 10/2019

Karrie Kay

HARRIS COUNTY MUD 132

Tax ID - Pledge:	746246462-20158
1st. Consultant:	MCI-MYRTLE CRUZ, INC.
2nd. Consultant:	

BBVA

Pledge Date:09/01/2021Accounts Through:8/31/2021 10:00 PMMemo Posts Through:NO MEMO POSTS

Deposits

Interest Account

<u>Acct No</u> 0000053314 2516150486	<u>Funds Type</u> Interest Account Interest Account	<u>Class</u>	<u>Balance</u> \$572,086.27 \$40,495.11	<u>Interest</u> \$0.00 \$0.00	<u>Total</u> \$572,086.27 \$40,495.11	
Subtotal In	terest Account		\$612,581.38	\$0.00	\$612,581.38	
Total Depos			\$612,581.38	\$0.00	\$612,581.38	

Securities

<u>Agency</u> FHLB-A-LO	<u>Custodian</u> CH	<u>CUSIP</u> 163320	<u>M</u>	<u>faturity Date</u> 11/04/2021	<u>Date Pledged</u> 06/24/2021 02:25 PM	Units Pledged	<u>Market Value</u> \$1,300,000.00
Total Securit	ies Pledged					1,300,000	\$1,300,000.00

DEPOSIT / COLLATERAL POSITION CALCULATION

Subtotal Interest Deposits Subtotal Non-Interest Deposits Subtotal Bond Fund Deposits	\$612,581.38 \$0.00 \$0.00
TOTAL DEPOSITS LESS APPLICABLE FDIC	\$612,581.38
Subtotal Interest Deposits	\$250,000.00
Subtotal Non-Interest Deposits	\$0.00
Subtotal Bond Fund Deposits	\$0.00
Deposits Requiring Collateral	\$362,581.38
TOTAL SECURITIES PLEDGED	\$1,300,000.00
DEPOSIT COLLATERAL POSITION - 100%	\$937,418.62
DEPOSIT COLLATERAL POSITION - 105%	\$919,289.55

359%

Deposit / Collateral Report by District

BBVA



HARRIS COUNTY MUD 132

Tax ID - Pledge:	746246462-20158	Pledge Date:	08/02/2021
1st. Consultant:	MCI-MYRTLE CRUZ, INC.	Accounts Through:	7/30/2021 10:00 PM
2nd. Consultant:		Memo Posts Through:	NO MEMO POSTS

Deposits

Interest Account

Total Deposi	ita		\$775,226.90	\$0.00	\$775.226.90	
	erest Account		\$775,226.90	\$0.00	\$775,226.90	
2516150486	Interest Account		\$40,495.11	\$0.00	\$40,495.11	
<u>Acct No</u> 0000053314	<u>Funds Type</u> Interest Account	<u>Class</u>	<u>Balance</u> \$734,731.79	Interest \$0.00	<u>Total</u> \$734,731.79	

Securities

Agency	<u>Custodian</u>	CUSIP	Maturity Date	Date Pledged	Units Pledged	Market Value
FHLB-A-LO	CH	163320	11/04/2021	06/24/2021 02:25 PM	1,300,000	\$1,300,000.00
Total Securit	ies Pledged			*****	1,300,000	\$1,300,000.00

DEPOSIT / COLLATERAL POSITION CALCULATION

Subtotal Interest Deposits	\$775,226.90
Subtotal Non-Interest Deposits	\$0.00
Subtotal Bond Fund Deposits	\$0.00
TOTAL DEPOSITS LESS APPLICABLE FDIC Subtotal Interest Deposits Subtotal Non-Interest Deposits Subtotal Bond Fund Deposits	\$775,226.90 \$250,000.00 \$0.00 \$0.00
Deposits Requiring Collateral	\$525,226.90
TOTAL SECURITIES PLEDGED	\$1,300,000.00
DEPOSIT COLLATERAL POSITION - 100%	\$774,773.10
DEPOSIT COLLATERAL POSITION - 105%	\$748,511.76

248%





Harris County MUD 132 Operations Report for the month of September 10/21/2021

alla Jahis

Allen Jenkins Senior Account Manager

Executive Summary

Previous Meeting Action Item Status

Item	Location	Description	Status

Current Items Requiring Board Approval

Request	Location	Description	Est. Cost

Compliance Summary

- Water Distribution -- Monthly Bacteriological Samples were taken throughout the district. All came back compliant (no coliform found; no E. coli found).
- Current Annual Avg. CL2 Res.1.92 Mg/I
- Wastewater Collection All Compliant

Operations Summary:

- Potable Water Production
- Total water Billed for the month 27,458,000
- Total water Pumped for the month 33,531,000
- Accountability 83.9%
- Potable Water Distribution
- Purchased Smart meters
- Replaced the Driveway level and sod, on Lake Mist Ct.
- Performed Annual Chemical Feed system PM at WP 1 & 2
- Repaired 3 water line leaks

- Replaced 8-inch gate valve on BP 2 at WP 2
- Replaced the A/C unit at WP 2
- Performed six-month PM at WP 1 & 2
- Performed Miscellaneous repairs for TX dot Project
- Sanitary Sewer Collection
- Processed generator rental invoices for LS # 1
- Repaired Guide Rails at LS # 1
- Cleaned Lift Station #1
- Repaired Broken sewer line on Sunny Shores
- Cleaned Sewer Line on Lake Mist Ct.
- Repaired sewer lead on Lake Mist Ct.
- Builder Services / Inspection
- <u>Customer Care</u>
- Delinquent letters mailed 107 on 8/31
- Delinquent Tags Hung 30 on 9/22
- Disconnects for non-Payment 6 on 9/28
- There are no accounts for Consideration to write offs this month.
- There are 7 accounts for Consideration to send to Collections this month Totaling \$ 1136.15

September **OPERATIONS REPORT** H.C.M.U.D. NO. 132 FOR THE MONTH OF September 2021



OPERATIONS EXPENSES:		September 2021	4 MONTHS YTD
BASIC OPERATIONS		\$11,375.00	\$46,425.00
POSTAGE, MAILING, COPIES, ETC.		5,613.25	17,290.37
WATER TAPS NO.	1 RESIDENTIAL, 1 COMMERCIAL	650.00	650.00
SEWER TAPS NO.	0 RESIDENTIAL, 0 COMMERCIAL	0.00	0.00
WATER PLANT MAINTENANCE		23,655.37	53,024.07
WATER LINE MAINTENANCE		196,607.15	375,155.95
SEWER LINE MAINTENANCE/DRAIN	IAGE DITCH	16,005.77	31,476.19
TEMPORARY METER		0.00	0.00
BUILDER LOT INSPECTION		0.00	0.00
LIFT STATION MAINTENANCE		26,625.72	82,376.34
ADMINISTRATIVE		0.00	399.01
CREDIT MEMO		0.00	0.00

TOTAL AMOUNT INVOICED

\$280,532.26

\$606,796.93

MAINTENANCE COSTS FOR LIFT STATION NUMBER 1		\$21,557.08	\$68,610.11	
BUILDER DAMAGES	CURRENT	30-60 DAYS	60-90 DAYS	OVER 90 DY
CITY OF HOUSTON	\$0.00 \$0.00 \$0.00 \$0.00 \$0.00	\$0.00 \$0.00 \$0.00 \$0.00 \$0.00	\$0.00 \$0.00 \$0.00 \$0.00 \$0.00	\$16,369.06 \$0.00 \$0.00 \$0.00 \$0.00

TAP ACTIVITES	
WATER TAP FEES	

WATER TAP FEES	1 RESIDENTIAL, 0 COMMERCI	\$1,615.00	\$1,615.00
SEWER TAP FEES	1 RESIDENTIAL, 2 COMMERCI	520.00	\$520.00
OTHER FEES/TEMP MTR	0 RESIDENTIAL, 0 COMMERCI	0.00	\$0.00
ASSESSMENT FEES/BUILDER	0.00	\$0.00	
ENDING NUMBER OF WATER CONNECTIONS RESIDENTIAL			1742
ENDING NUMBER OF WATER (CONNECTIONS COMMERCIAL		203
ENDING NUMBER OF SEWER	CONNECTIONS		1853

WATER BILL RECEIVABLES

30 DAY	\$16,192.74
60 DAY	19,280.12
90 DAY	1,932.49

WATER PLANT OPERATIONS:

	BEGINNING	ENDING	GALLONS	GALLONS
TOTAL WATER PUMPED	8/31/2021	9/29/2021	33,531,000	137,855,000
AMOUNT FLUSHED & WATER BRE	AKS & 151 Interconr	nect	688,225	5,816,425
AMOUNT BILLED			27,458,000	115,541,000
ESTIMATED INTERCONNECTION L	ISAGE THIS PERIO	D FROM 152	0	0
PERCENT BILLED VS. PUMPED (IN	CLUDES INTERCO	NN)	83.94%	88.03%
GALLONS COMMERCIAL, APARTM	ENTS, IRRIGATION		9,942,000	44,028,000
GALLONS RESIDENTAIL			17,516,000	71,303,000

HARRIS COUNTY MUNICIPAL UTILITY DISTRICT NO. 132 MAJOR MAINTENANCE SUMMARY September 2021



LIFT STATION MAINTENANCE

1. Cleaned Lift Station 1 on August 30, 2021 per preventative maintenance schedule.

Cost: \$7,274.39

2. Cleaned the check valve and repaired the guide rails for LP1 at Lift Station 1 on August 5, 2021.

Cost: \$2,750.00

3. Performed six-month preventative maintenance at Lift Station 2 on September 10, 2021.

Cost: \$1,587.69

- 4. Generator rental for Lift Station 1 from August 11, 2021 thru September 7, 2021. Cost: \$4,217.95
- 5. Cleaned lift pump 1 check valve at Lift Station 1 on September 16, 2021. Cost: \$1,457.50



SEWER LINE MAINTENANCE

- 1. Cleaned and televised the storm sewer line in the District on July 13, 2021. Cost: \$2,64.87
- Exposed the sewer lead at 7811 Lake Mist and found it was full of sand. Cleaned, removed and replaced the damaged sewer line. Backfilled and cleaned the area.
 Cost: \$3,540.96
- 3. Jet and cleaned the blockage in the sewer main at 20307 Spoonwood on August 27, 2021.

Cost: \$1,226.73

4. Located and repaired broken sewer line at 20314 Sunny Shores on September 29, 2021. Called for sewer blockage to be vactored and cleaned. Jet and cleaned the sewer line.

Cost: \$5,599.76

WATER LINE MAINTENANCE

- Exposed the damaged valve stack after removing the asphalt at 6300 FM 1960 East on July 13, 2021. Exercised the valve, replaced the stack and backfilled. Cost: \$1,148.58
- 2. Replaced 2" meter with smart meter at 7359 FM 1960 on July 29, 2021. Cost: \$24,695.66
- 3. Probed the area and dug around to locate valve at 8727 FM 1960 East on August 2, 2021. Valve not located.

Cost: \$1,867.67

- 4. Isolated and flagged off water leak at 7021 Atascocita Road on August 16, 2021. Cost: \$1,751.06
- 5. Jet and cleaned the sewer line, leveled the area, replaced the sod and gravel driveway. Repaired the irrigation system, landscaping lights and repaired flower beds after sewer and water line repairs at 7811 Lake Mist Court on August 21, 2021.

Cost: \$23,245.75


6. Investigated the water leak at 19311 West Lake Houston Parkway, exposed the water leak on the 2" water line, notified management, flagged off and secured the area on September 1, 2021.

Cost: \$3,294.82

7. Exposed, removed and replaced the leaking gate valve at 7130 FM 1960 East on September 22, 2021. Backfilled and cleaned the area.

Cost: \$1,019.78

 Isolated the water main for fire line repairs in the District on September 28, 2021. Cost: \$1,137.11



WATER PLANT MAINTENANCE

1. Performed annual chemical feed system preventative maintenance at Water Plant 1 on May 4, 2021.

Cost: \$1,444.56

2. Performed annual chemical feed system preventative maintenance at Water Plant 2 on May 4, 2021.

Cost: \$1,499.39

3. Purchased and replaced 8" gate valve nuts and bolts, cleaned and installed on booster pump 2 at Water Plant 2 on September 14, 2021.

Cost: \$2,066.60

4. Removed and replaced control room air conditioner at Water Plant 2 on August 31, 2021.

Cost: \$1,656.51

5. Performed six-month preventative maintenance at Water Plant 1 on September 14, 2021.

Cost: \$1,473.55

6. Performed six-month preventative maintenance at Water Plant 2 on September 21, 2021.

Cost: \$1,503.44

7. Pulled booster pump 2 from Water Plant 2 on September 17, 2021 and delivered to shop for repairs.

Cost: \$1,441.33



ADMINISTRATIVE MAINTENANCE

1. There are no major maintenance items to report this month.

TX DOT Repairs

1. Miscellaneous repairs for TX Dot Project

Cost: \$86,545.33

PENDING

HARRIS COUNTY MUNICIPAL UTILITY DISTRICT NO. 132 HISTORICAL MAJOR MAINTENANCE SUMMARY Sep-21

WATER PLANT #1			WATER PLANT #2	
DATE			REPAIR DATE DESCRIPTION	COST
lan ff	INSTALLED SECURITY SYSTEM	\$1,680.12	Jan-15 INSTALLED SECURITY SYSTEM	\$1,321.60
	REPAIR LEAK ON PO4 PUMP	\$685.36	Jan-15 REPLACED HPT PRESSURE SWITCH	\$716.84
Mar-15	REPLACED BP3 OVERLOAD RELAY	\$740.74	Feb-15 REPLACE VENT SCREEN ON GST 2	\$523.32
Jun-15	REPLACED MERCOID SWITCH	\$975.87	Apr-15 TIGHTENED WELL PHASE CONNECTIONS	\$566.71
	REPLACED AIR LINE	\$600.49	Jun-15 RESET SOFT START	\$1,287.40
	INSTALLED WELL LOANER MOTOR REPAIRED WELL 1	\$1,320.23 \$53.468.64	Jun-15 REPLACED BOOSTER PUMP 2 BREAKER Aug-15 REPLACED WELL MOTOR	\$5,977.91 \$32.302.60
	WASHED AND CLEANED HPT	\$53,468.64 \$1.007.26	Sep-15 REMOVED MANWAY	\$32,302.60
	INSTALLED WIRELESS PHONE SERVICE	\$741.03	Oct-15 REPAIRED WELL METER	\$4,364.80
	WIRED IN BOOSTER PUMP 1	\$549.83	Oct-15 CLEANED HPT	\$815.35
	INSTALLED ALTITUDE GAUGE	\$591.72	Feb-16 REPAIRED BOOSTER PUMP MOTOR 1	\$4,199.53
	REPLACED 12" CHECK VALVE INSTALL AUTO DIALER LOANER	\$3,424.14 \$942.36	Nov-15 REPLACED GENERATOR TRANSFER SWITC Apr-16 REPLACED OVERLOAD BLOCK	\$18,063.27 \$1.039.57
	CLEAN GST 1	\$15.892.56	Nov-16 ANNUAL WELL TEST	\$550.00
Sep-16	REPAIRED ATS	\$4,949.32	Nov-16 PULLED BOOSTER PUMP MOTOR 3	\$517.22
	ANNUAL WELL TEST	\$550.00	Dec-16 DEWIRED AND WIRED BP MOTOR 3	\$1,493.65
	REPAIRED AUTO DIALER REPLACED SOIL AND SEED	\$1,615.31	Dec-16 REPAIRED BP MOTOR 3	\$5,696.21
	REPLACED SOIL AND SEED REMOVED MANWAY	\$1,354.62 \$546.88	Dec-16 REPLACED HPT PROBES Jan-17 PULLED BP2 MOTOR	\$967.55 \$1,196.50
	CLEANED THE GST AND HPT	\$2,254.55	Feb-17 REINSTALLED BP MOTOR 1	\$3,631,57
Apr-17	REPAIRED BLEACH TANK DISPLAY	\$727.59	May-17 INVESTIGATED GENERATOR TRANSFER	\$559.17
	CONNECTED AIR COMPRESSOR TO HPT	\$1,504.71	Aug-17 CHECKED IN WATER PLANT 1 AND 2	\$509.73
	REMOVED MANWAY	\$559.50	Sep-17 REINSTALLED MANWAY	\$615.16
	REPAIRED BLEACH LINE CLEANED THE GST	\$667.10 \$4,770.49	Nov-17 CLEANED AND REINSTALL MANWAY GST Sep-17 VACTORED AND CLEANED GST	\$1,103.24 \$3,995.07
	REINSTALLED MANWAY	\$4,770.49 \$769.91	Feb-18 INSTALL/REMOVE TEMP WIRING	\$3,995.07 \$577.68
	CLEANED GST AND HPT	\$6,234,49	Feb-18 REPLACE CHEMICAL ROOM BREAKER	\$716.34
	REPLACED BP CONTACTS & WP2	\$6,923.54	Apr-18 INSTALLED LOANER BREAKER	\$1,742.50
	REMOVED MANWAY	\$671.69	Apr-18 REPLACED BOLTS ON SECURITY LIGHT POLE	\$846.72
	CLEANED THE GST	\$1,782.73	May-18 PUCHASED CONTROL TRANSFORMER	\$4,790.72
Sep-17 Doc 17	REPLACED WELL MOTOR REMOVED MANWAY	\$42,445.70 \$559.82	May-18 REPLACED BOOSTER PUMP 3 STARTER Aug-18 REPLACED SITE GLASS AND SUPPORTS	\$4,232.10 \$736.20
	CLEANED GST 1. HPT 1 AND 3	\$3.054.39	Sep-18 REPLACED BP MOTOR 1	\$5,992.59
	CLEANED WELL CONTACT	\$908.26	Sep-18 REPAIR BP2	\$5,041.69
	REPAIRED HOA BP3	\$624.88	Nov-18 REPLACED 12" GATE VALVE	\$3,749.19
	REINSTALLED MANWAY	\$873.74	Dec-18 INSTALLED LEVEL TRANSDUCER	\$1,146.42
	REPLACED GASKET, REINSTALLED MANI REPLACED BATTERIES	\$1,357.94 \$585.43	Jan-19 REINSTALLED MANWAY Feb-19 SET GST CONTROLS	\$1,063.43 \$612.69
	REINSTALLED MANWAY	\$505.43	Feb-19 REPLACED WELL MOTOR CONTACTS	\$1.637.41
	REPLACED MANWAY GASKET	\$858.36	Feb-19 PURCHASED AIR RELEASE VALVE	\$2,490,40
Jun-18	REMOVED MANWAY GST 2	\$836.65	Mar-19 REINSTALLED GST 2 MANWAY	\$859.65
	CLEANED GST 2	\$5,101.70	Mar-19 GLEANED GST 2	\$4,950.00
	REINSTALLED MANWAY REPLACED AIR CONDITIONER	\$582.67 \$1.117.29	Apr-19 CLEANED AIR RELEASE VALVE May-19 REPLACED TIMER	\$951.30 \$1.015.88
	REPLACED AIR CONDITIONER REPLACED AIR COMPRESSOR BELT	\$1,117.29 \$2.257.20	Jun-19 REPLACED FIMER	\$1,015.88 \$2,400.00
	REPLACED BP2 PACKING	\$647.68	Jun-19 REPLACED LEAKING BLEACH PIPE	\$617.12
	REPAIRED LEAKING AIR RELEASE VALVE	\$613.61	Jul-19 INSTALLED BACKUP BLEACH PUMP	\$2,400.00
	REPLACED SOFT START	\$10,621.02	Jul-19 INSTALLED BACKUP BLEACH PUMP	\$2,400.00
	REPLACED AIR RELEASE VALVE	\$579.31	Jun-19 ADJUSTED MILTRONIICS	\$1,123.22
	REPAIRED WELL MOTOR REPLACED HOA SWITCH	\$29,801.20 \$877.35	Nov-19 REPAIR AIR RELEASE VALVE Jan-20 REPAIRED LIGHTS/SECURITY	\$543.16 \$840.04
	REPLACED BLEACH PUMP	\$2,400.00	Feb-20 REPAIRED AIR RELEASE VALVE	\$3,462.13
Jun-19	REPLACED AC PRESSURE SWITCH	\$1,031.91	Mar-20 REPLACED BLEACH PUMP TUBE	\$873.55
Jul-19	INSTALLED BACKUP BLEACH PUMP	\$2,400.00	Mar-20 INSTALL SURGE PROTECTION	\$2,964.07
	REPLACED SOIL FROM BLEACH LEAK	\$2,453.95	Mar-20 REPAIR LIGHTS	\$1,576.16
	ADJUST A/C BELT CALIBRATE PLC	\$732.37 \$2.878.74	Mar-20 REPLACED GST LEVEL GAUGE Apr-20 REPLACED GENERATOR BATTERIES	\$3,365.61 \$698.35
	REPLACE A/C BELT	\$2,070.74 \$1.274.35	Apr-20 REPLACED LED LIGHTS	\$1,452,97
	WELL TESTING	\$1,210.00	Feb-21 INSTALL ISOLATION VALVE HPT	\$1,182.59
	REPLACED GENERATOR BATTERIES	\$1,147.01	Apr-21 INSTALL DRAIN LINE/REPAIR PACKING	\$1,363.22
	REPLACED BP4MOTOR	\$17,385.50	May-21 PRESSURE WASHED HPT 2	\$1,565.31
	REPAIRED GENERATOR EXHAUST	\$3,755.30 \$1,949.24	Sep-21 REPLACED GATE VALVE BOLTS BP2	\$2,066.60 \$1.656.51
	PURCHASED BLEACH PUMP ROLLER SEALED WELL BASE	\$1,949.24 \$617.11	Aug-21 REPLACED AIR CONDITIONER Sep-21 PULLED BP2	\$1,656.51 \$1,441.33
	REPAIRED BUILK HEAD	\$508.83	Sep-21 FOLLED BF2	31,441.55
Oct-20	BYPASSED CONTROLS AND ADJUSTED SOFT STA	\$1,923.82		
	REPAIR LANSCAPE/SPRINKLER	\$2,725.80		
May-21	REPLACED HPT 3 PROBE ENCLOSURE	\$1,263.71		
	TOTAL	\$269.356.45	TOTAL	\$169.697.47
	10162	v=00,000.40	IUTAL	\$105,057.47
	LIFT OTATION #4		LIET OTATION #0	

	LIFT STATION #1			
DATE	DESCRIPTION	COST		
	INSTALLED SECURITY SYSTEM	\$1,288.06		
Jan-15	REPLACED GENERATOR BATTERIES RESET GENERATOR ANNUCIATOR	\$667.04 \$610.57		
Mar-15	RESET LIFT PUMP 3	\$1,482.46		
Jan-16	MONITORED LIFT STATION	\$3,005.93		
Feb-16	FABRICATED PANEL	\$830.67		
	INSTALLED BATTERY CHARGER	\$555.10		
	DERAGGED LIFT PUMPS	\$2,080.85		
May-16	REPLACED NATURAL GAS LINE MODIFIED CHECK VALVE	\$1,130.46 \$756.50		
	REINSTALLED LP3	\$1,629.18		
Jul-16	CLEANED LIFT STATION	\$28,429.56		
Aug-16	CLEANED LP 1	\$1,402.69		
	CLEANED BOTH LPS	\$2,012.46		
Jun-16	PURCHASE LIFT PUMPS PULL AND CLEAN LIFT PUMPS	\$85,987.55 \$1,903.75		
	INSTALL LP 3	\$1,280.70		
Sep-16	REPLACED BREAKERS AND OVERLOADS	\$6,292.44		
	PULL AND CLEAN LP 1 AND 2 CLEANED LIFT STATION AFTER HURRICANE	\$918.11 \$9,682.83		
	REPLACED RELAYS	\$9,682.83		
Sep-17	REPLACED RELAYS	\$2,133.56		
Sep-17	REPLACED GENERATOR BATTERIES	\$1,091.78		
Feb-18	PULLED AND CLEANED LIFT PUMPS	\$1,112,30		
	PULLED AND CLEANED LIFT PUMPS	\$847.71		
	PULLED AND CLEANED LIFT PUMPS REAPRIED GUIDE RAILS	\$955.02 \$1,067.00		
Aug-18 Sep-18	PULL LP2	\$1,067.00		
Oct-18	REPLACE DAMPENER	\$916.20		
Oct-18	CLEANED LIFT STATION	\$5,459.65		
	REPLACED SURGE PROTECTION	\$1,088.46		
Oct-18	INSTALLED CONTROL PANEL EXHAUST FAN	\$2,303.94		
	REPAIRED RAILS INSTALLED SOFT START	\$2,661.12 \$2,792.44		
Jan-19	REPAIRED LIFT PUMP 2	\$17,500.57		
Jan-19	WIRED IN AND TESTED LP2	\$566.81		
Jan-19	PULLED LP 1	\$989.51		
Dec-18	PURCHASED GUIDE RAIL BRACKET	\$825.00 \$18,168.47		
	REPAIRED LP 1 REPAIRED MIXER PUMPS	\$18,168.47 \$1,531.69		
	PULL LP 3	\$1,531.69		
May-19	CLEANED LIFT STATION DUE TO GREASE	\$25,808.13		
Jun-19	REPLACED GENERATOR BATTERIES	\$643.69		
Aug-19	REPLACED LP3 CONTACTS	\$1,722.82		
	PULL LP 2 WIRE IN AND TEST LP2	\$1,053.77 \$1,071.09		
	PICK UP/DELIVER MIXERS	\$1,071.09 \$536.03		
	REPAIRED LP2 CHECK VALVE	\$2,761.35		
	ADDITIONAL LS CLEANING	\$6.068.09		
	REPAIRED GUIDE RAIL	\$5,824.50		
Mar-20	REPLACE AUTO DIALER KEYPAD	\$1,622.73		
Apr-20	PURCHASED/INSTALLED MIXERS CLEANED LIFT PUMPS	\$22,241.95 \$1,176.33		
	REPAIRED 2" AIR RELEASE VALVE	\$509.15		
May-20	DEWIRED LP 1	\$1,186.28		
	PULL AND CLEAN LP 1 AND 2	\$1,182.94		
May-20	INSTALL SPARE LP	\$1,075.10		
Jun-20	CLEANED CHECK VALVE 1	\$1,279.05		
Aug-20	REPAIRED LP 1 INSTALLED RENTAL GENERATOR	\$24,109.38 \$10,441.80		
Aug-20 Sop 20	REPLACED FLOATS	\$1,184.21		
Oct-20	REPLACED FLOATS REPLACED MISSING GENERATOR CABLES	\$1,703.30		
Nov-20	PULLED AND DELIVERED MIXERS TO SHOP	\$1,587.56		
Dec-20	CLEANED LS	\$8,764.38		
	GENERATOR RENTAL	\$9,026.56		
	CLEANED LS SET UP/TAKE DOWN GENERATOR	\$10,369.09		
Apr-21	GENERATOR RENTAL	\$1,386.59 \$15,552.90		
Mar-21	CLEANED LS	\$17,577.94		
May-21	CLEANED LS	\$9,294.96		
Apr-21	ANNUAL ELECTRICAL PM	\$1,059.43		
May-21	GENERATOR RENTAL GENERATOR RENTAL	\$8,023.40 \$4,011.70		
Jun-21 Mar-21	GENERATOR RENTAL GENERATOR RENTAL	\$4,011.70 \$8.023.40		
	INSTALLED NEW VFD LP 3	\$5,473.63		
Jul-21	DEWIRE AND PULL LP3	\$1,014.00		
Jul-21	CLEANED LS	\$9,270.77		
Aug-21	GENERATOR RENTAL	\$8,023.40		
Aug-21	CLEANED AND REPARED GUIDE RAILS GENERATOR RENTAL	\$2,750.00 \$4,217.95		
	CLEANED LP1 CHECK VALVE	\$4,217.95 \$1,457.50		
	TOTAL	\$456,264.84		

	TOTAL	\$169,697.4
	LIFT STATION #2	
REPAIR DATE	DESCRIPTION	COST
DATE	DESCRIPTION	COST
	DERAGGED PUMPS	\$1,392.9
Mar-17	INSTALLED NEW CABLE HOLDERS CLEANED LIFT STATION	\$1,073.9 \$859.6
May-17	NO POWER/TRANSFER SWITCH GLITCH	\$859.61
Oct-17	CLEANED ATS AFTER HURRICANE	\$582.8
	PULLED LP3	\$715.11
Jun-18	REPLACED LP3 CLEANED LIFT STATION	\$12,164.03 \$2,246.24
Sep-18	REPLACED GENERATOR	\$2,246.24
	REPLACED LP2 IMPELLER	\$3,968.13
Dec-18	REPLACED LP1 IMPELLER REPLACED LP1 HANDLE	\$3,982.41
Jan-19 May 10	CLEANED LIFT STATION	\$715.74 \$2,020.81
Dec-19	PULL AND CLEAN LP1	\$563.91
Dec-19	UPDATE DIALER	\$537.73
Oct-20	CLEANED LIFT STATION	\$1,573.3
	TOTAL	\$71,810.2
	-	
REPAIR	LIFT STATION #3	
DATE	DESCRIPTION	COST
lan.1E	INSTALLED SECURITY SYSTEM	\$1,311.0
Feb-15	REPLACED CONTACTS ATS	\$1,311.0
Nov-15	REPAIRED LP1	\$5,357.6
Mar-16	REPAIRED GATE	\$534.6
Oct-16 May 17	CLEANED LS CLEANED LIFT STATION	\$875.3 \$803.1
Aug-17	PULLED AND INSPECT LP3	\$550.62
Aug-17	PULLED AND CLEANED LP3	\$680.3
Sep-17	REPLACED POWER SUPPLY REPLACED MERCOID SWITCH	\$1,224.5 \$569.3
Sep-17	BYPASSED PUMP SET POINTS	\$709.5
Dec-17	REPLACED AUTO DIALER	\$2,277.9
	REPLACED ATS	\$5,081.63
Apr-18 May 18	DEWIRED LP2 SET UP BYPASS RETURNED RENTAL BYPASS PUMP	\$656.5I \$811.0I
Jun-18	VACTORED LIFT STATION	\$1,932.74
Sep-18	REPLACED GENERATOR	\$37,950.00
Jan-19	REPLACED FLOODED EQUIPMENT	\$8,500.0
	REPLACED AIR CELL CLEANED LIFT STATION	\$733.8 \$1,428.4
Sep-20	REPLACED AIR CELL	\$1,659.3
Oct-20	CLEANED LIFT STATION	\$1,220.6

τοτα

\$75.51

REPAIR	WATER LINE REPAIRS		L L
DATE Jan-15	ADDRESS 8627 PINES PLACE - C	COST \$4,328.75	J J F
Jan-15 Feb-15	ATASCOCITA TRACE;ATASCOCITA RD W LAKE HOUSTON;FM 1960	\$1,863.59 \$1,736.47	F
Mar-15 Mar-15	8338 ATASCOCITA LAKE WAY - C 8406 ATASCOCITA LAKE WAY - C	\$1,148.67 \$2,408.44 \$2,491.30 \$2,135.64	A A A
Jun-15	21222 ATASCOCITA PLACE - I PINE ECHO;PINE SHORES - C KINGS RIVER;ATASCOCITA SHORES - I	\$2,135.64 \$4,643.85 \$2,467.00	A A
Jun-15	7803 LAKE MIST - C 20422 PERRYOAK - C 8203 MAGNOLIA GLEN - I 20315 ARROW COVE - C	\$57,350.34 \$3,480.62 \$2,861.71	A A N
Jun-15 Jul-15	PINE ECHO; PINE SHORES - I 20339 ATASCOCITA SHORES - C	\$3,915.68 \$3,967.68 \$6,434.08	N N N
lul-15	CLEANED AND OPERATED VALVES 19611 PINE CLUSTER - C 7903 DEATON - C	\$10,293.06 \$1,263.90 \$2,727.43	ل ل ل
Aug-15 Aug-15	8003 HURST FOREST - C 19711 HURSTWOOD - C 20510 SUNNY SHORES - C	\$993.98 \$993.98 \$3,199.05	ل ل ل
Oct-15 Oct-15	20206 ATASCOCITA LAKE 8334 BUNKER BEND - C	\$1,366.75 \$7,911.10 \$1,788.86	J
Oct-15	7802 HURST FOREST - C 8315 SHORE GROVE - C 20543 ATASCOCITA SHORES - C	\$514.21 \$3.394.63	Â
Sep-15	8723 PINES PLACE - C 20506 ATASCOCITA SHORES - C 20310 SPOONWOOD - C	\$3,747.85 \$3,661.83 \$11,368.97	A A A
Sep-15 Oct-15	7065 FM 1960 - I 7710 HURST FOREST - C	\$11,368.97 \$1,182.14 \$4,325.73 \$1,691.54	A
Oct-15 Oct-15	19607 AUTUMN CREEK - C 8331 LAUREL LEAF - C 19622 AUTUMN CREEK - C	\$2,661.06 \$3,068.52 \$5,227.53	s
Oct-15 Oct-15	1902 NO 1980 2030 FM 1980 20319 ATASCOCITA SHORES 19606 HURSTWOOD - C 7807 BEAVER LAKE - C 8930 SHOREVIEW - C	\$5,442.06 \$9,045.70 \$2,863.62	c c s
Oct-15 Oct-15 Oct-15	7807 BEAVER LAKE - C 8930 SHOREVIEW - C	\$6,303.04	ل ل
Oct-15	8218 AMBER COVE - C 8022 TWELFTH FAIRWAY - C 19703 SWEET FOREST - C 20407 SUNNY SHORES - C	\$1,054.52 \$1,171.50 \$12,269.95 \$1,919.39	ل ل ل
Nov-15 Nov-15 Nov-15	20407 SUNNY SHORES - C 19515 GAMBLE OAK - C 20006 LEGEND OAK - C	\$2,556.33 \$1,568.42 \$4,049.35	D F
Nov-15 Dec-15	20339 ALLEGRO SHORES - C 20411 PERRYOAK - I 20115 MAGNOLIA BEND - C	\$4,935.76 \$1,902.17	N N
Jan-16 Nov-15	8218 AMBER COVE - I 20014 EIGHTEENTH FAIRWAY - I	\$1,644.72 \$1,903.00 \$6,256.40 \$4,903.00	N
Jan-16 Jan-16	20115 ATASCOCITA SHORES - I 8007 SEVENTEENTH GREEN - C 19511 SWEETGUM FOREST - C	\$4,903.00 \$2,936.31 \$2,225.98	4 4 N
Nov-15 Aug-15 Feb-16	8602 PINE SHORES - I 20015 PINEHURST BEND - I 8230 MAGNOLIA GLEN - C	\$2,102.09 \$556.01 \$1,959.73	N N J
Feb-16 Feb-16	20510 RIVERSIDE PINES - C 8003 HURST FOREST - C 20010 EIGHTEENTH FAIRWAY - I	\$6,046.17 \$4,834.19 \$3,280.48	ل ل ل
Jan-16 Mar-16	8014 PINE CUP - I 203154 SUNNY SHORES - C	\$2,097.78 \$3,048.30	נ נ י
Mar-16 Apr-16	8300 FM 1960 EAST - C 19619 GAMBLE OAK - C 8202 SHOREGROVE - C	\$2,444.82 \$3,442.58 \$1,601.23 \$940.57	
May-16 May-16	19726 SWEET FOREST - I 8322 SHOREGROVE - I ATASCA OAKS FV - C	\$716.40 \$2,986.82	A
May-16 Mar-16 May-16	20323 ATASCOCITA SHORES - C 20003 PINEHURST PLACE - C 21222 ATASCOCITA PINES - C	\$3,146.90 \$8,421.19 \$1,603.25	A A A
Jun-16 Jul-16	8202 ARROW COVE - C 8015 SEVENTEENTH GREEN - C	\$5,925.15 \$2,039.37 \$7,138.91	s c
Jul-16 Jul-16	19623 AUTUMN CREEK - C 8722 SUMMIT PINES - I 19511 NEHOC - I 7807 CHERRY PLACE CT - I 7815 LAKE MIST COURT - I	\$664.23 \$1,042.55 \$2,037.52	
May-16 Jul-16	7815 LAKE MIST COURT - I 19507 AUTUMN CREEK - C	\$2,037.52 \$6,193.83 \$2,703.02 \$3,782.50	0
Sep-16	19507 AUTUMN CREEK - C 20347 ACAPULCO COVE - C 7707 PINE CUP - I 8906 SHOREVIEW - I	\$1,962.85 \$2,270.74	
Sep-16 Oct-16	8319 SHOREVIEW - I 8523 PINES PLACE - C 19619 AUTUMN CREEK - I	\$1,115.74 \$3,078.73 \$1,015.41 \$1,997.90	0
Oct-16	8115 PINE GREEN - C 20103 MAGNOLIA BEND - C 8322 SHOREGROVE - I	\$1,997.90 \$3,567.03 \$2,416.66	D J J
Nov-16	8122 TWELFTH FAIRWAY - C 20018 PINEHURST PLACE - C 6725 ATASCOCITA ROAD - C 8010 TWELFTH FAIRWAY - C	\$2,382.16 \$969.47 \$3,655.78	ل ل ا.
		\$3,400.30 \$2,748.21 \$1,653.26	J
Nov-16	20015 MAGNOLIA BEND - I 6626 FM 1960 EAST - C 8111 PINE GREEN - C	\$3,515.75 \$2,094.02	F
Dec-16	7910 SEVENTEENTH GREEN - C 20331 ACAPULCO COVE - C 20342 ALLEGRO SHORES - C	\$4,720.61 \$4,653.77 \$4,723.76	N N N
Dec-16	20342 ALLEGRO SHORES - C 7514 PINEHURST TRAIL - C 8406 ATASCOCITA LAKE WAY - C 7501 FM 1960 EAST - C	\$4,723.76 \$2,468.99 \$2,094.11 \$23,597.73	F
Jan-17 Feb-17	20006 LUCIA - I 20266 IVY POINT - C 8102 TWELFTH FAIRWAY - C	\$2,046.02 \$2,705.39 \$735.54	4 4 N
Mar-17 Mar-17	8319 LAUREL LEAF - C 20010 FAWN HOLLOW - C 8739 PINES PLACE - C	\$4,390.59 \$2,341.45 \$6,007.08	N N N
Apr-17 Apr-17 May 17	19926 EIGHTEENTH FAIRWAY - I 19510 SUNCOVE -C 8619 PINES PLACE - C	\$2,120.55 \$2,603.08 \$2,353.85	N N N
May-17 May-17	20335 ACAPULCO COVE - I 8323 LAUREL LEAF - C	\$2,286.13 \$3,258.79	N J
Jun-17	7815 MAGNOLIA COVE CT 8750 FM 1960 E 8811 PINE SHORES DR	\$2,803.37 \$913.13 \$768.65	Ă
lun-17	20411 SPOONWOOD DR 8735 PINES PLACE DR - C 7411 FM 1960 E	\$2,153.64 \$3,545.23 \$1,692.04	A A A
Jul-17 Jul-17 Jul-17	20323 SUNNY SHORES - I REPAIRED 7 COMMERCIAL METERS REPAIRED 5 COMMERCIAL METERS	\$1,118.25 \$2,794.00 \$577.50	A
May-17	MATERIALS FOR 16 VALVES	\$17,811.55 \$11,438.22 \$999.10	s
	7915 DEATON - I 8018 PINE CUP DR 20310 Arrow Cove Dr 8323 REBAWOOD - C	\$955.98 \$1,036.75 \$10,216.71	0
Sec. 17	8026 SEVENTEENTH GREEN - I 7807 CHERRY PLACE CT - C 8930 SHORE VIEW - C 8723 PINES PLACE - C	\$2,266.92 \$9,872.10 \$1,493.69	
Oct-17	8030 TWELFTH FAIRWAY - C	\$2,539.85 \$3,143.95	D
Oct-17	20422 WOODSONG - C 19611 PINE ECHO - C 20510 PERRYOAK - C	\$1,668.37 \$7,316.28 \$1,507.52	F
Oct-17	8300 FM 1960 METER 8610 TIMBER VIEW - C 8410 BUNKER BEND - C	\$9,362.10 \$2,079.00 \$2,578.62	F
Nov-17	20430 PERRYOAK-C	\$8,210.09 \$2,139.33 \$748.31	N N
Dec-17 Dec-17	ATASCA OAKS - HYDRANT ATASCA OAKS/KINGS PARKWAY - HYDR/ 8423 REBAWOOD - C 20419 ATASCOCITA SHORES	\$3,731.55 \$4,573.32 \$2,359.29	4 4 N
000-17	20419 ATAGOOSTA SHOKES	92,308.28	N
			N J
			j
			և և ․
			A A A
			A
	TOTAL	\$384,808.40	

Jan-18	8010 REBAWOOD - C
	ATASCA OAKS HYDRANT 20015 LEGEND OAKS - C
Jan-18 Feb-18	20015 LEGEND DAKS - C 8726 TIMBER VIEW - C 8118 PINE GREEN - C 8603 SUMMIT PINES - C 8338 ATASCOCITA LAKE WAY - C
Feb-18 Mar-18	8603 SUMMIT PINES - C 8338 ATASCOCITA LAKE WAY - C
Apr-18	8214 SHOREGROVE - C
Apr-18 Apr-18	20503 ATASCOCITA SHORES - C 8019 REBAWOOD - C 8331 LAUREL LEAF - C
Apr-18 Apr-18	8331 LAUREL LEAF - C 19918 EIGHTEENTH FAIRWAY - C
Apr-18 Apr-18	20419 SPOONWOOD - C 7814 TWELFTH FAIRWAY - C
May-18 May-18	8014 PINE CUP - C 19520 PINEHURST TRAIL - C
May-18 May-18	ATASCA OAKS;FM 1960-C 20502 RIVERSIDE PINES - I
Jun-18 Jun-18	8331 LAUREL LEAF - C 20415 SPOONWOOD - C 20415 SPOONWOOD - C 8014 PBIE CUTY - C 8014 PBIE CUTY - C 91520 PNEHURST TRAL - C 4752C AUKS - M 980-C 20502 RIVERSIDE PINES - I 2007 PINEHURST DEND - I 8211 LAUKE SHORE VILLA - I 8211 LAUKE SHORE VILLA - I 9276 à TLSOOTT & SHORES - I
Jun-18 Jun-18	8710 FM 1960 20263 ATASCOCITA SHORES - I 8735 PINES PLACE - I 8736 PINES PLACE - C 8750 FM 1960 E 20019 SWEETGUM FOREST - I 2720 PM/EC PLACE - C
Jun-18 Jun-18	8735 PINES PLACE - I 8734 PINES PLACE - C
Jun-18 Aug-18	8750 FM 1960 E 20019 SWEETGUM FOREST - I
Jul-18 Aug-18	8739 PINES PLACE - C 8731 PINES PLACE - C
Aug-18 Aug-18	20228 SUNNY SHORES - C 20607 ATASCOCITA SHORES - C
Aug-18 Aug-18	ATASCOCITA SHORES
Aug-18 Aug-18	20016 SWEETGUM FOREST - 1 8737 PHUES PLACE - C 8731 PHUES PLACE - C 8731 PHUES PLACE - C 8731 PHUES PLACE - C 7805 PHUE GREEN - C 7806 PHUE GREEN - C 8306 BLUNKER BEND - C 8306 BLUNKER BEND - C 8305 BLUNKER BEND - C 8310 FLEGEN ONGE - C 8422 AMBER COVE - C 8419 REBAWOOD - C 8439 AREBER COVE - C 8403 ARESE - C 8403 MARCE - C 8404 MARCE - C 8405 MAR
Sep-18	8222 AMBER COVE - C
Oct-18	8519 REBAWOOD - C
Oct-18 Sep-18	20320 ATSCOCITA SHORES - C 8203 AMBER COVE - C
Jan-19	20323 ALLEGRO SHORES - C 8954 SHIREVIEW - C
Jan-19	20526 PERRYOAK - C 20014 EITHGEENTH FAIRWAY - C
Jan-19 Dec-18	20515 RIVERSIDE PINES - C 18918 TOWN CENTER - C
Feb-19 Feb-19	8523 ATSCOCITA LAKE - I 6909 ATASCOCITA RD - I
Mar-19 Mar-19	8203 AMBER COVE - C 2023 ALLEGR SHORES - C 8954 SHREVIEW - C 8954 SHREVIEW - C 2001 ETHINGENTH F AIRWAY - C 2001 ETHINGENTH F AIRWAY - C 2001 ETHINGENTH F AC 1891 TOYIN CENTER - C 8523 ATSCOCTA LAKE - I 8510 PHES PLACE - C 8510 PHES PLACE - C 1991 ATASCA CANS - C
Mar-19 Mar-19	18915 ATASCA OAKS - C 7806 BEAVER LAKE - C
Mar-19 Apr-19	19511 SHOREVIEW - I 19915 ATASCA OAKS - C 7806 BEAVER LAKE - C 8247 MAGNOLIA GLEN - I 8343 ATASCOCITA LAKE WAY - I KINGS PARKWAY;FM 1960 9292 ACADUS COCITA LAKE WAY - I
Apr-19 May-19	KINGS PARKWAY;FM 1960 8303 ACAPULCO COVE - I
May-19 May-19	8303 ACAPULCO COVE - I 8346 ATASCOCITA LAKE WAY - C DISTRICT AREA - METER TESTING
Jun-19 Jun-19	20007 EIGHTEENTH FAIRWAY - I 7211 ATASCOCITA ROAD - I
Jun-19 Jun-19	6603 ATASCOCITA ROAD - I 8307 LAUREL LEAF - I
Jul-19 Jul-19	7525 FM 1960 - I 8419 PINE SHORES - C
Jul-19 Aug-19	KINGS PARKWAY FV - C 8502 FM 1960 - C
Aug-19 Aug-19	8300 FM 1960 - C 8742 TIMBER VIEW - C
Aug-19 Aug-19	8514 PINES PLACE - C 20111 EIGHTEENTH FAIRWAY - I
Aug-19 Sep-19	5019 35/21ENTH GREEN - C 2007 EIGHTEGHT FAIRWAY - I 7211 ATASCOCITA ROAD - I 6603 ATASCOCITA ROAD - I 8307 LAUREL LEAF - I 8307 LAUREL LEAF - I 8307 LAUREL 1000 - I 8419 PINE SHORES - C 8502 FM 1980 - C 8502 FM 1980 - C 8504 TM 1980 - C 8514 PINES PLACE - C 8514 PINES PLACE - C 9303 PINES PLACE - C 19703 SWEETGUM FOREST - I 2003 WID50 - I 8003 PINES PLACE - C
Oct-19 Oct-19	19703 SWEETGUM FOREST - I 20403 WOODSONG - I
Oct-19 Oct-19	8026 TWEFLTH FAIRWAY - C 20700 ATASCOCITA SHORES - I
Oct-19 Oct-19	20403 WOODSONG - 1 8026 TWEFLTH FAIRWAY - C 20700 ATASCOCITA SHORES - 1 SUNNY SHORES - C 20230 ATASCOCITA LAKE - C 20230 ATASCOCITA LAKE - C
Oct-19	PINE ECHO - C
Oct-19 Nov-19	PINES PLACE - C 7011 FM 1960 - C 20266 IVY POINT - C
Dec-19	20123 SUNN Y SHORES - C
Dec-19 Dec-19	20123 SUNN Y SHORES - C 19514 SANDY SHORE - C 20914 ATASCOCITA POINT - C
Jan-20 Jan-20	8423 ATSCOCITA LAKE WAY - C 20415 WOODSONG - I
Jan-20 Jan-20	19314 SANDY SHORE - C 2014 ATTASCORTA POINT - C 4/23 ATSCOCITA POINT - C 4/23 ATSCOCITA LAKE WAY - C 2015 WOODSSONG - 1 3318 BUNKER BEND - C 37303 KINGS RIVER - C 7503 KINGS RIVER - C 7503 KINGS RIVER - C 2014 PERRYOK - 1 2014 PERRYOK - 1
Jan-20 Jan-20 Mar 20	7702 PINEHURST SHADOW - C
Feb-20	8247 MMGNOLDA GLEN - 1 20514 PERRYOAK - 1 8015 SEVENTEENTH GREEN - C 19503 ATASCOCITA SHORES - 1 19907 PINEHURST TRAIL - 1 20220 ATASCOCITA SHORES - C
Feb-20 Mar-20	19503 ATASCOCITA SHORES - I 19907 PINEHI IRST TRAIL - I
Mar-20 Mar-20	20220 ATASCOCITA SHORES - C 8503 PINES PLACE - c
Feb-20	20226 ATASCOCITS SHORES - C 20507 FOREST STREAM - I
Apr-20	19623 HURSTWOOD - I
Apr-20 May-20	8114 PINE GREEN - c 8502 PINES PLACE - I 7811 TAMARRON COURT - C
May-20 May-20	7811 TAMARKON COURT - C 19510 SWEETGUM FOREST - C 20410 PERRYOAK - I 8707 PINES PLACE - I
May-20 May-20	8707 PINES PLACE - I 20119 ATASCOCITA SHORES - I 1 NOBLE RUN - I
Max/20	8407 PINE SHORES . C
May-20 Jun-20	20080 SUNNY SHORES - C 7821 FM 1960 E - C
Jul-20 Aug-20	20246 ATASCOCITA LAKE - C 19710 SWEET FOREST - I
Aug-20	20406 DAWN MIST - I 21102 ATASCOCITA PINES - C 20510 RIVERSIDE PINES - C
Aug-20	20510 RIVERSIDE PINES - C 8007 TWELFTH FAIRWAY - C 19298 W LAKE HOUSTON - I
Sep-20 Sep-20	20510 PERRYOAK - C 20338 ATASCOCITA SHORES - C FM 1960 20518 FOREST STREAM - C
Oct-20	20518 FOREST STREAM - C 8338 BUNKER BEND - I 19818 SWEETGUM FOREST - C
Oct-20 Oct-20	8003 SEVENTEENTH GREEN - C 8002 TWELFTH FAIRWAY - I
Oct-20	8300 FM 1960 - C FM 1960 8311 ATASCOCITA LAKE - I
Nov-20 Dec-20	8311 ATASCOCITA LAKE - I 20319 SPOONDWOOD - I
000 10	
Jan-21 Feb-21	20110 ATASCOCITA LAKE - I 18918 TOWN CENTER - C
Jan-21 Feb-21 Feb-21 Feb-21	20110 AT ASCOCIT A LARE - 1 18918 TOWN CENTER - C 8722 TIMBER VIEW - C 8019 SEVENTEENTH GREEN - C
Jan-21 Feb-21 Feb-21 Feb-21 Feb-21 Mar-21	8311 A1 ASCOCITA LAKE - I 20319 SPCONDWOOD - I 20110 ATASCOCITA LAKE - I 18918 TOWN CENTER - C 8722 TIMBER VIEW - C 8019 SEVENTEENTH GREEN - C 7806 MAGNOLIA COVE - I 7805 KM 1990 E - C
Mar-21 Mar-21 Mar-21	7625 FM 1960 E - C 8411 FM 1960 - C 7710 LAGO VISTA - I
Mar-21 Mar-21 Mar-21 Mar-21 Mar-21 Mar-21	7005 MINGNOLDE - C 7710 LAGO VISTA - I 8215 MI960 - C 7710 LAGO VISTA - I 8215 AMBER COVE - C 19240 W LAKE HOUSTON
Mar-21 Mar-21 Mar-21 Mar-21 Mar-21 Mar-21	7005 MINGNOLDE - C 7710 LAGO VISTA - I 8215 MI960 - C 7710 LAGO VISTA - I 8215 AMBER COVE - C 19240 W LAKE HOUSTON
Mar-21 Mar-21 Mar-21 Mar-21 Mar-21 Mar-21	7005 MINGNOLDE - C 7710 LAGO VISTA - I 8215 MI960 - C 7710 LAGO VISTA - I 8215 AMBER COVE - C 19240 W LAKE HOUSTON
Mar-21 Mar-21 Mar-21 Mar-21 Mar-21 Apr-21 May-21 May-21 May-21 May-21 May-21 May-21 May-21	7625 FM 1960 E - C 7710 LAGO VISTA - I 2815 AMBER COVE - C 19240 W. LAKE HOUSTON 19241 W. LAKE HOUSTON 19211 W. LAKE HOUSTON 7301 LAKE MIST - C 7411 FM 1960
Mar-21 Mar-21 Mar-21 Mar-21 Mar-21 Apr-21 May-21 May-21 May-21 May-21 May-21 May-21 May-21	7625 FM 1960 E - C 7710 LAGO VISTA - I 2815 AMBER COVE - C 19240 W. LAKE HOUSTON 19241 W. LAKE HOUSTON 19211 W. LAKE HOUSTON 7301 LAKE MIST - C 7411 FM 1960
Mar-21 Mar-21 Mar-21 Mar-21 Mar-21 Apr-21 May-21 May-21 May-21 May-21 May-21 May-21 May-21	7625 FM 1960 E - C 7710 LAGO VISTA - I 2815 AMBER COVE - C 19240 W. LAKE HOUSTON 19241 W. LAKE HOUSTON 19211 W. LAKE HOUSTON 7301 LAKE MIST - C 7411 FM 1960
Mar-21 Mar-21 Mar-21 Mar-21 Mar-21 Apr-21 May-21 May-21 May-21 May-21 May-21 May-21 May-21	7625 FM 1960 E - C 7710 LAGO VISTA - I 2815 AMBER COVE - C 19240 W. LAKE HOUSTON 19241 W. LAKE HOUSTON 19211 W. LAKE HOUSTON 7301 LAKE MIST - C 7411 FM 1960
Mar-21 Mar-21 Mar-21 Mar-21 Mar-21 Mar-21 May-21 May-21 May-21 May-21 Jun-21 Jun-21 Jun-21 Jun-21 Jun-21 Jun-21 Jun-21 Jun-21	7:265 FP (1960) E - C 7:262 FP (1960) C 7:710 LAGO VISTA - I 28215 AMBER COVE - C 19240 W LAKE HOUSTON 7:214 FM 1960 7:417 FM 1960 7:410 FM 1960
Mar-21 Mar-21 Mar-21 Mar-21 Mar-21 Mar-21 May-21 May-21 May-21 May-21 Jun-21 Jun-21 Jun-21 Jun-21 Jun-21 Jun-21	7#25 FM 1960 E - C 7#25 FM 1960 C 7#10 LAGO VISTA - I 2815 AMBER COUVE - C 19240 W LAKE HOUSTON 7910 LAGO VISTA - I 19240 W LAKE HOUSTON 7910 LAGO VISTA - I 19241 W LAKE HOUSTON 790 FM 1960 7417 FM 1960 741
Mar-21 Mar-21 Mar-21 Mar-21 Mar-21 May-21 May-21 May-21 May-21 Jui-21 Jui-21 Jui-21 Jui-21 Jui-21 Jui-21 Jui-21 Jui-21 Jui-21 Jui-21 Jui-21 Jui-21 Jui-21 Jui-21 Jui-21	7/25 F PM 1990 E - C 7/25 F PM 1990 E - C 7/10 LAGO VISTA - I 2815 AMBER COVE - C 19240 W LAKE HOUSTON 7/21 F M 1980 7/10 LAGO VISTA - I 7/10 LAGO VISTA - I 7/10 LAGO VISTA - I 7/10 F M 1980 7/11 LAKE MGIST - C 7/21 F M 1980 7/21 F M 1980 7/21 LAKE MGIST - C 7/21 LAKE MGIST - C 7/22 F M 1980 7/23 F M 1980 7/23 F M 1980 7/24 F M 1980 7/25 F M 1980 7/26 F M 1980 7/28 F M 1980 7/28 F M 1980 7/29 F M 1980 - C 7/20 F M 1980 - PANDA EXPRESS FM 1980 - PANDA EXPRESS FM 1980 - PANDA EXPRESS FM 1980 - 2594541 2214 A ATASCOUTA LAKE - 1
Mar-21 Mar-21 Mar-21 Mar-21 Mar-21 May-21 May-21 May-21 May-21 Jui-21 Jui-21 Jui-21 Jui-21 Jui-21 Jui-21 Jui-21 Jui-21 Jui-21 Jui-21 Jui-21 Jui-21 Jui-21 Jui-21 Jui-21	7/25 F PM 1990 E - C 7/25 F PM 1990 E - C 7/10 LAGO VISTA - I 2815 AMBER COVE - C 19240 W LAKE HOUSTON 7/10 LAGO VISTA - I 7/10 LAGO VISTA - C 7/11 LAVE MIST - C 7/12 LAT H080 7/12 LAT H080 7/12 LAGO VISTA - C 7/12 LAGO VISTA - C 7/13 LAGO VISTA - C 7/14 LAGO VISTA - C 7/15 LAGO VISTA - C 7/16 LAGO VISTA - C 7/18 LAGO VISTA - C 7/19 LAGO VISTA -
Mar-21 Mar-21 Mar-21 Mar-21 Mar-21 May-21 May-21 May-21 May-21 Jui-21 Jui-21 Jui-21 Jui-21 Jui-21 Jui-21 Jui-21 Jui-21 Jui-21 Jui-21 Jui-21 Jui-21 Jui-21 Jui-21 Jui-21	7#25 FM 1960 E - C 7#25 FM 1960 C 7#10 LAGO VISTA - I 2815 AMBER COUVE - C 19240 W LAKE HOUSTON 7810 EMBOR 7810 FM 1960 7817 FM 1960 <t< td=""></t<>
Mar-21 Mar-21 Mar-21 Mar-21 Mar-21 May-21 May-21 May-21 May-21 Jui-21 Jui-21 Jui-21 Jui-21 Jui-21 Jui-21 Jui-21 Jui-21 Jui-21 Jui-21 Jui-21 Jui-21 Jui-21 Jui-21 Jui-21	7/25 F PM 1990 E - C 7/25 F PM 1990 E - C 7/10 LAGO VISTA - I 2815 AMBER COVE - C 19240 W LAKE HOUSTON 7/10 LAGO VISTA - I 7/10 LAGO VISTA - C 7/11 LAVE MIST - C 7/12 LAT H080 7/12 LAT H080 7/12 LAGO VISTA - C 7/12 LAGO VISTA - C 7/13 LAGO VISTA - C 7/14 LAGO VISTA - C 7/15 LAGO VISTA - C 7/16 LAGO VISTA - C 7/18 LAGO VISTA - C 7/19 LAGO VISTA -
Mar-21 Mar-21 Mar-21 Mar-21 Mar-21 May-21 May-21 May-21 May-21 Jui-21 Jui-21 Jui-21 Jui-21 Jui-21 Jui-21 Jui-21 Jui-21 Jui-21 Jui-21 Jui-21 Jui-21 Jui-21 Jui-21 Jui-21	7/25 F PM 1990 E - C 7/25 F PM 1990 E - C 7/10 LAGO VISTA - I 2815 AMBER COVE - C 19240 W LAKE HOUSTON 7/10 LAGO VISTA - I 7/10 LAGO VISTA - C 7/11 LAVE MIST - C 7/12 LAT H080 7/12 LAT H080 7/12 LAGO VISTA - C 7/12 LAGO VISTA - C 7/13 LAGO VISTA - C 7/14 LAGO VISTA - C 7/15 LAGO VISTA - C 7/16 LAGO VISTA - C 7/18 LAGO VISTA - C 7/19 LAGO VISTA -

S. 0666.96
 S. 0650.33
 S. 34.445.75
 S. 2010.52
 S. 2010.52

\$1,548,431.27

HARRIS COUNTY MUNICIPAL UTILITY DISTRICT NO. 132 HISTORICAL MAJOR MAINTENANCE SUMMARY Expenses \$2000 and Over

	WATER PLANT #1	
DATE	DESCRIPTION	COST
Jul-15 REPLA Jun-15 INSTAL Nov-15 REPAIF Sep-16 CLEAN Sep-16 REPAIF Aug-17 CLEAN Sep-17 CLEAN Aug-17 REPLA Sep-17 REPLA	LED WELL LOANER MOTOR KED WELL 1 CED 12° CHECK VALVE GST 1 KED ATS ED THE GST ED GST AND HPT CED BP CONTACTS & WP2 CED WELL MOTOR	\$975.87 \$600.49 \$1,320.23 \$53,488.64 \$15,892.56 \$4,949.32 \$4,770.49 \$6,234.49 \$6,923.54 \$42,445.70
Jun-18 CLEAN Aug-18 REPLA Dec-18 REPLA Jan-19 REPAIF Jun-19 REPAIF Jun-19 REPLA Jul-19 INSTAL Aug-19 REPLA Oct-19 CALIBR May-20 REPAIF	CED AIR COMPRESSOR BELT CED SOFT START EED WELL MOTOR RED WELL MOTOR CED BLEACH PUMP CED SOLL FROM BLEACH PUMP CED SOLL FROM BLEACH LEAK ATTE PLC R BP 4 G GENERATOR EXHAUST	\$3,054.39 \$5,101,70 \$2,257.20 \$10,621.02 \$29,801.20 \$2,400.00 \$2,400.00 \$2,400.00 \$2,400.00 \$2,453.95 \$2,878.74 \$17,385.50 \$3,755.30 \$9,026.56
TOTAL		\$261,942.23

	LIFT STATION #1	
REPAIR DATE	DESCRIPTION	COST
Apr-16 DERAGG	ED LIFT PUMPS	\$2,080.8
Jul-16 CLEANE	D LIFT STATION	\$28,429.56
Jun-16 PURCHA		\$85,987.5
	ED BREAKERS AND OVERLOADS	\$6,292.4
	D LIFT STATION AFTER HURRICANE	\$9,682.8
Sep-17 REPLACE		\$2,133.5
Oct-18 CLEANE	D LIFT STATION	\$5,459.65
Oct-18 INSTALLI	ED CONTROL PANEL EXHAUST FAN	\$2,303.94
Nov-18 REPAIRE	DRAILS	\$2,661.12
Nov-18 INSTALLI	ED SOFT START	\$2,792.44
Jan-19 REPAIRE	D LIFT PUMP 2	\$17,500.57
Apr-19 REPAIRE	D LP 1	\$18,168.4
May-19 CLEANED	D GREASE FROM LIFT STATION	\$25,808.13
Aug-19 REMOVE	RAGS FROM LP3	\$1,278.65
Aug-19 CLEANE	D GREASE FROM LIFT STATION	\$13,191.49
	ED LP3 CONTACTS	\$1,722.83
Dec-19 REPAIRE	D LP2 CHECK VALVE	\$2,761.3
	NAL LS CLEANING	\$6,068.09
	SED/INSTALLED MIXERS	\$22,241.9
Aug-20 REPAIRE		\$24,109.3
	ED RENTAL GENERATOR	\$10,441.8
Nov-20 CLEANE		\$8,764.3
Jan-21 CLEANE		\$10,369.0
Apr-21 GENERA		\$15,552.9
May-21 GENERA		\$8,023.4
Jun-21 GENERA		\$3,285.3
Mar-21 GENERA		\$8,023.4
	ED NEW VFD LP 3	\$5,473.6
Jul-21 CLEANEI		\$9,270.7
Aug-21 GENERA		\$8,023.4
	D AND REPAIRED GUIDE RAILS	\$2,750.0
Sep-21 GENERA	TOR RENTAL	\$4,217.9
TOTAL		\$337,111.7

	WATER PLANT #2	
REPAIR		
DATE	DESCRIPTION	COST
Aug-15 REPI Oct-15 REP/ Feb-16 REP/ Nov-15 REPI Dec-16 REP/ Feb-17 REIN Sep-17 VAC May-18 PUCI May-18 REPI	ACED BOOSTER PUMP 2 BREAKER ACED WELL MOTOR AIRED WELL METER AIRED BOOSTER PUMP MOTOR 1 ACED GENERATOR TRANSFER SWITCH AIRED BP MOTOR 3 STALLED BP MOTOR 1 TORED AND CLEANED GST HASED CONTROL TRANSFORMER ACED BOOSTER PUMP 3 STARTER ACED BP MOTOR 1	\$5,696.21 \$3,631.57 \$3,995.07 \$4,790.72
Sep-18 REP/ Nov-18 REP/ Feb-19 PUR/ Jun-19 GLE/ Jul-19 INST Feb-20 REP/ Mar-20 INST Mar-20 REP/	AIR BP2 LACED 12" GATE VALVE CHASED AIR RELEASE VALVE	\$5,041.69 \$3,749.19 \$2,490.40 \$4,950.00 \$2,400.00 \$2,400.00 \$3,462.13 \$2,964.07 \$3,365.61 \$2,066.60
тоти	AL.	\$117,739.78

REPAIR	LIFT STATION #2	
DATE	DESCRIPTION	COST
Jun-18 Jun-18 Sep-18	REPLACED ATS REPLACED LP3 CLEANED LIFT STATION REPLACED GENERATOR CLEANED LIFT STATION TOTAL	\$5,081.63 \$12,164.02 \$2,246.24 \$37,950.00 \$2,020.88 \$57,441.89
[LIFT STATION #3	
REPAIR	EIFT STATION #5	
DATE	DESCRIPTION	COST
Nov-15	REPAIRED LP1	\$5,357.65
	REPLACED ATS	\$5,081.63
	REPLACED GENERATOR	\$37,950.00
Jan-19	REPLACED FLOODED EQUIPMENT	\$8,500.00

\$56,889.28

TOTAL

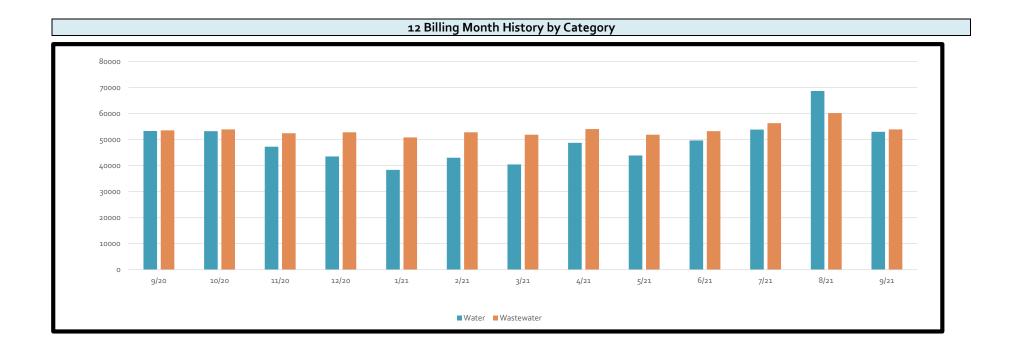
PAIR	WATER LINE REPAIRS		Jan-18 8010 REBAWOOD - C Jan-18 20015 LEGEND OAKS - C	\$3,66 \$1,31
ATE	ADDRESS	COST	Feb-18 8118 PINE GREEN - C Feb-18 8603 SUMMIT PINES - C	\$3,10 \$2,01
an-15 8627 I	PINES PLACE - C	\$4,328.75		\$2,01
	ATASCOCITA PLACE - I ECHO;PINE SHORES - C	\$2,135.64 \$4,643.85	Jan-18 8726 TIMBER VIEW - C Mar-18 8338 ATASCOCITA LAKE WAY - C Apr-18 8214 SHOREGROVE - C	\$4,43 \$8,80
un-15 KING	S RIVER;ATASCOCITA SHORES - I	\$2,467.00	Apr-18 8019 REBAWOOD - C	\$0,00 \$2,93
un-15 7603 i	AKE MIST - C	\$57,350.34	Apr-18 20419 SPOONWOOD - C	\$3,14
	: PERRYOAK - C MAGNOLIA GLEN - I	\$3,480.62 \$2,861.71	Apr-18 7814 TWELFTH FAIRWAY - C May-18 8014 PINE CUP - C	\$4,22 \$3,54
un-15 20315	ARROW COVE - C	\$3,915.68	May-18 19520 PINEHURST TRAIL - C	\$6,33
	ECHO;PINE SHORES - I ATASCOCITA SHORES - C	\$3,967.68 \$6,434.08	May-18 ATASCA OAKS;FM 1960-C Mar-18 8731 PINES PLACE - C	\$3,15 \$3,43
	ATASCOCITA SHOKES - C NED AND OPERATED VALVES ATASCOCITA LAKE WAY - C	\$10,293.06	Jun-18 20007 PINEHURST BEND - I	\$2,16
lar-15 8406 /	ATASCOCITA LAKE WAY - C	\$2,491.30	Jun-18 8710 FM 1960	\$4,68
	DEATON - C HURST FOREST - C	\$2,727.43 \$4,325.73	Apr-18 20503 ATASCOCITA SHORES - C Aug-18 20019 SWEETGUM FOREST - I	\$6,43 \$3,45
	SUNNY SHORES - C	\$3,199.05	JUI-16 6739 PINES PLACE - C	\$7,77
	ATASCOCITA LAKE BUNKER BEND - C	\$1,366.75 \$7,911.10	Aug-18 20228 SUNNY SHORES - C Aug-18 7806 PINE GREEN - C	\$4,67 \$2,12
ct-15 20543	ATASCOCITA SHORES - C	\$3,394.63	Aug-18 ATASCOCITA SHORES	\$12,70
		\$3,747.85	Aug-18 8306 BUNKER BEND - C	\$2,26
	ATASCOCITA SHORES - C SPOONWOOD - C	\$3,661.83 \$11,368.97	Aug-18 20015 LEGEN OAKS - C Sep-18 8222 AMBER COVE - C	\$2,57 \$4,29
	AUREL LEAF - C	\$3,068.52	Sep-18 20327 ACAPULCO COVE - C	\$4,86
	FM 1960 EAST ATASCOCITA SHORES	\$5,442.06 \$9,045.70	Sep-18 8203 AMBER COVE - C Oct-18 8519 REBAWOOD - C	\$3,18 \$4,58
		\$12,269.95	Oct-18 20330 ATASCOCITA SHORES - I	\$5,14
	SUNNY SHORES - C	\$2,556.33	Oct-18 20320 ATSCOCITA SHORES - C	\$5,65
	AUTUMN CREEK - C AUTUMN CREEK - C	\$5,227.53 \$2,661.06	Jan-19 8954 SHIREVIEW - C Jan-19 20526 PERRYOAK - C	\$3,13 \$4,30
ov-15 20006	LEGEND OAK - C	\$4,049.35	Jan-19 20014 EITHGEENTH FAIRWAY - C	\$4,67
	ALLEGRO SHORES - C	\$4,935.76	Dec-18 18918 TOWN CENTER - C	\$8,33
	EIGHTEENTH FAIRWAY - I ATASCOCITA SHORES - I	\$6,256.40 \$4,903.00	Mar-19 19511 SHOREVIEW - I Mar-19 7806 BEAVER LAKE - C	\$2,34 \$3,39
an-16 8007 \$	SEVENTEENTH GREEN - I	\$2,083.81	Jan-19 20515 RIVERSIDE PINES - C	\$2,19
	PINE SHORES - I RIVERSIDE PINES - C	\$2,102.09 \$6.046.17	Mar-19 8510 PINES PLACE - C Apr-19 8343 ATASCOCITA LAKE WAY - I	\$2,93 \$5,77
	HURST FOREST - C	\$4,834.19	Apr-19 KINGS PARKWAY;FM 1960	\$3,74
	EIGHTEENTH FAIRWAY - I	\$3,280.48	May-19 8303 ACAPULCO COVE - I	\$2,78
	SWEETGUM FOREST - C PINE CUP - I	\$2,225.98 \$2,097.78	May-19 8346 ATASCOCITA LAKE WAY - C May-19 DISTRICT AREA - METER TESTING	\$4,36 \$12,1
ec-15 8300 l	FM 1960 EAST - C	\$2,444.82	Jun-19 7711 PINE CUP -C	\$3,31
	SEVENTEENTH GREEN - C GAMBLE OAK - C	\$2,936.31 \$3,442.58	Jun-19 8019 SEVENTEENTH GREEN - C Jun-19 20007 EIGHTEENTH FAIRWAY - I	\$8,02 \$2,74
	A SUNNY SHORES - C	\$3,048.30	Jun-19 8307 LAUREL LEAF - I	\$2,8
		\$2,986.82	Jul-19 7525 FM 1960 - I	\$2,83
	ATASCOCITA SHORES - C PINEHURST PLACE - C	\$3,146.90 \$8,421.19	Jul-19 8419 PINE SHORES - C Jul-19 KINGS PARKWAY FV - C	\$5,08 \$2,64
in-16 8202 /	ARROW COVE - C	\$5,925.15	Aug-19 8742 TIMBER VIEW - C	\$10,64
	CHERRY PLACE CT - I LAKE MIST COURT - I	\$2,037.52 \$6,193.83	Sep-19 8603 PINES PLACE - C Aug-19 8514 PINES PLACE - C	\$5,17 \$4,29
	SEVENTEENTH GREEN - C	\$2,039.37	Oct-19 8026 TWEFLTH FAIRWAY - C Oct-19 SUNNY SHORES - C	\$4,16
	AUTUMN CREEK - C	\$7,138.91	Oct-19 SUNNY SHORES - C	\$2,47
	AUTUMN CREEK - C ACAPULCO COVE - C	\$2,703.02 \$3,782.50	Oct-19 PINE ECHO - C Oct-19 PINES PLACE - C	\$2,89 \$27,05
ep-16 8523 I	PINES PLACE - C	\$3,078.73	Nov-19 7011 FM 1960 - C	\$8,82
	MAGNOLIA BEND - C ATASCOCITA ROAD - C	\$3,567.03 \$3,655.78	Dec-19 19514 SANDY SHORE - C Dec-19 20914 ATASCOCITA POINT - C	\$3,34 \$4,93
	TWELFTH FAIRWAY - C	\$3,400.30	Dec-19 20123 SUNN Y SHORES - C	\$4,08
	PINE GREEN - C	\$2,094.02	Jan-20 8423 ATSCOCITA LAKE WAY - C	\$3,49
	SWEETGUM FOREST - C FM 1960 EAST - C	\$2,748.21 \$3,515.75	Jan-20 20415 WOODSONG - I Jan-20 8727 PINES PLACE - I	\$2,3 \$4.0
ec-16 7910 \$	SEVENTEENTH GREEN - C	\$4,720.61	Jan-20 7503 KINGS RIVER - C	\$3,4
	ACAPULCO COVE - C ALLEGRO SHORES - C	\$4,653.77 \$4,723.76	Jan-20 7702 PINEHURST SHADOW - C Feb-20 8015 SEVENTEENTH GREEN - C	\$5,2 ⁻ \$8,89
	FM 1960 EAST - C	\$23,597.73	Feb-20 19503 ATASCOCITA SHORES - I	\$3,74
eb-17 20006	LUCIA - I LAUREL LEAF - C	\$2,046.02 \$4,390.59	Jan-20 8318 BUNKER BEND - C Dec-19 20266 IVY POINT - C	\$3,83 \$3,24
	IVY POINT - C	\$2,705.39	Jan-20 8727 PINES PLACE - C	\$5,0
ar-17 20010	FAWN HOLLOW - C	\$2,341.45	Mar-20 20220 ATASCOCITA SHORES - C	\$2,8
	PINES PLACE - C SUNCOVE -C	\$6,007.08 \$2,603.08	Mar-20 8503 PINES PLACE - c Apr-20 8114 PINE GREEN - c	\$3,2 \$3,4
	ACAPULCO COVE - I	\$2,286.13	May-20 7811 TAMARRON COURT - C	\$8,8
	AUREL LEAF - C	\$3,258.79	May-20 19510 SWEETGUM FOREST - C	\$3,3
	Magnolia Cove Ct PINES PLACE DR - C	\$2,803.37 \$3,545.23	May-20 8707 PINES PLACE - I May-20 20119 ATASCOCITA SHORES - I	\$2,1 \$3,7
in-17 20411	Spoonwood Dr	\$2,153.64	May-20 20080 SUNNY SHORES - C	\$3,0
	IRED 7 COMMERCIAL METERS RIALS FOR 16 VALVES	\$2,794.00 \$17,811.55	Jul-20 20246 ATASCOCITA LAKE - C Aug-20 19710 SWEET FOREST - I	\$3,0 \$3,2
ul-17 INSTA	LLED INTERCONNECT VALVE	\$11,438.22	Aug-20 21102 ATASCOCITA PINES - C	\$3,04
	PINE ECHO DR ALLED 16-INCH VALVE 7351 FM 1960	\$3,661.53 \$8,627.16	Aug-20 20510 RIVERSIDE PINES - C Aug-20 8007 TWELFTH FAIRWAY - C	\$2,2 \$3,8
	ALLED 16-INCH INSTA-VALVE 72151 FM 1960	\$37,291.88	Aug-20 19298 W LAKE HOUSTON - I	\$3,3
	LLED 2' IRR SHORT TAP AND METER	\$3,000.00	Aug-20 20510 PERRYOAK - C	\$6,8
	REBAWOOD - C SEVENTEENTH GREEN - I	\$10,216.71 \$2,266.92	Sep-20 20338 ATASCOCITA SHORES - C Sep-20 FM 1960	\$9,3 \$5,2
p-17 7807 (CHERRY PLACE CT - C	\$9,872.10	Sep-20 20518 FOREST STREAM - C	\$9,8
	PINES PLACE - C PINE ECHO - C	\$2,353.85 \$7,316.28	Sep-20 8338 BUNKER BEND - I Oct-20 19818 SWEETGUM FOREST - C	\$2,2 \$4,1
	FM 1960 METER	\$9,362.10	Oct-20 8003 SEVENTEENTH GREEN - C	\$4,4
ct-17 8610	TIMBER VIEW - C	\$2,079.00	Oct-20 8002 TWELFTH FAIRWAY - I	\$2,49
	BUNKER BEND - C TWELFTH FAIRWAY - C	\$2,578.62 \$3,143.95	Oct-20 8300 FM 1960 - C Oct-20 FM 1960	\$2,29 \$18,98
v-17 20430	PERRYOAK-C	\$8,210.09	Nov-20 8311 ATASCOCITA LAKE - I	\$3,49
	REBAWOOD - C PINES PLACE - C	\$4,573.32 \$2,539.85	Dec-20 20319 SPOONWOOD - I Jan-21 20110 ATASCOCITA LAKE - I	\$2,9 [,] \$2,99
	ATASCOCITA SHORES	\$2,359.29	Feb-21 8722 TIMBER VIEW - C	\$4,49
		l	Mar-21 7625 FM 1960 E - I	\$3,10
		l	Mar-21 7710 LAGO VISTA - I Mar-21 8215 AMBER COVE - C	\$3,42 \$4,6
		l	Mar-21 19240 W LAKE HOUSTON	\$2,83
		l	Apr-21 7214 FM 1960	\$6,55 \$15.7
			Apr-21 FM 1960 Feb-21 8019 SEVENTEENTH GREEN - C	\$15,72 \$5,71
		l	May-21 19211 W LAKE HOUSTON	\$10,23
			May-21 7501 FM 1960 Jul-21 7711 LAGO VISTA - C	\$4,34 \$3,85
			Aug-21 20214 ATASCOCITA LAKE - I	\$3,33
			Aug-21 6924 FM 1960 C Aug-21 6721 FM 1960 - C	\$5,16 \$3,07
			May-21 7811 LAKE MIST - C	\$3,07 \$24,52

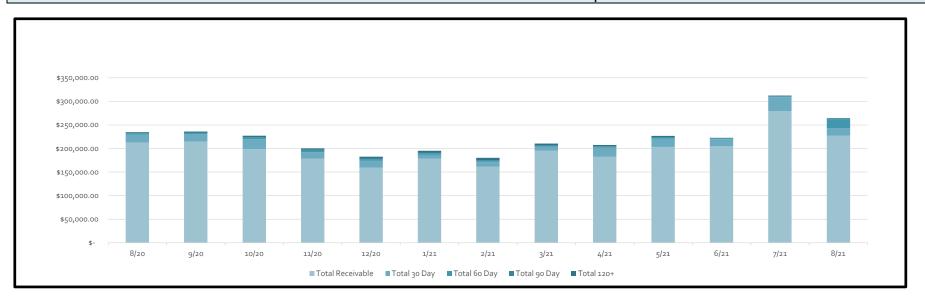
	SEWER LINE REPAIRS	
REPAIR DATE	ADDRESS	COST
DAIL	ADDITEOU	0001
	19703 FAIRWAY ISLAND - C	\$2,860.00
	20019 SWEETGUM FOREST - C	\$4,083.24
	7803 LAKE MIST - C	\$3,085.06
	GOLF COURSE STORM LINE	\$9,459.68
	20314 ALLEGRO SHORES - C	\$5,720.32
	20511 PERRYOAK - C	\$3,025.00
	8307 REBAWOOD - C	\$8,307.75
	8218 AMBER COVE - I	\$2,731.44
	20014 EIGHTEENTH FAIRWAY - C	\$37,580.54
	20014 EIGHTEENTH FAIRWAY - C	\$3,200.86
	LIFT STATION 1 PURCHASED 18" CHECK VALVE	\$2,453.93
	8307 REBAWOOD - I	\$14,522.39 \$3,090.52
	7907 PINE GREEN - I	\$2,223,16
	GIS Survey	\$5,780.00
	GIS Survey	\$7,760.00
	GIS Survey	\$2,760.00
	8314 BUNKER BEND - C	\$3,502.40
	20303 SPOONWOOD - C	\$2,626,80
	19706 FAIRWAY ISLAND - C	\$4.876.66
Mar-17	20303 SPOONWOOD - I	\$2,531.21
Feb-17	8314 BUNKER BEND - C	\$2,750.00
Feb-17	20102 ATASCOCITA SHORES - C	\$2,750.00
	20303 SPOONWOOD - C	\$2,026.20
Aug-17	21219 KINGS RIVER POINT	\$6,100.00
	21219 KINGS RIVER POINT	\$4,535.54
	8318 BUNKER BEND	\$38,222.12
	8731 PINES PLACE	\$9,578.17
	8743 PINES PLACE	\$5,679.03
	SUNNY SHORES	\$7,579.12
	21219 KINGS RIVER POINT	\$8,863.25
	SUNNY SHORES; COUNTRY CLUB	\$59,876.30
Jun-19	COUNTRY CLUB TWELFTH FAIRWAY;FAIRWAY ISLAND DISTRICT AREA - TV STORM LINES 8743 PINES PLACE - SEWER MAIN	\$6,291.90
Aug-18		\$4,988.50
Jul-19	DISTRICT AREA - IV STORM LINES	\$3,834.36
Uct-19	7927 FM 1960 EAST - C	\$68,934.42 \$4,380.77
	8338 BUNKER BEND	\$4,360.77 \$2,735.15
	8006 FM 1960	\$3,698.90
	8415 PINES PLACE	\$4,245.43
	20402 PERRY OAK - I	\$4.371.31
	8730 TIMBER VIEW - I	\$3,310.67
	7625 FM 1960 E - C	\$14,305.99
		•



Billing Summary

Description	Sep-20	Sep-21
Number of Accounts Billed	1941	1926
Avg Water Use for Accounts Billed in gallon	15,738	15,162
Total Billed	\$ 212,759	\$ 206,340
Total Aged Receivables	\$ 5,056	\$ 20,700
Total Receivables	\$ 217,815	\$ 227,040





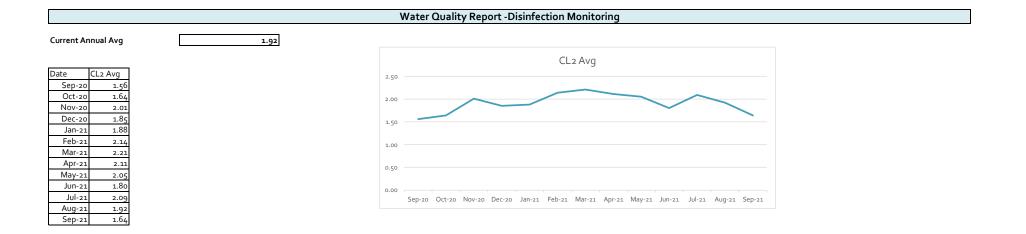
12 Month Accounts Receivable and Collections Report

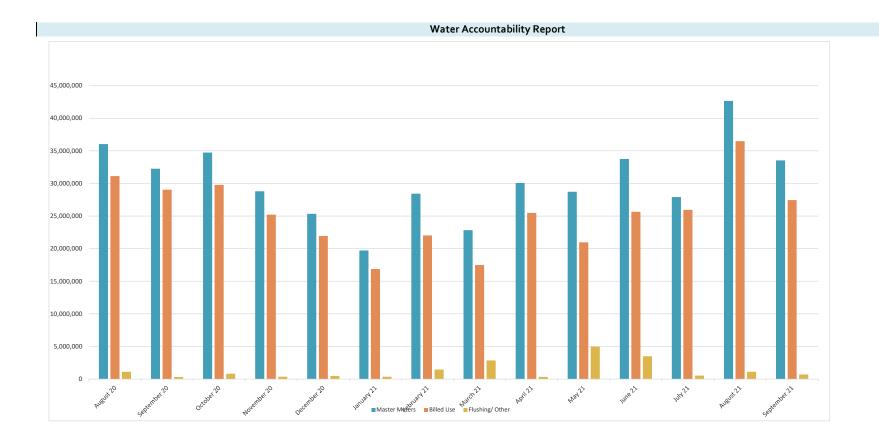
Date	Total Receivable	Total 30 Day	Total 6o Day	Total 90 Day	Total 120+
8/20	\$ 212,759.4	5 \$ 16,326.18	\$ 2,814.70	\$ 667.73	\$ 2,021.19
9/20	\$ 214,451.1	\$ 16,301.68	\$ 2,094.87	\$ 1,081.55	\$ 2,124.34
10/20	\$ 198,506.6	3 \$ 21,431.04	\$ 3,173.50	\$ 1,185.43	\$ 2,693.59
11/20	\$ 178,479.4	\$ 13,591.84	. \$ 3,645.01	\$ 1,621.40	\$ 2,940.67
12/20	\$ 159,072.1	1 \$ 14,742.33	\$ 2,917.17	\$ 2,216.63	\$ 3,496.98
1/21	\$ 178,362.1			\$ 1,448.96	\$ 3,886.01
2/21	\$ 161,052.3	δ \$ 9,511.84	. \$ 2,541.39	\$ 2,078.68	\$ 5,178.28
3/21	\$ 195,018.6	1 \$ 8,321.57	\$ 1,640.85	\$ 1,751.48	\$ 3,551.58
4/21	\$ 182,130.8	\$ 19,828.14	\$ 1,834.91	\$ 671.60	\$ 2,966.88
5/21	\$ 203,480.2	\$ 17,338.39	\$ 2,454.91	\$ 1,234.54	\$ 2,261.96
6/21	\$ 204,555.1	\$ 15,069.71	\$ 1,673.91	\$ 634.49	\$ 803.40
7/21	\$ 279,055.9	3 \$ 29,947.72	\$ 1,240.82	\$ 703.37	\$ 1,293.96
8/21	\$ 227,040.3	ō \$ 16,192.74	. \$ 19,280.12	\$ 531.45	\$ 1,401.04

Board Consideration to Write Off	\$0.00	
Board Consideration Collections	\$314.84	10/14/2021
Board Consideration Collections	\$821.31	9/14/2021
Delinquent Letters Mailed	107	8/31/2021
Delinquent Tags Hung	30	9/22/2021
Disconnects for Non Payment	6	9/28/2021



Water Production and Quality





Month	Read Date	Number of Connections	Calendar Month Pumped	Master Meters	Billed Use	Flushing/ Other	Gal.s Loss (-)	Accounted For %	
Aug-20	8/25/20	1943	38,992,000	36,043,000	31,124,000	1,117,600	3,801,400	89%	
Sep-20	9/25/20	1944	30,690,000	32,264,000	29,052,000	306,000	2,906,000	91%	
Oct-20	10/27/20	1945	33,821,000	34,748,000	29,778,000	829,200	4,140,800	88%	
Nov-20	11/25/20	1946	30,395,000	28,806,000	25,215,000	354,750	3,236,250	89%	
Dec-20	12/29/20	1945	23,429,000	25,328,000	21,950,000	472,500	2,905,500	89%	
Jan-21	1/27/21	1945	20,074,000	19,717,000	16,864,000	358,500	2,494,500	87%	
Feb-21	2/26/21	1945	28,426,000	28,424,000	22,027,000	1,460,500	4,936,500	83%	*Sold 1,041,000 gallons to HC151 during freeze
Mar-21	3/26/21	1946	27,324,000	22,842,000	17,485,000	2,857,500	2,499,500	89%	* 1,600,000 Kroger leak /water received from HC151 - 1,041,000
Apr-21	4/28/21	1947	29,032,000	30,081,000	25,480,000	324,600	4,276,400	86%	
May-21	5/28/21	1947	31,582,000	28,727,000	20,964,000	4,975,275	2,787,725	90%	temp
Jun-21	6/29/21	1947	32,241,000	33,746,000	25,649,000	3,491,500	4,605,500	86%	*2,000,000 for water break at 7811 Lake Mist + 1,000,000 flushed by contra
Jul-21	7/28/21	1947	31,582,000	27,910,000	25,946,000	531,200	1,432,800	95%	
Aug-21	8/30/21	1947	42,426,000	42,668,000	36,488,000	1,105,500	5,074,500	88%	
Sep-21	9/29/21	1945	34,140,000	33,531,000	27,458,000	688,225	5,384,775	84%	

Work Type / Sub Category	Date Complete	WO Number	Address	Task Details	Equipment Costs	Labor Costs	Materials/Other Service Costs	Sales Tax Total	Total Costs	B/C
Maintenance, Lift	Complete	Number			00313	00313		Total		
LS1										—
										└──
General Maintenance & Repairs										
	8/24/2021	2640286	8411 Fm 1960 Rd E	Investigate a Problem at a Lift Station; pump 2 vibrating	\$12.00	\$49.65	\$4.49	\$0.00	\$66.14	N
	8/25/2021	2641535	8411 Fm 1960 Rd E	General Repair or Maintenance of an Asset at a Lift Station; spray weed killer	\$16.00	\$66.20	\$4.49	\$0.00	\$86.69	N
	8/26/2021	2642843	8411 Fm 1960 Rd E	Investigate a Problem at a Lift Station; pump vibration	\$24.00	\$99.30	\$4.49	\$0.00	\$127.79	N
	8/30/2021	2644836	8411 Fm 1960 Rd E	Investigate a Problem at a Lift Station; AD called out for high level, came out and reset alarms. Backwashed pumps and ran them. All pumps running back to normal and water level is back to normal	\$80.00	\$127.31	\$0.00	\$0.00	\$207.31	N
	9/1/2021	2648129	8411 Fm 1960 Rd E	Investigate a Problem at a Lift Station; lift pump vibrating	\$16.00	\$66.20	\$4.49	\$0.00	\$86.69	N
	9/3/2021	2649299	8411 Fm 1960 Rd E	Investigate a Problem at a Lift Station; pumps vibrating	\$20.00	\$82.75	\$0.00	\$0.00	\$102.75	N
	9/14/2021	2657919	8411 Fm 1960 Rd E	Investigate a Problem at a Lift Station; Lift pump vibrating	\$16.00	\$66.20	\$0.00	\$0.00	\$82.20	١
	9/15/2021	2658477	8411 Fm 1960 Rd E	Investigate a Problem at a Lift Station; Lift pump 3 vibrating	\$12.00	\$49.65	\$0.00	\$0.00	\$61.65	١
	9/22/2021	2663659	8411 Fm 1960 Rd E	Investigate a Problem at a Lift Station; Lift pump vibrating	\$16.00	\$66.20	\$0.00	\$0.00	\$82.20	١
	9/27/2021	2667123	8411 Fm 1960 Rd E	Investigate a Problem at a Lift Station; back wash pumps	\$8.00	\$46.44	\$0.00	\$0.00	\$54.44	١
	9/29/2021	2668946	8411 Fm 1960 Rd E	Investigate a Problem at a Lift Station; Autodialer call out wet well level	\$24.00	\$107.58	\$0.00	\$0.00	\$131.58	1
	9/29/2021	2669600	8411 Fm 1960 Rd E	Investigate a Problem at a Lift Station; Autodialer Call Out high level	\$16.00	\$66.20	\$0.00	\$0.00	\$82.20	1
	10/1/2021	2672410	8411 Fm 1960 Rd E	Investigate a Problem at a Lift Station; Autodialer Call Out high wet well	\$48.00	\$206.88	\$0.00	\$0.00	\$254.88	1
	10/2/2021	2673062	8411 Fm 1960 Rd E	Investigate a Problem at a Lift Station; Autodialer Call Out high level	\$32.00	\$198.61	\$0.00	\$0.00	\$230.61	١
				General Maintenance & Repairs Total		\$1,299.17	\$17.96	\$0.00	\$1,657.13	
Maintenance										
	9/9/2021	2619855	8411 Fm 1960 Rd E	Cellular Communications Monthly Service Fee; Sched#: 4673 SchedType: ELEC DateSched: 08/02/21	\$0.00	\$0.00	\$200.00	\$0.00	\$200.00	Ν
	8/5/2021	2623090	8411 Fm 1960 Rd E	General Repair of a Lift Station Asset; HC132-LS1 Dry Well Clean lift pump 1 check valve and repair rails	\$0.00	\$0.00	\$2,750.00	\$0.00	\$2,750.00	1

Work Type / Sub Category	Date Complete	WO Number	Address	Task Details	Equipment Costs	Labor Costs	Materials/Other Service Costs	Sales Tax Total	Total Costs	B/C
	9/7/2021	2652075	8411 Fm 1960 Rd E	General Repair of a Lift Station Asset; check battery charger cord cut by lawn crew for portable genset	\$64.00	\$249.15	\$74.21	\$0.00	\$387.36	N
	9/13/2021	2656290	8411 Fm 1960 Rd E	General Repair of a Lift Station Asset; Generator rental	\$0.00	\$0.00	\$4,217.95	\$0.00	\$4,217.95	N
	9/16/2021	2657523	8411 Fm 1960 Rd E	General Repair of a Lift Station Asset; Clean lift pump 1 check valve	\$0.00	\$0.00	\$1,457.50	\$0.00	\$1,457.50	N
	10/2/2021	2673064	8411 Fm 1960 Rd E	General Repair of a Lift Station Asset; Investigate check valve 1	\$110.00	\$450.21	\$1.26	\$0.00	\$561.47	N
	10/4/2021	2673696	8411 Fm 1960 Rd E	General Repair of a Lift Station Asset; Lift pump 1 check valve	\$220.00	\$534.28	\$6.63	\$0.00	\$760.91	N
				Maintenance Total	\$394.00	\$1,233.64	\$8,707.54	\$0.00	\$10,335.18	
Other Maintenance										
	8/30/2021	2615742	8411 Fm 1960 Rd E	Lift Station Cleanup; Sched#: 7478 SchedType: CSEM DateSched: 08/02/21	\$4,883.20	\$997.08	\$1,394.11	\$0.00	\$7,274.39	N
				Other Maintenance Total	\$4,883.20	\$997.08	\$1,394.11	\$0.00	\$7,274.39	
Predictive Maintenance										
	9/9/2021	2645909	8411 Fm 1960 Rd E	One Month Generator Load Test PM (Mechanical) must verify work type; Sched#: 7308 SchedType: ELEC DateSched: 09/01/21	\$32.00	\$81.48	\$2.62	\$0.00	\$116.10	N
				Predictive Maintenance Total	\$32.00	\$81.48	\$2.62	\$0.00	\$116.10	
Preventative Maintenance										
	8/16/2021	2614798	8411 Fm 1960 Rd E	Six Month Check Valve PM (Mechanical) must verify work type; Sched#: 6285 SchedType: MECH DateSched: 08/02/21	\$220.00	\$644.05	\$12.91	\$0.00	\$876.96	N
	8/31/2021	2615339	8411 Fm 1960 Rd E	Three Month Communication & Alarm System PM (Electrical); Sched#: 1394 SchedType: ELEC DateSched: 08/02/21	\$48.00	\$110.00	\$2.62	\$0.00	\$160.62	N
				Preventative Maintenance Total	\$268.00	\$754.05	\$15.53	\$0.00	\$1,037.58	
				LS1 Total	\$5,917.20	\$4,365.41	\$10,137.77	\$0.00	\$20,420.38	
LS2										
General Maintenance & Repairs										
	9/14/2021	2657430	7603 Kings River Pt	Investigate a Problem at a Lift Station; autodialer call out for power failure	\$8.00	\$33.10	\$0.00	\$0.00	\$41.10	N
				General Maintenance & Repairs Total	\$8.00	\$33.10	\$0.00	\$0.00	\$41.10	
Predictive Maintenance										

Work Type / Sub Category	Date Complete	WO Number	Address	Task Details	Equipment Costs	Labor Costs	Materials/Other Service Costs	Sales Tax Total	Total Costs	B
	9/9/2021	2645910	7603 Kings River Pt	One Month Generator Load Test PM (Mechanical) must verify work type; Sched#: 7309 SchedType: ELEC DateSched: 09/01/21	\$32.00	\$81.48	\$2.62	\$0.00	\$116.10	1
				Predictive Maintenance Total	\$32.00	\$81.48	\$2.62	\$0.00	\$116.10	
Preventative Maintenance										
	8/16/2021	2614799	7603 Kings River Pt	Six Month Check Valve PM (Mechanical) must verify work type; Sched#: 6286 SchedType: MECH DateSched: 08/02/21	\$286.63	\$644.05	\$11.55	\$0.00	\$942.23	
	8/31/2021	2615341	7603 Kings River Pt	Three Month Communication & Alarm System PM (Electrical); Sched#: 1395 SchedType: ELEC DateSched: 08/02/21	\$48.00	\$110.00	\$2.62	\$0.00	\$160.62	
	9/10/2021	2641922	7603 Kings River Pt	Six Month Mechanical Lubrication PM (Mechanical); Sched#: 5353 SchedType: MECH DateSched: 09/01/21	\$288.00	\$1,160.33	\$139.36	\$0.00	\$1,587.69	
				Preventative Maintenance Total	\$622.63	\$1,914.38	\$153.53	\$0.00	\$2,690.54	
				LS2 Total	\$662.63	\$2,028.96	\$156.15	\$0.00	\$2,847.74	
LS3										
General Maintenance & Repairs										
	8/25/2021	2641536	21310 Atascocita Point Dr	Investigate a Problem at a Lift Station; check operation after repairs	\$8.00	\$33.10	\$4.49	\$0.00	\$45.59	
	9/8/2021	2653200	21310 Atascocita Point Dr	Investigate a Problem at a Lift Station; Generator has a low coolant level alarm activated Mason Smith	\$8.00	\$12.73	\$0.00	\$0.00	\$20.73	
	9/13/2021	2656311	21310 Atascocita Point Dr	Meet and/or Assist Consultants or Contractors at a Lift Station; Meet with contractor	\$32.00	\$132.40	\$0.00	\$0.00	\$164.40	
				General Maintenance & Repairs Total	\$48.00	\$178.23	\$4.49	\$0.00	\$230.72	
Maintenance										
	9/9/2021	2653246	21310 Atascocita Point Dr	General Repair of a Lift Station Asset; Generator Investigate low coolant alarm	\$160.00	\$662.14	\$138.88	\$0.00	\$961.02	
				Maintenance Total	\$160.00	\$662.14	\$138.88	\$0.00	\$961.02	
Predictive Maintenance										
Maintellance	9/9/2021	2645911	21310 Atascocita Point Dr	One Month Generator Load Test PM (Mechanical) must verify work type; Sched#: 7310 SchedType: ELEC DateSched: 09/01/21	\$32.00	\$81.48	\$2.62	\$0.00	\$116.10	
		-		Predictive Maintenance Total	\$32.00	\$81.48	\$2.62	\$0.00	\$116.10	⊢

Work Type / Sub Category	Date Complete	WO Number	Address	Task Details	Equipment Costs	Labor Costs	Materials/Other Service Costs	Sales Tax Total	Total Costs	B/0
Preventative Maintenance										
	9/9/2021	2641923	21310 Atascocita Point Dr	Six Month Mechanical Lubrication PM (Mechanical); Sched#: 2442 SchedType: MECH DateSched: 09/01/21	\$160.00	\$662.14	\$90.92	\$0.00	\$913.06	N
				Preventative Maintenance Total	\$160.00	\$662.14	\$90.92	\$0.00	\$913.06	
				LS3 Total				\$0.00	\$2,220.90	
				LS Total	\$6,979.83	\$7,978.36	\$10,530.83	\$0.00	\$25,489.02	
laintenance, Sewer										
Construction Maintenance										
	9/29/2021	2668047	20314 Sunny Shores Dr	Repair, Replace, Adjust, Recondition a Sewer System Asset; Emergency Front easement Repairing a clean out pipe underneath the rug	\$1,755.00	\$2,457.99	\$84.54	\$0.00	\$4,297.53	N
				Construction Maintenance Total	\$1,755.00	\$2,457.99	\$84.54	\$0.00	\$4,297.53	
General Maintenance & Repairs										
	8/27/2021	2643283	20307 Spoonwood Dr	Investigate a Sewer System Problem; Please investigate sewer backup	\$112.00	\$382.19	\$8.98	\$0.00	\$503.17	1
	9/15/2021	2658958	20330 Spoonwood Dr	Investigate a Sewer System Problem; Customer has sewer back up. Issue started yesterday. Plumber is on site and sees pipe is cracked. Pls inv.	\$32.00	\$139.68	\$2.97	\$0.00	\$174.65	N
	9/17/2021	2659871	20335 Spoonwood Dr	Investigate a Sewer System Problem; investigate uncovered manhole	\$8.00	\$23.40	\$2.97	\$0.00	\$34.37	1
	9/27/2021	2665802	HC132 District Area	Cleaning of a Sewer System; Monthly dpart	\$32.00	\$93.58	\$4.49	\$0.00	\$130.07	1
	9/30/2021	2667066	7514 Pinehurst Shadow Dr	Investigate a Sewer System Problem; Investigating a sinkhole at location	\$16.00	\$46.79	\$12.77	\$0.00	\$75.56	1
				General Maintenance & Repairs Total	\$200.00	\$685.64	\$32.18	\$0.00	\$917.82	
Grease Trap Inspections										
	9/2/2021	2626005	HC132 District Area	Monthly Grease Trap Inspections - Commercial; ATASCOCITA COUNTRY CLUB - 1 GT- SEPT	\$24.00	\$114.65	\$0.00	\$0.00	\$138.65	
	9/2/2021	2626006	7920 Fm 1960 E	Monthly Grease Trap Inspections - Commercial; TAI LI - 1 GT- SEPT	\$8.00	\$25.48	\$0.00	\$0.00	\$33.48	1
	9/2/2021	2626012	8110 Fm 1960 E	Monthly Grease Trap Inspections - Commercial; ITALIANOS/ PETER AND LISA SALON/ WAZAVI SUSHI - 3 GT- SEPT	\$8.00	\$25.48	\$0.00	\$0.00	\$33.48	1

Work Type / Sub Category	Date Complete	WO Number	Address	Task Details	Equipment Costs	Labor Costs	Materials/Other Service Costs	Sales Tax Total	Total Costs	B/C
	9/2/2021	2626017	8005 Fm 1960 E	Monthly Grease Trap Inspections - Commercial; WAN FU / BEST DONUTS/ TRAVIS'/ FANTASTIC CUTS/ F&L DESIGN/ NEW ORLEANS SEAFOOD - 5 GT- SEPT	\$12.00	\$38.22	\$0.00	\$0.00	\$50.22	N
	9/2/2021	2626019	7500 Atascocita Rd	Monthly Grease Trap Inspections - Commercial; LOST CAJUN/ SHERRYS CUT CO - 2 GT- SEPT	\$8.00	\$25.48	\$0.00	\$0.00	\$33.48	N
	9/2/2021	2626020	7500 Atascocita Rd	Monthly Grease Trap Inspections - Commercial; ON THE ROX BAR AND GRILL - 1 GT- SEPT	\$4.00	\$12.74	\$0.00	\$0.00	\$16.74	N
	9/2/2021	2626022	7132 Fm 1960 E Bldg A	Monthly Grease Trap Inspections - Commercial; POTBELLYS / CRUMBLE COOKIES- 2 GT-	\$8.00	\$25.48	\$0.00	\$0.00	\$33.48	N
	9/2/2021	2626023	6946 Fm 1960 E	Monthly Grease Trap Inspections - Commercial; PANDA EXPRESS- 1 GT- SEPT	\$4.00	\$12.74	\$0.00	\$0.00	\$16.74	N
	9/2/2021	2626024	6904 Fm 1960 E	Monthly Grease Trap Inspections - Commercial; MCDONALDS - 1 GT- SEPT	\$4.00	\$12.74	\$0.00	\$0.00	\$16.74	N
	9/2/2021	2626025	6944 Fm 1960 E	Monthly Grease Trap Inspections - Commercial; BURGER KING - 1 GT- SEPT	\$4.00	\$12.74	\$0.00	\$0.00	\$16.74	N
	9/2/2021	2626026	6700 Fm 1960 E	Monthly Grease Trap Inspections - Commercial; SONIC - 1 GT- SEPT	\$4.00	\$12.74	\$0.00	\$0.00	\$16.74	Ν
	9/2/2021	2626030	7435 Fm 1960 E	Monthly Grease Trap Inspections - Commercial; EXXON SAND AND GREASE TRAP - 2 GT- SEPT	\$8.00	\$25.48	\$0.00	\$0.00	\$33.48	N
	9/2/2021	2626032	7920 Fm 1960 E	Monthly Grease Trap Inspections - Commercial; LA VILLA MEXICAN REST - 1 GT- SEPT	\$4.00	\$12.74	\$0.00	\$0.00	\$16.74	N
	9/3/2021	2626033	6400 Kingwood Glen Dr	Monthly Grease Trap Inspections - Commercial; OAK FOREST ELEMENTARY SCHOOL - 1 GT- SEPT	\$24.00	\$114.65	\$0.00	\$0.00	\$138.65	N
	9/3/2021	2626035	7417 Fm 1960 E	Monthly Grease Trap Inspections - Commercial; JACK IN THE BOX - 1 GT- SEPT	\$4.00	\$12.74	\$0.00	\$0.00	\$16.74	N
	9/3/2021	2626037	19220 W Lake Houston Pkwy	Monthly Grease Trap Inspections - Commercial; CHICKFILA - 1 GT- SEPT	\$4.00	\$12.74	\$0.00	\$0.00	\$16.74	N
	9/3/2021	2626038	19250 W Lake Houston Pkwy Dom1	Monthly Grease Trap Inspections - Commercial; WING STOP - 1 GT- SEPT	\$8.00	\$25.48	\$0.00	\$0.00	\$33.48	N
	9/3/2021	2626043	19250 W Lake Houston Pkwy Dom1	Monthly Grease Trap Inspections - Commercial; COOKIE CO/ ALLURE NAILS - 2 GT- SEPT	\$8.00	\$25.48	\$0.00	\$0.00	\$33.48	N
	9/3/2021	2626044	19250 W Lake Houston Pkwy Dom1	Monthly Grease Trap Inspections - Commercial; SUSHI - 1 GT- SEPT	\$4.00	\$12.74	\$0.00	\$0.00	\$16.74	N
	9/3/2021	2626046	19250 W Lake Houston Pkwy Dom1	Monthly Grease Trap Inspections - Commercial; KROGER/ PAPA JOHNS - 2 GT- SEPT	\$8.00	\$25.48	\$0.00	\$0.00	\$33.48	N

Work Type / Sub Category	Date Complete	WO Number	Address	Task Details	Equipment Costs	Labor Costs	Materials/Other Service Costs	Sales Tax Total	Total Costs	B/C
	9/3/2021	2626048	19250 W Lake Houston Pkwy Dom1	Monthly Grease Trap Inspections - Commercial; SPORTS CLIPS - 1 GT- SEPT	\$4.00	\$12.74	\$0.00	\$0.00	\$16.74	N
	9/3/2021	2626049	19200 W Lake Houston Pkwy	Monthly Grease Trap Inspections - Commercial; TEXACO - 1 GT- SEPT	\$8.00	\$25.48	\$0.00	\$0.00	\$33.48	N
	9/3/2021	2626053	8750 Fm 1960 E	Monthly Grease Trap Inspections - Commercial; CHEVRON/ MAIN EVENT HAIR SALON - 2 GT- SEPT	\$12.00	\$38.22	\$0.00	\$0.00	\$50.22	N
	9/3/2021	2626055	8740 Fm 1960 E	Monthly Grease Trap Inspections - Commercial; AJ'S CAR WASH - 1 GT- SEPT	\$8.00	\$25.48	\$0.00	\$0.00	\$33.48	N
	9/3/2021	2626059	7405 Fm 1960 E	Monthly Grease Trap Inspections - Commercial; SUBWAY/ TGF HAIR SALON/ FIVE GUYS - 3 GT- SEPT	\$8.00	\$25.48	\$0.00	\$0.00	\$33.48	N
	9/3/2021	2626061	7405 Fm 1960 E	Monthly Grease Trap Inspections - Commercial; HEB STORE DELI - 1 GT- SEPT	\$4.00	\$12.74	\$0.00	\$0.00	\$16.74	N
	9/3/2021	2626062	7405 Fm 1960 E	Monthly Grease Trap Inspections - Commercial; HEB STORE - 1 GT- SEPT	\$4.00	\$12.74	\$0.00	\$0.00	\$16.74	N
	9/3/2021	2626064	6626 Fm 1960 E	Monthly Grease Trap Inspections - Commercial; WALMART/ FAMOUS WOK - 2 GT- SEPT	\$8.00	\$25.48	\$0.00	\$0.00	\$33.48	N
	9/3/2021	2626066	7359 Fm 1960 E	Monthly Grease Trap Inspections - Commercial; CHILIS - 1 GT-	\$8.00	\$25.48	\$0.00	\$0.00	\$33.48	Ν
	9/7/2021	2626067	7351 Fm 1960 E	Monthly Grease Trap Inspections - Commercial; TACO CABANA - 1 GT- SEPT	\$24.00	\$114.65	\$0.00	\$0.00	\$138.65	N
	9/7/2021	2626096	7206 Fm 1960 E	Monthly Grease Trap Inspections - Commercial; WENDYS - 1 GT- SEPT	\$8.00	\$25.48	\$0.00	\$0.00	\$33.48	N
	9/7/2021	2626104	7353 Fm 1960 E	Monthly Grease Trap Inspections - Commercial; IHOP - 1 GT- SEPT	\$8.00	\$25.48	\$0.00	\$0.00	\$33.48	Ν
	9/7/2021	2626108	7625 Fm 1960 E	Monthly Grease Trap Inspections - Commercial; LAKE HOUSTON AUTOMOTIVE - 1 GT- SEPT	\$8.00	\$25.48	\$0.00	\$0.00	\$33.48	N
	9/7/2021	2626112	6300 Fm 1960 E	Monthly Grease Trap Inspections - Commercial; LITTLE CEASARS/ GREAT CLIPS - 2 GT- SEPT	\$8.00	\$25.48	\$0.00	\$0.00	\$33.48	N
	9/7/2021	2626131	8001 Fm 1960 E	Monthly Grease Trap Inspections - Commercial; KWIK KAR LUBE - 1 GT- SEPT	\$8.00	\$25.48	\$0.00	\$0.00	\$33.48	N
	9/7/2021	2626135	18918 Town Center Blvd	Monthly Grease Trap Inspections - Commercial; TIN ROOF BBQ - 1 GT- SEPT	\$8.00	\$25.48	\$0.00	\$0.00	\$33.48	N
	9/7/2021	2626140	7126 Fm 1960 E	Monthly Grease Trap Inspections - Commercial; TACO BELL - 1 GT- SEPT	\$8.00	\$25.48	\$0.00	\$0.00	\$33.48	N

Work Type / Sub Category	Date Complete	WO Number	Address	Task Details	Equipment Costs	Labor Costs	Materials/Other Service Costs	Sales Tax Total	Total Costs	B/C
	9/7/2021	2626142	6400 Fm 1960 E	Monthly Grease Trap Inspections - Commercial; KUBLAI KHAN/ SUPER CUTS/ PIZZA HUT - 3 GT- SEPT	\$8.00	\$25.48	\$0.00	\$0.00	\$33.48	N
	9/7/2021	2626146	6925 Fm 1960 E	Monthly Grease Trap Inspections - Commercial; APPLEBEES - 1 GT- SEPT	\$8.00	\$25.48	\$0.00	\$0.00	\$33.48	N
	9/7/2021	2626150	7069 Fm 1960 E	Monthly Grease Trap Inspections - Commercial; SHOGUN JAPENESE GRILL - 1 GT-SEPT	\$8.00	\$25.48	\$0.00	\$0.00	\$33.48	Ν
	9/7/2021	2626151	6935 Atascocita Rd	Monthly Grease Trap Inspections - Commercial; CHRISTIAN BROTHERS AUTOMOTIVE - 1 GT- SEPT	\$8.00	\$25.48	\$0.00	\$0.00	\$33.48	N
	9/7/2021	2626154	6920 Fm 1960 E	Monthly Grease Trap Inspections - Commercial; DENNY'S - 1 GT- SEPT	\$8.00	\$25.48	\$0.00	\$0.00	\$33.48	Ν
	9/7/2021	2626157	6811 Atascocita Rd	Monthly Grease Trap Inspections - Commercial; GURDYS CAR WASH - 3 GT- SEPT	\$8.00	\$25.48	\$0.00	\$0.00	\$33.48	Ν
	9/7/2021	2626161	7215 Fm 1960 E	Monthly Grease Trap Inspections - Commercial; LUPE TORTILLA - 1 GT- SEPT	\$8.00	\$25.48	\$0.00	\$0.00	\$33.48	N
	9/8/2021	2626165	7501 Fm 1960 E	Monthly Grease Trap Inspections - Commercial; SHELL CAR WASH - 2 GT- SEPT	\$8.00	\$25.48	\$0.00	\$0.00	\$33.48	N
	9/8/2021	2626167	6840 FM 1960 E	Monthly Grease Trap Inspections - Commercial; BUFFALO WILD WINGS - 1 GT- SEPT	\$20.00	\$95.54	\$0.00	\$0.00	\$115.54	N
-	9/8/2021	2626172	7211 Atascocita Rd Irrg	Monthly Grease Trap Inspections - Commercial; SHIPLEYS - 1 GT- SEPT	\$8.00	\$25.48	\$0.00	\$0.00	\$33.48	N
-	9/8/2021	2626178	6931 Fm 1960 E	Monthly Grease Trap Inspections - Commercial; TARGET STORE - 1 GT- SEPT	\$8.00	\$25.48	\$0.00	\$0.00	\$33.48	N
-	9/8/2021	2626179	8010 Fm 1960 E	Monthly Grease Trap Inspections - Commercial; HANDI STOP - 1 GT- SEPT	\$8.00	\$25.48	\$0.00	\$0.00	\$33.48	N
	9/8/2021	2626184	7500 Atascocita Rd	Monthly Grease Trap Inspections - Commercial; ATASCOCITA PLAZA - 1 GT- SEPT	\$4.00	\$12.74	\$0.00	\$0.00	\$16.74	N
-	9/8/2021	2626187	8502 Fm 1960 E	Monthly Grease Trap Inspections - Commercial; CAJUN CRAWFISH - 1 GT- SEPT	\$4.00	\$12.74	\$0.00	\$0.00	\$16.74	N
	9/8/2021	2626189	6713 FM 1960 E	Monthly Grease Trap Inspections - Commercial; DIRTY JUICY BURGER - 1 GT- SEPT	\$8.00	\$25.48	\$0.00	\$0.00	\$33.48	N
	9/3/2021	2646961	8750 Fm 1960 E	Grease Trap Installation & Inspections - Commercial;	\$0.00	\$0.00	\$135.00	\$0.00	\$135.00	Ν
				Grease Trap Inspections Total	\$428.00	\$1,509.65	\$135.00	\$0.00	\$2,072.65	
Other Maintenance						. ,		••••	. ,.	

Work Type / Sub Category	Date Complete	WO Number	Address	Task Details	Equipment Costs	Labor Costs	Materials/Other Service Costs	Sales Tax Total	Total Costs	B/C
	8/27/2021	2643549	20307 Spoonwood Dr	Sewer System Main Line Cleaning; jetting lines	\$848.00	\$358.11	\$20.62	\$0.00	\$1,226.73	N
	9/28/2021	2668974	20314 Sunny Shores Dr	Sewer System Main Line Cleaning; Jet S/S line to clear blockage.	\$938.00	\$343.61	\$20.62	\$0.00	\$1,302.23	N
				Other Maintenance Total	\$1,786.00	\$701.72	\$41.23	\$0.00	\$2,528.95	
Subcontract Services										
	7/28/2021	2615169	HC132 District Area	Purchase Subcontracted Services for Sewer System Asset;	\$0.00	\$0.00	\$2,647.87	\$0.00	\$2,647.87	N
	8/3/2021	2631989	7811 Lake Mist Ct	Purchase Subcontracted Services for Construction; Repair sewer line	\$0.00	\$0.00	\$3,540.96	\$0.00	\$3,540.96	N
				Subcontract Services Total	\$0.00	\$0.00	\$6,188.82	\$0.00	\$6,188.82	ł
				MS Total	\$4,169.00	\$5,355.00	\$6,481.77	\$0.00	\$16,005.77	
Maintenance, Water										
Construction Maintenance										
	7/13/2021	2601713	6300 Fm 1960 E	Repair, Replace, Adjust, Recondition a Water System Asset; 6300 fm 1960 e Read easement EMERGENCY KINGS PARK WAY CROSS STREET	\$460.63	\$651.93	\$36.03	\$0.00	\$1,148.58	Ζ
	7/29/2021	2607633	7359 Fm 1960 E	Repair, Replace, Adjust, Recondition a Water System Asset; Chilis- Replace 2" meter with smart meter and reconnect service line	\$1,046.88	\$2,135.78	\$21,513.01	\$0.00	\$24,695.66	Ν
	8/2/2021	2615939	HC132 District Area	Locate a Water System Asset; PINE ECHO DR 30.00604622209776, - 95.14849780823363, FRONT EASEMENT, NON-EMERGENCY, X-STREET: FM 1960 RD E	\$175.50	\$201.08	\$5.94	\$0.00	\$382.52	Ν
	8/2/2021	2615954	HC132 District Area	Locate a Water System Asset; FRONT EASEMENT, FM 1960 RD E 30.006224490664216, - 95.14863661253888, NON-EMERGENCY, X-STREET: PINE ECHO DR	\$263.25	\$295.52	\$2.97	\$0.00	\$561.74	Z
	8/2/2021	2616001	8750 Fm 1960 E	Repair, Replace, Adjust, Recondition a Water System Asset; FRONT EASEMENT, REALIGN MAIN VALUE, NON-EMERGENCY, X-STREET: ATASCOCITA SHORES DR	\$263.25	\$295.52	\$67.93	\$0.00	\$626.70	Ν

Work Type / Sub Category	Date Complete	WO Number	Address	Task Details	Equipment Costs	Labor Costs	Materials/Other Service Costs	Sales Tax Total	Total Costs	B/C
	8/4/2021	2619058	7126 Fm 1960 E	Locate a Water System Asset; front easement, non emergency, cross street atascocita rd	\$175.50	\$127.45		\$0.00	\$305.92	N
	8/4/2021	2619064	7811 Fm 1960 E	Locate a Water System Asset; front easement, non emergency, cross street dinero dr or westlake houston	\$376.88	\$446.25	\$2.97	\$0.00	\$826.10	N
	8/4/2021	2619068	7206 Fm 1960 E	Locate a Water System Asset; front easement, non emergency, cross street atascocita rd	\$702.00	\$470.18	\$38.72	\$0.00	\$1,210.90	N
	8/2/2021	2620085	8727 Fm 1960 E	Locate a Water System Asset; Locating a valve Front easement Cross st - Atascocita shores	\$706.92	\$1,154.81	\$5.94	\$0.00	\$1,867.67	N
	8/4/2021	2620224	7417 Fm 1960 E	Repair, Replace, Adjust, Recondition a Water System Asset; Jack in the box - Replace 1 1/2" meter with smart meter and reconnect service line	\$111.00	\$433.05	\$7.43	\$0.00	\$551.47	N
	8/4/2021	2622854	7206 Fm 1960 E	Repair, Replace, Adjust, Recondition a Water System Asset; Wendy's Install 2" Badger smart meter	\$263.25	\$171.37	\$543.13	\$0.00	\$977.75	N
	8/4/2021	2622982	8001 Fm 1960 E	Repair, Replace, Adjust, Recondition a Water System Asset; FRONT LEFT EASEMENT, REALIGN MAIN LINE VALVE, EMERGENCY, X-STREET: PINE HARRIS TRL	\$96.00	\$445.24	\$5.94	\$0.00	\$547.18	N
	8/9/2021	2626423	6700 Fm 1960 E	Locate a Water System Asset; Emergency-rear easement, Cross street town center Blvd Locate Valve	\$351.00	\$377.78	\$0.00	\$0.00	\$728.78	N
	8/12/2021	2629276	7353 Fm 1960 E	Locate a Water System Asset; Emergency-locate main valve in front of IHOP	\$251.25	\$206.33	\$6.44	\$0.00	\$464.02	N
	8/12/2021	2629546	7355 Fm 1960 E	Locate a Water System Asset; Locate Main valve	\$335.00	\$275.11	\$10.89	\$0.00	\$621.00	Ν
	8/12/2021	2629604	7359 Fm 1960 E	Repair, Replace, Adjust, Recondition a Water System Asset; Realign Valve stack	\$167.50	\$206.33	\$4.46	\$0.00	\$378.29	N
	8/16/2021	2631106	7021 Atascocita Rd	Repair a Water System Service Line; EMERGENCY*** R SIDE EASEMENT- SERV LINE REPAIR *** X-TOWN CENTER BLVD	\$628.13	\$1,096.55	\$26.38	\$0.00	\$1,751.06	N
	8/16/2021	2631910	7355 Fm 1960 E	Repair, Replace, Adjust, Recondition a Water System Asset; repair main line break, rear easement, emergency, cross street west lake houston	\$438.75	\$485.42	\$0.00	\$0.00	\$924.17	N

Work Type / Sub Category	Date Complete	WO Number	Address	Task Details	Equipment Costs	Labor Costs	Materials/Other Service Costs	Sales Tax Total	Total Costs	B/C
	8/30/2021	2640489	8322 Amber Cove Dr	Repair a Water System Service Line; Non Emergency Front Easement X-street = Acapulco Cove Repairing water short tap line assign Fernando Pena Work order linked = 2636271	\$1,140.75	\$1,227.77	\$202.71	\$0.00	\$2,571.23	N
	9/1/2021	2643469	19311 W Lake Houston Pkwy	Repair a Water System Service Line; FRONT EASEMENT, REPAIR WATER SERVICE LINE, NON EMERGENCY, X-STREET: WILD VOILET DR	\$1,425.22	\$1,832.91	\$36.69	\$0.00	\$3,294.82	N
	9/3/2021	2644710	8011 Rebawood Dr	Repair a Water System Service Line; Repair damaged service line Non emergency Front easement Sunny shores (cross street) Assign to Fernando Peña Uccs	\$438.75	\$472.22	\$1.49	\$0.00	\$912.46	N
	9/22/2021	2653482	7130 Fm 1960 E	Repair a Water System Service Line; gate valve repair rear easement > Cross street is atascocita rd > None emergency	\$230.15	\$673.64	\$116.00	\$0.00	\$1,019.78	N
	9/13/2021	2655459	HC132 District Area	Locate a Water System Asset; NE corner of fm1960@kings parkway Front easement Cross street is atascocita rd None emergency They will be locating a meter box that is buried	\$209.38	\$242.44	\$9.45	\$0.00	\$461.26	N
				Construction Maintenance Total	\$10,256.92	\$13,924.69	\$22,647.44	\$0.00	\$46,829.05	
CSI Inspections										
	9/3/2021	2646960	8750 Fm 1960 E	Customer Service Inspection - Fixture - Commercial; Customer Service Inspection with HC Health Form	\$0.00	\$0.00	\$250.00	\$0.00	\$250.00	N
				CSI Inspections Total	\$0.00	\$0.00	\$250.00	\$0.00	\$250.00	
General Maintenance & Repairs										
	7/16/2021	2604213	Atascocita Shores Dr	AMR Meter Change Out; Replaced amr mtr	\$8.00	\$23.40	\$0.26	\$0.00	\$31.66	Ν
	8/25/2021	2635218	8202 Arrow Cove Ct	Customer Move In - Read Meter, Reconnect or Turn On Service;	\$0.00	\$0.00	\$25.00	\$0.00	\$25.00	Ν
	8/24/2021	2639314	20311 Allegro Shores Ln	Customer Move Out - Read Meter, Disconnect or Turn Off Service;	\$0.00	\$0.00		\$0.00	\$25.00	N
	8/24/2021	2639315	18903 Atasca Oaks Dr	Customer Move Out - Read Meter, Disconnect or Turn Off Service;	\$0.00	\$0.00	\$25.00	\$0.00	\$25.00	Ν

Work Type / Sub Category	Date Complete	WO Number	Address	Task Details	Equipment Costs	Labor Costs	Materials/Other Service Costs	Sales Tax Total	Total Costs	B/C
	8/24/2021	2639885	HC132 District Area	Meet and/or Assist Consultants or Contractors at a Water System; Met with cdcrew to locate leaks in the district area that they had wo for	\$12.00	\$40.38	\$4.49	\$0.00	\$56.87	N
	8/25/2021	2640332	7407 FM 1960 E	Read Meter, Check For Leaks, Customer Requested; please re- read check for accuracy test leave door tag with results.	\$4.00	\$11.70	\$4.49	\$0.00	\$20.19	N
	8/25/2021	2640333	19623 Hurst Wood Dr	Read Meter, Check For Leaks, Customer Requested; check for leak, test accuracy, tag door	\$4.00	\$11.70	\$4.72	\$0.00	\$20.42	N
	8/25/2021	2640343	8235 Shoregrove Dr	Customer Move Out - Read Meter, Disconnect or Turn Off Service;	\$0.00	\$0.00	\$25.00	\$0.00	\$25.00	Ν
	8/25/2021	2640396	8235 Shoregrove Dr	Customer Move In - Read Meter, Reconnect or Turn On Service;	\$0.00	\$0.00	\$25.00	\$0.00	\$25.00	Ν
	8/25/2021	2641052	18903 Atasca Oaks Dr	Customer Move In - Read Meter, Reconnect or Turn On Service;	\$0.00	\$0.00	\$25.00	\$0.00	\$25.00	Ν
	8/25/2021	2641191	19250 W Lake Houston Pkwy Dom1	Investigate Water System Leak; investigated leak, leak on customer side	\$28.00	\$123.59	\$0.00	\$0.00	\$151.59	N
	8/25/2021	2641558	HC132 District Area	Hang Tags in District Area (Delinquent, NSF, customer service notice, boil water notices (active & resend), VWU); Hung tags	\$44.00	\$128.68	\$12.58	\$0.00	\$185.26	N
	8/25/2021	2641559	7910 17th Green Dr	Investigate Water System Leak; Investigated leak on mtr	\$8.00	\$23.40	\$4.85	\$0.00	\$36.25	N
	8/25/2021	2641649	HC132 District Area	Meet and/or Assist Consultants or Contractors at a Water System; Locate valves and met with contractor	\$56.00	\$213.88	\$4.49	\$0.00	\$274.37	N
	8/26/2021	2642888	19619 Gamble Oak Dr	Locate a Water System Asset; Located fire main valve	\$8.00	\$23.40	\$4.49	\$0.00	\$35.89	N
	8/26/2021	2642896	20538 Atascocita Shores Dr	Investigate Water System Leak; Investigated leak on irrigation	\$12.00	\$35.09	\$4.49	\$0.00	\$51.58	N
	8/26/2021	2642899	20538 Atascocita Shores Dr	Replace, Adjust or Reset a Water Meter Box Lid;	\$4.00	\$11.70	\$16.21	\$0.00	\$31.91	N
	8/26/2021	2642900	7715 12th Fairway Ln	Investigate Water System Leak; Investigated leak on drain pipe	\$4.00	\$11.70	\$4.49	\$0.00	\$20.19	N
	8/27/2021	2643005	7927 Fm 1960 E	Investigate Water System Leak; cci contractor crew broke water line	\$40.00	\$116.98	\$4.49	\$0.00	\$161.47	N
	8/27/2021	2643465	19311 W Lake Houston Pkwy	Investigate Water System Leak; met casey to investigate water on road, when i got there saw water mostly likely coming up from service line. due to meters already being off	\$32.00	\$100.40	\$4.49	\$0.00	\$136.89	Ν

Work Type / Sub Category	Date Complete	WO Number	Address	Task Details	Equipment Costs	Labor Costs	Materials/Other Service Costs	Sales Tax Total	Total Costs	B/C
	8/30/2021	2643854	20427 Tamarron Dr	Customer Move Out - Read Meter, Disconnect or Turn Off Service;	\$0.00	\$0.00	\$25.00	\$0.00	\$25.00	N
	8/30/2021	2643855	20031 Atasca Villas Dr	Customer Move Out - Read Meter, Disconnect or Turn Off Service;	\$0.00	\$0.00	\$25.00	\$0.00	\$25.00	Ν
	8/30/2021	2643975	8014 Rebawood Dr	Customer Move In - Read Meter, Reconnect or Turn On Service;	\$0.00	\$0.00	\$25.00	\$0.00	\$25.00	Ν
	8/30/2021	2644260	8122 12th Fairway Ln	Turn Off Water Service-Customer Requested for Repair; turn off water due to leak	\$0.00	\$0.00	\$25.00	\$0.00	\$25.00	N
	8/30/2021	2644477	7514 Pinehurst Shadow Dr	Investigate Water System Leak; leak on yard customer wants to know who side it belongs too	\$8.00	\$26.92	\$4.49	\$0.00	\$39.41	N
	8/30/2021	2644588	20427 Tamarron Dr	Customer Move In - Read Meter, Reconnect or Turn On Service;	\$0.00	\$0.00	\$25.00	\$0.00	\$25.00	N
	8/30/2021	2644613	8011 Rebawood Dr	Investigate Water System Leak; pls investigate leak near meter water leaking in the street	\$8.00	\$26.92	\$4.49	\$0.00	\$39.41	N
	8/30/2021	2644847	HC132 District Area	Meet and/or Assist Consultants or Contractors at a Water System; Went to businesses to tell them they won't have water	\$16.00	\$46.56	\$4.49	\$0.00	\$67.05	N
	8/31/2021	2644895	HC132 District Area	Billing Turn Off Multi-Address WO- See Bulk Accounts tab for list of Addresses;	\$0.00	\$0.00	\$275.00	\$0.00	\$275.00	N
	8/31/2021	2645036	19519 Suncove Ln	Customer Move Out - Read Meter, Disconnect or Turn Off Service;	\$0.00	\$0.00	\$25.00	\$0.00	\$25.00	N
	8/31/2021	2645037	8014 Rebawood Dr	Customer Move Out - Read Meter, Disconnect or Turn Off Service;	\$0.00	\$0.00	\$25.00	\$0.00	\$25.00	N
	8/31/2021	2645128	19519 Suncove Ln	Customer Move In - Read Meter, Reconnect or Turn On Service;	\$0.00	\$0.00	\$25.00	\$0.00	\$25.00	N
	8/30/2021	2645192	8122 12th Fairway Ln	Relocate, Repair, Replace or Recondition Water System Asset; Replaced broken curbstop	\$36.00	\$105.28	\$55.64	\$0.00	\$196.92	N
	8/30/2021	2645193	8122 12th Fairway Ln	Repair, Replace or Adjust a Water Meter Box Assembly; Replaced broken box	\$8.00	\$23.40	\$24.29	\$0.00	\$55.69	N
	8/31/2021	2645304	8306 Rebawood Dr	Investigate Water System Leak; leak at meter box	\$12.00	\$35.09	\$4.49	\$0.00	\$51.58	N
	8/31/2021	2645499	8014 12th Fairway Ln	Investigate Water System Leak; cci to report leak at meter	\$8.00	\$23.40	\$4.72	\$0.00	\$36.12	N
	8/31/2021	2646190	7355 Fm 1960 E	No Water Call, Investigate Problem; cci to report no water	\$4.00	\$11.77	\$0.00	\$0.00	\$15.77	N
	8/31/2021	2646205	19726 Hurst Wood Dr	Turn On Water Service After Disconnect for Non Payment;	\$0.00	\$0.00	\$25.00	\$0.00	\$25.00	N
	8/31/2021	2646272	19702 Pine Cluster Ln	Turn On Water Service After Disconnect for Non Payment; cs email req- kathy martire	\$0.00	\$0.00	\$25.00	\$0.00	\$25.00	N
	8/31/2021	2646297	21103 Atascocita Place Dr	Turn On Water Service After Disconnect for Non Payment; cs email req- ryan hollis	\$0.00	\$0.00	\$25.00	\$0.00	\$25.00	N
	8/31/2021	2646301	20114 Legend Oak Dr	Turn On Water Service After Disconnect for Non Payment;	\$0.00	\$0.00	\$25.00	\$0.00	\$25.00	N

Work Type / Sub Category	Date Complete	WO Number	Address	Task Details	Equipment Costs	Labor Costs	Materials/Other Service Costs	Sales Tax Total	Total Costs	B/C
	8/31/2021	2646412	20326 Sunny Shores Dr	Turn On Water Service-After Hours; cs email req-Please re- connect, after hours \$75. Customer agreed to fee	\$8.00	\$35.09		\$0.00	\$47.58	N
	8/31/2021	2646475	20631 Sunny Shores Dr	Turn On Water Service-After Hours; fee \$75	\$36.00	\$157.93	\$4.49	\$0.00	\$198.42	N
	9/1/2021	2646516	19618 Hurst Wood Dr	Turn On Water Service After Disconnect for Non Payment; reconnect	\$0.00	\$0.00	\$25.00	\$0.00	\$25.00	N
	8/31/2021	2646660	HC132 District Area	Meet and/or Assist Consultants or Contractors at a Water System; Notified the business and homes in the area for water outage on 9-1-21	\$40.00	\$121.09	\$4.49	\$0.00	\$165.58	N
	9/1/2021	2646717	7807 Shelton Shadows Ct	Customer Move Out - Read Meter, Disconnect or Turn Off Service;	\$0.00	\$0.00	\$25.00	\$0.00	\$25.00	N
	9/1/2021	2646718	7811 12th Fairway Ln	Customer Move Out - Read Meter, Disconnect or Turn Off Service;	\$0.00	\$0.00	\$25.00	\$0.00	\$25.00	N
	9/1/2021	2646848	7807 Shelton Shadows Ct	Customer Move In - Read Meter, Reconnect or Turn On Service;	\$0.00	\$0.00	\$25.00	\$0.00	\$25.00	N
	8/31/2021	2646946	HC132 District Area	Meet and/or Assist Consultants or Contractors at a Water System; 7041 fm 1960 Met with contractors over a leak that they made	\$12.00	\$35.09	\$4.49	\$0.00	\$51.58	N
	9/15/2021	2647542	7353 Fm 1960 E Irr 1	Locate a Water System Asset; CHECK FOR COMPLETED REPAIR - MAILED LETTER 07/13/21 - WATTS 800 2391 - FRONT CENTER OF PARKING LOT - FAILED 1 AND 2 SHUT OFF VALVE	\$20.00	\$97.41	\$0.00	\$0.00	\$117.41	Ν
	9/15/2021	2647549	7353 Fm 1960 E Irr 1	Locate a Water System Asset; CHECK FOR COMPLETED REPAIR - MAILED LETTER 07/13/21 - SONIC - FEBCO 765 1" - SERIAL H693884 - METER 53201176 - LEFT SIDE IN GRASS	\$12.00	\$58.45	\$0.00	\$0.00	\$70.45	N
	9/15/2021	2647554	7353 Fm 1960 E Irr 1	Locate a Water System Asset; CHECK FOR COMPLETED REPAIR - MAILED LETTER 07/13/21 - POPEYE'S - FEBCO 765 1" - SERIAL HA98643 - METER 00602796 - RIGHT SIDE IN ISLAND - FAILED #2 SHUT OFF VALVE CRACKED	\$16.00	\$77.93	\$0.00	\$0.00	\$93.93	Ν
	9/2/2021	2647972	8014 Pine Cup Dr	Customer Move Out - Read Meter, Disconnect or Turn Off Service;	\$0.00	\$0.00	\$25.00	\$0.00	\$25.00	N
	9/1/2021	2648166	HC132 District Area	Meet and/or Assist Consultants or Contractors at a Water System; Let people know water will be off at 11 pm per Dylan	\$20.00	\$58.49	\$4.49	\$0.00	\$82.98	N
	8/31/2021	2648593	HC132 District Area	AMR Administrative Duties;	\$0.00	\$85.61	\$0.00	\$0.00	\$85.61	N

Work Type / Sub Category	Date Complete	WO Number	Address	Task Details	Equipment Costs	Labor Costs	Materials/Other Service Costs	Sales Tax Total	Total Costs	B/C
	9/2/2021	2648637	8014 Pine Cup Dr	Customer Move In - Read Meter, Reconnect or Turn On Service;	\$0.00	\$0.00	\$25.00	\$0.00	\$25.00	N
	9/2/2021	2648951	8222 Magnolia Glen Dr	Investigate a Water System Problem; Investigated meter and locked it per Derek and Allen	\$8.00	\$23.40	\$4.72	\$0.00	\$36.12	Ν
	9/2/2021	2648952	8226 Magnolia Glen Dr	Investigate a Water System Problem; Per Derek verified mtr info to be correct	\$4.00	\$11.70	\$4.49	\$0.00	\$20.19	N
	9/2/2021	2648953	HC132 District Area	Flushing of a Water System; Monthly flushing	\$52.00	\$152.08	\$4.49	\$0.00	\$208.57	N
	9/3/2021	2649010	20130 Atascocita Shores Dr	Customer Move Out - Read Meter, Disconnect or Turn Off Service;	\$0.00	\$0.00	\$25.00	\$0.00	\$25.00	N
	9/3/2021	2649038	20130 Atascocita Shores Dr	Customer Move In - Read Meter, Reconnect or Turn On Service;	\$0.00	\$0.00	\$25.00	\$0.00	\$25.00	N
	9/3/2021	2649282	HC132 District Area	Investigate a Water System Problem; Atascocita shores@fm1960 Investigate broken sign	\$4.00	\$11.70	\$1.49	\$0.00	\$17.19	N
	9/3/2021	2649391	8014 Pine Cup Dr	No Water Call, Investigate Problem;	\$4.00	\$11.70	\$0.00	\$0.00	\$15.70	N
	9/3/2021	2649425	HC132 District Area	Investigate Water System Leak; Atascocita shores@fm1960 Investigate leak around mtr	\$12.00	\$35.09	\$0.23	\$0.00	\$47.32	N
	9/16/2021	2649636	HC132 District Area	Flushing of a Water System; monthly flush	\$112.00	\$327.54	\$2.97	\$0.00	\$442.51	N
	9/4/2021	2650081	8230 Magnolia Glen Dr	Investigate a Water System Problem; Nowater on the outside of the home customer states has 2 meters going to his home and insists something must be wrong with the meter on our end	\$12.00	\$60.56	\$0.00	\$0.00	\$72.56	Ν
	9/6/2021	2650334	8722 Pines Place Dr	Turn On Water Service After Disconnect for Non Payment; customer has no water paid a week ago to have services	\$0.00	\$0.00	\$25.00	\$0.00	\$25.00	Ν
	9/8/2021	2651237	19250 W Lake Houston Pkwy Irr 1 @ FM 1960 E	Read Meter, Check For Leaks, Customer Requested;	\$12.00	\$35.09	\$0.00	\$0.00	\$47.09	N
	9/7/2021	2651280	8627 Pines Place Dr	Customer Move Out - Read Meter, Disconnect or Turn Off Service;	\$0.00	\$0.00	\$25.00	\$0.00	\$25.00	N
	9/7/2021	2651281	8207 Amber Cove Dr	Customer Move Out - Read Meter, Disconnect or Turn Off Service;	\$0.00	\$0.00	\$25.00	\$0.00	\$25.00	N
	9/7/2021	2651477	HC132 District Area	Investigate a Water System Problem; Country Club/ Sunny Shores -meter not working 24338626	\$12.00	\$35.09	\$1.49	\$0.00	\$48.58	N
	9/9/2021	2651478	7927 Fm 1960 E	Investigate a Water System Problem; Billing- Buried Meter 60830771	\$8.00	\$23.40	\$1.49	\$0.00	\$32.89	N

Work Type / Sub Category	Date Complete	WO Number	Address	Task Details	Equipment Costs	Labor Costs	Materials/Other Service Costs	Sales Tax Total	Total Costs	B/C
	9/7/2021	2651481	19506 Gamble Oak Dr	Investigate Water System Leak; - CUSTOMER REPORTING WATER FLOWING INTO STREET FROM THE METER BOX	\$40.00	\$201.88	\$0.00	\$0.00	\$241.88	N
	9/7/2021	2651482	20510 Sunny Shores Dr	Investigate a Water System Problem; Billing- Buried meter 200188857	\$16.00	\$46.79	\$2.97	\$0.00	\$65.76	N
	9/7/2021	2651483	20422 Sunny Shores Dr	Investigate a Water System Problem; Billing- Buried meter 20188865	\$4.00	\$11.70	\$1.49	\$0.00	\$17.19	N
	9/7/2021	2651484	20326 Spoonwood Dr	Investigate a Water System Problem; Billing- Buried meter 200189871	\$8.00	\$23.40	\$0.00	\$0.00	\$31.40	N
	9/7/2021	2651485	20322 Spoonwood Dr	Investigate a Water System Problem; Billing- Buried meter 200189870	\$4.00	\$11.70	\$0.00	\$0.00	\$15.70	N
	9/9/2021	2651489	7355 Fm 1960 E FL	Investigate a Water System Problem; Billing - E Fire Line 70084144	\$4.00	\$11.70	\$2.97	\$0.00	\$18.67	N
	9/9/2021	2651490	7819 Fm 1960 E	Investigate a Water System Problem; Billing - Buried meter 60417375	\$4.00	\$11.70	\$1.49	\$0.00	\$17.19	N
	9/8/2021	2651492	8600 FM 1960 DOM	Investigate a Water System Problem; Billing- Gate Locked 00349620	\$4.00	\$11.70	\$1.49	\$0.00	\$17.19	N
	9/8/2021	2651495	8600 FM 1960 IRRG	Investigate a Water System Problem; Billing- Gate Locked 00970791	\$4.00	\$11.70	\$1.49	\$0.00	\$17.19	N
	9/8/2021	2651496	20719 Atascocita Shores Dr	Investigate Water System Leak; Billing - Leak at meter 200820728	\$12.00	\$35.09	\$1.72	\$0.00	\$48.81	N
	9/7/2021	2651498	8319 Laurel Leaf Ln	Investigate Water System Leak; Billing - Leak at meter 200666045	\$8.00	\$23.40	\$0.23	\$0.00	\$31.63	N
	9/8/2021	2651502	7130 Fm 1960 E	Investigate Water System Leak; Billing - Leak at meter 60907798	\$57.83	\$97.17	\$1.49	\$0.00	\$156.49	N
	9/7/2021	2651791	8627 Pines Place Dr	Customer Move In - Read Meter, Reconnect or Turn On Service;	\$0.00	\$0.00	\$25.00	\$0.00	\$25.00	Ν
	9/7/2021	2651830	8502 Fm 1960 E	Meet and/or Assist Consultants or Contractors at a Water System; Met with Charlie	\$16.00	\$46.79	\$0.56	\$0.00	\$63.35	N
	9/7/2021	2651858	8207 Amber Cove Dr	No Water Call, Investigate Problem; customer disconnected in error still living in property	\$4.00	\$11.70	\$0.00	\$0.00	\$15.70	N
	9/8/2021	2651908	8419 Pines Place Dr	Investigate a Water System Problem; Task Details investigate mtr issue	\$16.00	\$61.11	\$0.00	\$0.00	\$77.11	N
	9/7/2021	2652008	8323 Laurel Leaf Ln	Relocate, Repair, Replace or Recondition Water System Asset; Replacing a broken curbstop	\$16.00	\$46.79	\$52.87	\$0.00	\$115.66	N

Work Type / Sub Category	Date Complete	WO Number	Address	Task Details	Equipment Costs	Labor Costs	Materials/Other Service Costs	Sales Tax Total	Total Costs	B/C
	9/7/2021	2652056	18910 Atasca Oaks Dr	Turn On Water Service After Disconnect for Non Payment; reconnect request by Jamie Q	\$0.00	\$0.00	\$25.00	\$0.00	\$25.00	N
	9/7/2021	2652236	HC132 District Area	Meet and/or Assist Consultants or Contractors at a Water System; letting customers know that their water is going to be off tomorrow	\$20.00	\$58.49	\$0.56	\$0.00	\$79.05	N
	9/8/2021	2653161	20715 Atascocita Shores Dr	Relocate, Repair, Replace or Recondition Water System Asset; Replacing a broken curbstop	\$12.00	\$35.09	\$53.86	\$0.00	\$100.95	N
	9/8/2021	2653238	8300 Fm 1960 E	Meet and/or Assist Consultants or Contractors at a Water System; meet with David at Veranda At Lake's to turn off water	\$24.00	\$70.19	\$0.56	\$0.00	\$94.75	N
	9/8/2021	2653586	20502 Riverside Pines Dr	Investigate Water System Leak; investigate leak	\$12.00	\$45.83	\$5.94	\$0.00	\$63.77	N
	9/9/2021	2654316	8300 Fm 1960 E	Investigate a Water System Problem; Checked valves to see if on	\$4.00	\$11.70	\$0.00	\$0.00	\$15.70	N
	9/9/2021	2654373	7819 Fm 1960 E	Repair, Replace or Adjust a Water Meter Box Assembly; Replacing a broken mtr box	\$4.00	\$11.70	\$22.77	\$0.00	\$38.47	N
	9/9/2021	2654612	20543 Atascocita Shores Dr	Customer Move Out - Read Meter, Disconnect or Turn Off Service; cci request disconnect service	\$0.00	\$0.00	\$25.00	\$0.00	\$25.00	N
	9/9/2021	2654866	7126 Fm 1960 E	Meet and/or Assist Consultants or Contractors at a Water System; Let customers know there water is going to be off	\$12.00	\$35.09	\$0.56	\$0.00	\$47.65	N
	9/17/2021	2655483	19515 Autumn Creek Ln	AMR Communication Error; ENDPOINT TAMPER ERROR - RESET ENDPOINT WITH HANDHELD, INVESTIGATE FOR ANY DAMAGES, CONFIRM METER & ENDPOINT #, GET READ	\$4.00	\$11.70	\$0.00	\$0.00	\$15.70	N
	9/10/2021	2655622	20311 Spoonwood Dr	Investigate a Water System Problem; investigate meter	\$8.00	\$23.40	\$0.00	\$0.00	\$31.40	N
	9/10/2021	2655668	19515 Autumn Creek Ln	Investigate a Water System Problem; Investigating mtr	\$12.00	\$35.09	\$0.00	\$0.00	\$47.09	N
	9/13/2021	2656608	19250 W Lake Houston Pkwy Irr 1 @ FM 1960 E	Investigate a Water System Problem; Investigate issues with irr mtr	\$28.00	\$106.94	\$4.46	\$0.00	\$139.40	N
	9/14/2021	2656609	7355 Fm 1960 E	Meet and/or Assist Consultants or Contractors at a Water System; met with lowes manager	\$16.00	\$61.11	\$0.56	\$0.00	\$77.67	N
	9/16/2021	2656932	8626 Timber View Dr	Investigate Water System Leak; customer said plumber checked and found leak on line on city side	\$8.00	\$23.40	\$0.00	\$0.00	\$31.40	N
	9/14/2021	2657298	21103 Atascocita Place Dr	Customer Move Out - Read Meter, Disconnect or Turn Off Service;	\$0.00	\$0.00	\$25.00	\$0.00	\$25.00	N

Work Type / Sub Category	Date Complete	WO Number	Address	Task Details	Equipment Costs	Labor Costs	Materials/Other Service Costs	Sales Tax Total	Total Costs	B/C
	9/15/2021	2658050	HC132 District Area	Check for Zero Usage (Stuck or Broken Meter, Separate WO to Replace) Multi-Address WO - See Bulk Accounts tab for list of Addresses;	\$116.00	\$339.24	\$0.00	\$0.00	\$455.24	N
	9/15/2021	2658483	8419 Pines Place Dr	Investigate a Water System Problem; INVESTIGATE issue with mtr	\$12.00	\$45.83	\$0.00	\$0.00	\$57.83	N
	9/15/2021	2658715	21103 Atascocita Place Dr	Customer Move In - Read Meter, Reconnect or Turn On Service;	\$0.00	\$0.00	\$25.00	\$0.00	\$25.00	N
	9/16/2021	2659060	7811 Magnolia Cove Ct	Read Meter, Check For Leaks, Customer Requested; Check for leak, test accuracy, tag door	\$8.00	\$23.40	\$0.23	\$0.00	\$31.63	N
	9/16/2021	2659078	19615 Fairway Island	Customer Move Out - Read Meter, Disconnect or Turn Off Service;	\$0.00	\$0.00	\$25.00	\$0.00	\$25.00	N
	9/16/2021	2659079	19627 Pinehurst Trail Dr	Customer Move Out - Read Meter, Disconnect or Turn Off Service;	\$0.00	\$0.00	\$25.00	\$0.00	\$25.00	N
	9/16/2021	2659144	19615 Fairway Island	Customer Move In - Read Meter, Reconnect or Turn On Service;	\$0.00	\$0.00	\$25.00	\$0.00	\$25.00	N
	9/16/2021	2659145	19627 Pinehurst Trail Dr	Customer Move In - Read Meter, Reconnect or Turn On Service;	\$0.00	\$0.00	\$25.00	\$0.00	\$25.00	N
	9/16/2021	2659381	20299 Sunny Shores Dr	Investigate a Water System Problem; investigate about claim for damaged lines at this location by us in an excavation	\$16.00	\$61.11	\$0.00	\$0.00	\$77.11	N
	9/20/2021	2659396	20719 Atascocita Shores Dr	Read Meter Only - Misread, High, Low, Reverse - From Billing Department; Read mtr and send photo to Derek	\$4.00	\$11.70	\$2.97	\$0.00	\$18.67	N
	9/16/2021	2659398	20715 Atascocita Shores Dr	Read Meter Only - Misread, High, Low, Reverse - From Billing Department; Read mtr and send photo to Derek	\$4.00	\$11.70	\$1.49	\$0.00	\$17.19	N
	9/20/2021	2659446	7815 Misty Cove Dr	Read Meter Only - Misread, High, Low, Reverse - From Billing Department; Read mtr and send photo to Derek	\$4.00	\$11.70	\$1.49	\$0.00	\$17.19	N
	9/20/2021	2659447	7811 Misty Cove Dr	Read Meter Only - Misread, High, Low, Reverse - From Billing Department; Read mtr and send photo to Derek	\$4.00	\$11.70	\$1.49	\$0.00	\$17.19	N
	9/20/2021	2659449	7819 Misty Cove Dr	Read Meter Only - Misread, High, Low, Reverse - From Billing Department; Read mtr and send photo to Derek	\$4.00	\$11.70	\$1.49	\$0.00	\$17.19	N
	9/20/2021	2659450	21322 Atascocita Place Dr	Read Meter Only - Misread, High, Low, Reverse - From Billing Department; Read mtr and send photo to Derek	\$4.00	\$11.70	\$1.49	\$0.00	\$17.19	N

Work Type / Sub Category	Date Complete	WO Number	Address	Task Details	Equipment Costs	Labor Costs	Materials/Other Service Costs	Sales Tax Total	Total Costs	B/C
	9/16/2021	2659451	21318 Atascocita Place Dr	Read Meter Only - Misread, High, Low, Reverse - From Billing Department; Read mtr and send photo to Derek	\$4.00	\$11.70	\$0.00	\$0.00	\$15.70	N
	9/17/2021	2660458	20311 Spoonwood Dr	AMR Communication Error; Reprogram endpoint	\$4.00	\$11.70	\$0.00	\$0.00	\$15.70	N
	9/20/2021	2662072	19911 Sweetgum Forest Dr	Investigate Water System Leak; Leak at meter	\$28.00	\$122.22	\$0.56	\$0.00	\$150.78	N
	9/21/2021	2662304	20259 Atascocita Shores Dr	Customer Move Out - Read Meter, Disconnect or Turn Off Service;	\$0.00	\$0.00	\$25.00	\$0.00	\$25.00	N
	9/21/2021	2662691	8302 Acapulco Cove Dr	No Water Call, Investigate Problem; cci to report no water	\$8.00	\$23.40	\$4.49	\$0.00	\$35.89	N
	9/21/2021	2662711	20259 Atascocita Shores Dr	Customer Move In - Read Meter, Reconnect or Turn On Service;	\$0.00	\$0.00	\$25.00	\$0.00	\$25.00	N
	9/22/2021	2663242	8123 17th Green Dr	Investigate Water System Leak; Cust reporting water around property would like to make sure if its on their side	\$24.00	\$70.19	\$7.46	\$0.00	\$101.65	N
	9/22/2021	2663258	7525 Fm 1960 E	Investigate Water System Leak; Main water line break	\$96.00	\$419.04	\$4.46	\$0.00	\$519.50	Y
	9/22/2021	2663610	19626 Pinehurst Trail Dr	Investigate Poor Water Quality of a Water System; cs email request for white color water	\$4.00	\$11.70	\$4.49	\$0.00	\$20.19	N
	9/27/2021	2663678	7405 Fm 1960 E	Investigate Poor Water Quality of a Water System; Five Guys cci cloudy water	\$12.00	\$35.09	\$5.98	\$0.00	\$53.07	N
	9/22/2021	2663706	20259 Atascocita Shores Dr	No Water Call, Investigate Problem;	\$4.00	\$11.70	\$0.00	\$0.00	\$15.70	N
	9/24/2021	2663778	7130 Fm 1960 E	Meet and/or Assist Consultants or Contractors at a Water System; Meet with backhoe	\$28.00	\$81.89	\$5.98	\$0.00	\$115.87	N
	9/24/2021	2663832	HC132 District Area	Meet and/or Assist Consultants or Contractors at a Water System; check on list of mtrs to see which ones still need to be completed	\$112.00	\$369.80	\$1.49	\$0.00	\$483.29	N
	9/22/2021	2663979	8123 17th Green Dr	Investigate Water System Leak; customer is stating water is still running down driveway. Customer stated Michael went out there today and advised if keeps running to give him a call. They tried to call him but may have go the wrong number.	\$16.00	\$46.79	\$5.98	\$0.00	\$68.77	Ν
	9/23/2021	2664779	8515 Atascocita Lake Way	Read Meter, Check For Leaks, Customer Requested; reread meter check for leaks and accuracy customer noticing constant increase in bill	\$12.00	\$35.09	\$4.49	\$0.00	\$51.58	N

Work Type / Sub Category	Date Complete	WO Number	Address	Task Details	Equipment Costs	Labor Costs	Materials/Other Service Costs	Sales Tax Total	Total Costs	B/C
	9/27/2021	2664877	HC132 District Area	Hang Tags in District Area (Delinquent, NSF, customer service notice, boil water notices (active & resend), VWU); hang tags	\$40.00	\$116.98	\$6.93	\$0.00	\$163.91	N
	9/23/2021	2665013	7072 FM 1960 E Suite 2	Investigate Water System Leak; water coming from under concrete	\$12.00	\$35.09	\$1.49	\$0.00	\$48.58	N
	9/24/2021	2665454	7821 Fm 1960 E	Customer Move Out - Read Meter, Disconnect or Turn Off Service;	\$0.00	\$0.00	\$25.00	\$0.00	\$25.00	N
	9/24/2021	2665486	7821 Fm 1960 E	Customer Move In - Read Meter, Reconnect or Turn On Service;	\$0.00	\$0.00	\$25.00	\$0.00	\$25.00	N
	9/24/2021	2665611	19300 W Lake Houston Pkwy	Investigate Water System Leak; cci leak behind kroger	\$16.00	\$46.79	\$5.98	\$0.00	\$68.77	N
	9/28/2021	2665851	20314 Sunny Shores Dr	Investigate a Water System Problem; investigate damage meter box and AMR component	\$32.00	\$93.59	\$0.56	\$0.00	\$126.15	N
	9/27/2021	2665879	21010 Kings River Pt	Investigate Water System Leak; cs email request	\$8.00	\$23.40	\$1.49	\$0.00	\$32.89	N
	9/24/2021	2665882	21110 Kings River Pt	Investigate Water System Leak; cs email request - leaking fire hydrants	\$4.00	\$11.70	\$1.49	\$0.00	\$17.19	N
	9/24/2021	2665933	19610 Gamble Oak Dr	Investigate Water System Leak; customer reporting leak at meter	\$8.00	\$23.40	\$5.98	\$0.00	\$37.38	N
	9/24/2021	2666209	19606 Gamble Oak Dr	Investigate a Water System Problem; Please investigate no water.	\$32.00	\$141.25	\$4.49	\$0.00	\$177.74	N
	9/26/2021	2666371	19250 W Lake Houston Pkwy Dom1	Investigate a Water System Problem; cci to report low pressure	\$24.00	\$105.94	\$5.98	\$0.00	\$135.92	N
	9/28/2021	2667955	HC132 District Area	Meet and/or Assist Consultants or Contractors at a Water System; Met with cdcrew to turn on/off water	\$240.00	\$897.11	\$0.00	\$0.00	\$1,137.11	N
	9/29/2021	2668344	20039 Pinehurst Place Dr	No Water Call, Investigate Problem; NOWATER – NO REASON IN IPS	\$12.00	\$52.97	\$0.00	\$0.00	\$64.97	N
	9/28/2021	2668361	8710 FM 1960 E	Flushing of a Water System; Flush line after repair	\$16.00	\$70.63	\$1.49	\$0.00	\$88.12	N
	9/29/2021	2668594	HC132 District Area	Billing Turn Off Multi-Address WO- See Bulk Accounts tab for list of Addresses;	\$0.00	\$0.00	\$150.00	\$0.00	\$150.00	N
	9/29/2021	2668785	8223 Magnolia Glen Dr	Customer Move Out - Read Meter, Disconnect or Turn Off Service;	\$0.00	\$0.00	\$25.00	\$0.00	\$25.00	N
	9/29/2021	2669384	8603 Pines Place Dr	Customer Move Out - Read Meter, Disconnect or Turn Off Service;	\$0.00	\$0.00	\$25.00	\$0.00	\$25.00	N
	9/29/2021	2669385	HC132 District Area	Meet and/or Assist Consultants or Contractors at a Water System; 7810 fm1960 Meet With backhoe to turn off and on water	\$60.00	\$211.27	\$0.56	\$0.00	\$271.83	N
	9/29/2021	2669970	19723 Sweet Forest Ln	Turn On Water Service After Disconnect for Non Payment;	\$0.00	\$0.00	\$25.00	\$0.00	\$25.00	N

Work Type / Sub Category	Date Complete	WO Number	Address	Task Details	Equipment Costs	Labor Costs	Materials/Other Service Costs	Sales Tax Total	Total Costs	B/C
	9/29/2021	2670175	8710 FM 1960 E	Meet and/or Assist Consultants or Contractors at a Water System; assist turning the water back on	\$20.00	\$88.28	\$0.00	\$0.00	\$108.28	N
	9/29/2021	2670180	8710 FM 1960 E	Flushing of a Water System; Flush hydrant after work on main	\$12.00	\$52.97	\$0.00	\$0.00	\$64.97	N
	9/30/2021	2670336	20307 Sunny Shores Dr	Customer Move Out - Read Meter, Disconnect or Turn Off Service;	\$0.00	\$0.00	\$25.00	\$0.00	\$25.00	N
	9/30/2021	2671301	7902 17th Green Dr	Turn On Water Service After Disconnect for Non Payment;	\$0.00	\$0.00	\$25.00	\$0.00	\$25.00	N
	9/30/2021	2671477	7206 Fm 1960 E	Read Meter Only - Misread, High, Low, Reverse - From Billing Department; Read and send photos to Derek	\$4.00	\$11.70	\$1.49	\$0.00	\$17.19	N
	9/30/2021	2671479	7206 Fm 1960 E	Read Meter Only - Misread, High, Low, Reverse - From Billing Department; Read and send photos to Derek	\$4.00	\$11.70	\$1.49	\$0.00	\$17.19	N
	9/30/2021	2671940	6621 Fm 1960 E	Investigate Water System Leak; leak behind the building	\$82.74	\$194.22	\$0.00	\$0.00	\$276.96	N
	10/1/2021	2671970	20419 Perryoak Dr	Investigate Water System Leak; Leak at irrigation line. Customer advise during work being done by district an irrigation line was cut and repair but now its leaking again. Mr. Van turn off the irrigation line off. Please contact customer.	\$8.00	\$23.40	\$0.56	\$0.00	\$31.96	Ν
	10/1/2021	2672221	20611 Sunny Shores Dr	Customer Move Out - Read Meter, Disconnect or Turn Off Service;	\$0.00	\$0.00	\$25.00	\$0.00	\$25.00	N
	9/28/2021	2673117	HC132 District Area	AMR Administrative Duties;	\$0.00	\$71.34	\$0.00	\$0.00	\$71.34	N
	10/4/2021	2673684	19703 Fairway Island Dr	Check for Illegal Usage, If Water is On (Must create a separate "New" Linked WO to remove water meter); If consumption please pull meter. PLEASE PROVIDE RESULTS REGARDLESS OF USAGE OR NOT.	\$16.00	\$46.56	\$0.00	\$0.00	\$62.56	N
	10/4/2021	2673969	20611 Sunny Shores Dr	Customer Move In - Read Meter, Reconnect or Turn On Service;	\$0.00	\$0.00	\$25.00	\$0.00	\$25.00	N
				General Maintenance & Repairs Total	\$2,328.57	\$7,944.21	\$2,124.89	\$0.00	\$12,397.67	
Maintenance										
	8/24/2021	2634653	8515 Pines Place Dr	General Repair of a Water System Asset; repair hydrant	\$220.00	\$542.19		\$0.00	\$789.69	N
	9/3/2021	2649371	HC132 District Area	General Repair of a Water System Asset; west lake Houston at upper lake Repair side nozzle	\$110.00	\$271.10	\$0.00	\$0.00	\$381.10	N

Work Type / Sub Category	Date Complete	WO Number	Address	Task Details	Equipment Costs	Labor Costs	Materials/Other Service Costs	Sales Tax Total	Total Costs	B/0
	9/3/2021	2649373	HC132 District Area	General Repair of a Water System Asset; First hydrant pass upper lake on west lake Houston Repair side nozzle	\$110.00	\$271.10	\$0.00	\$0.00	\$381.10	N
	9/3/2021	2649378	HC132 District Area	General Repair of a Water System Asset; West lake Houston at kings parkway Repair leak on hydrant	\$165.00	\$406.64	\$6.76	\$0.00	\$578.40	N
				Maintenance Total	\$605.00	\$1,491.02	\$34.26	\$0.00	\$2,130.28	
Subcontract Services										
	4/29/2021	2518596	HC132 District Area	Purchase Subcontracted Services for Water System; June	\$0.00	\$0.00	\$1,902.20	\$0.00	\$1,902.20	N
	5/28/2021	2518598	HC132 District Area	Purchase Subcontracted Services for Water System; July	\$0.00	\$0.00	\$1,903.18	\$0.00	\$1,903.18	N
	8/30/2021	2518601	HC132 District Area	Purchase Subcontracted Services for Water System; August	\$0.00	\$0.00	\$1,915.90	\$0.00	\$1,915.90	N
	8/3/2021	2559460	7811 Lake Mist Ct	Purchase Subcontracted Services for Construction; emergency main line repair f/e x street - atascacita point dr	\$0.00	\$0.00	\$15,632.72	\$0.00	\$15,632.72	N
	8/21/2021	2631995	7811 Lake Mist Ct	Purchase Subcontracted Services for Construction; Restoration from main break and sewer line repair	\$0.00	\$0.00	\$23,245.75	\$0.00	\$23,245.75	
				Subcontract Services Total	\$0.00	\$0.00	\$44,599.74	\$0.00	\$44,599.74	
				MW Total	\$13,190.49	\$23,359.93	\$69,656.33	\$0.00	\$106,206.75	
laintenance, Water										
WP1 Administrative										
Services										
	9/28/2021	2672793	8502 Rebawood Dr	Miscellaneous Administrative Duties for a District; Harris County Operating Permits: Material Handling Permit	\$0.00	\$80.45	\$286.00	\$0.00	\$366.45	٢
				Administrative Services Total	\$0.00	\$80.45	\$286.00	\$0.00	\$366.45	
Chemicals										
	8/30/2021	2618139	8502 Rebawood Dr	Purchase Chemicals for Water Plant;	\$0.00	\$0.00	\$3,873.71	\$0.00	\$3,873.71	1
				Chemicals Total	\$0.00	\$0.00	\$3,873.71	\$0.00	\$3,873.71	
General Maintenance & Repairs										
·	8/24/2021	2640287	8502 Rebawood Dr	Meet and/or Assist Consultants or Contractors at a Water Plant; meet state sampler (third coast)	\$16.00	\$66.20	\$4.49	\$0.00	\$86.69	1
	8/25/2021	2641541	8502 Rebawood Dr	Investigate a Problem at a Water Plant; autodialer call out low gst	\$48.00	\$297.91	\$4.49	\$0.00	\$350.40	١
	8/26/2021	2642844	8502 Rebawood Dr	Meet and/or Assist Consultants or Contractors at a Water Plant; meet	\$8.00	\$33.10	\$4.49	\$0.00	\$45.59	١

Work Type / Sub Category	Date Complete	WO Number	Address	Task Details	Equipment Costs	Labor Costs	Materials/Other Service Costs	Sales Tax Total	Total Costs	B/C
	8/30/2021	2644839	8502 Rebawood Dr	Investigate a Problem at a Water Plant; drip oiler clogged	\$12.00	\$49.65		\$0.00	\$66.14	N
	8/31/2021	2646941	8502 Rebawood Dr	Meet and/or Assist Consultants or Contractors at a Water Plant; meet Centerpoint	\$16.00	\$66.20	\$4.49	\$0.00	\$86.69	N
	9/7/2021	2651741	8502 Rebawood Dr	Cleaning at a Water Plant; general cleaning	\$20.00	\$82.75	\$0.00	\$0.00	\$102.75	N
	9/7/2021	2651820	8502 Rebawood Dr	Investigate a Problem at a Water Plant; Locate source of leaks	\$20.00	\$82.75	\$0.00	\$0.00	\$102.75	Ν
	9/13/2021	2656470	8502 Rebawood Dr	Investigate a Problem at a Water Plant; autodialer call out generator running	\$16.00	\$66.20	\$0.00	\$0.00	\$82.20	N
	9/14/2021	2657953	8502 Rebawood Dr	Investigate a Problem at a Water Plant; Control panel in alarm	\$12.00	\$74.48	\$0.00	\$0.00	\$86.48	N
	9/15/2021	2658537	8502 Rebawood Dr	Investigate a Problem at a Water Plant; No runtime on plant	\$12.00	\$49.65	\$0.00	\$0.00	\$61.65	N
	9/22/2021	2663815	8502 Rebawood Dr	Cleaning at a Water Plant; Remove trash and debris	\$8.00	\$33.10	\$0.00	\$0.00	\$41.10	N
	9/23/2021	2665006	8502 Rebawood Dr	Investigate a Problem at a Water Plant; alarm on well controls	\$16.00	\$66.20	\$1.49	\$0.00	\$83.69	N
	9/26/2021	2666413	8502 Rebawood Dr	Investigate a Problem at a Water Plant; Low run time on well	\$20.00	\$124.13	\$0.00	\$0.00	\$144.13	N
	9/29/2021	2668931	8502 Rebawood Dr	Investigate a Problem at a Water Plant; Autodialer Call Out low GST	\$36.00	\$223.43	\$0.00	\$0.00	\$259.43	N
	9/29/2021	2669373	8502 Rebawood Dr	Investigate a Problem at a Water Plant; Investigate autodialer call out	\$28.00	\$115.85	\$0.00	\$0.00	\$143.85	N
	9/30/2021	2670607	8502 Rebawood Dr	Investigate a Problem at a Water Plant; Autodialer Call Out low gst	\$32.00	\$140.68	\$0.00	\$0.00	\$172.68	N
				General Maintenance & Repairs Total	\$320.00	\$1,572.28	\$23.94	\$0.00	\$1,916.22	
Maintenance										
	9/9/2021	2653787	8502 Rebawood Dr	General Repair of a Water Plant Asset; Fix leaks on HPT3	\$110.00	\$300.13	\$17.95	\$0.00	\$428.08	N
	9/9/2021	2653788	8502 Rebawood Dr	General Repair of a Water Plant Asset; Fix leak on BP4	\$110.00	\$300.13	\$1.26	\$0.00	\$411.39	N
				Maintenance Total	\$220.00	\$600.26	\$19.21	\$0.00	\$839.47	
Predictive Maintenance										
	8/30/2021	2615346	8502 Rebawood Dr	One Month Generator Load Test PM (Mechanical) must verify work type; Sched#: 7311 SchedType: ELEC DateSched: 08/02/21	\$48.00	\$110.00	\$2.62	\$0.00	\$160.62	N
	9/9/2021	2645912	8502 Rebawood Dr	One Month Generator Load Test PM (Mechanical) must verify work type; Sched#: 7311 SchedType: ELEC DateSched: 09/01/21	\$48.00	\$122.22	\$2.62	\$0.00	\$172.84	N
				Predictive Maintenance Total	\$96.00	\$232.22	\$5.24	\$0.00	\$333.46	
Preventative Maintenance										
	5/4/2021	2506651	8502 Rebawood Dr	Annual Chemical Feed System PM (Chlorination) must verify work type; Sched#: 3291 SchedType: CHLR DateSched: 04/01/21	\$128.00	\$501.68	\$814.88	\$0.00	\$1,444.56	N

Work Type / Sub Category	Date Complete	WO Number	Address	Task Details	Equipment Costs	Labor Costs	Materials/Other Service Costs	Sales Tax Total	Total Costs	B/C
	8/31/2021	2615345	8502 Rebawood Dr	Three Month Communication & Alarm System PM (Electrical); Sched#: 1397 SchedType: ELEC DateSched: 08/02/21	\$64.00	\$146.66	\$2.62	\$0.00	\$213.28	N
	9/14/2021	2641924	8502 Rebawood Dr	Six Month Mechanical Lubrication PM (Mechanical); Sched#: 4938 SchedType: MECH DateSched: 09/01/21	\$256.00	\$996.38	\$221.17	\$0.00	\$1,473.55	Ν
				Preventative Maintenance Total	\$448.00	\$1,644.72	\$1,038.67	\$0.00	\$3,131.39	
				WP1 Total	\$1,084.00	\$4,129.93	\$5,246.76	\$0.00	\$10,460.69	
WP2										
Administrative Services										
	9/28/2021	2672795	19441 W Lake Houston Pkwy	Miscellaneous Administrative Duties for a District; Harris County Operating Permits: Hazardous Material Permit	\$0.00	\$80.45	\$286.00	\$0.00	\$366.45	Ν
				Administrative Services Total	\$0.00	\$80.45	\$286.00	\$0.00	\$366.45	
Chemicals										
	8/30/2021	2618132	19441 W Lake Houston Pkwy	Purchase Chemicals for Water Plant;	\$0.00	\$0.00	\$3,192.31	\$0.00	\$3,192.31	N
				Chemicals Total	\$0.00	\$0.00	\$3,192.31	\$0.00	\$3,192.31	
General Maintenance & Repairs										
	8/24/2021	2640289	19441 W Lake Houston Pkwy	Meet and/or Assist Consultants or Contractors at a Water Plant; meet state sampler (third coast)	\$16.00	\$66.20	\$4.49	\$0.00	\$86.69	N
	9/3/2021	2649744	19441 W Lake Houston Pkwy	Investigate a Problem at a Water Plant; Task details: booster pumps short cycling	\$28.00	\$115.85	\$0.00	\$0.00	\$143.85	Ν
	9/8/2021	2653068	19441 W Lake Houston Pkwy	Meet and/or Assist Consultants or Contractors at a Water Plant; Meet contractor	\$20.00	\$82.75	\$0.00	\$0.00	\$102.75	N
	9/9/2021	2654728	19441 W Lake Houston Pkwy	Investigate a Problem at a Water Plant; Locate source of system pressure drop	\$20.00	\$99.30	\$0.00	\$0.00	\$119.30	N
	9/13/2021	2656602	19441 W Lake Houston Pkwy	General Repairs of an Asset at a Water Plant; plant run time imbalance	\$12.00	\$49.65	\$0.00	\$0.00	\$61.65	N
	9/17/2021	2659204	19441 W Lake Houston Pkwy	Billable Operations at a Water Plant (normal hours, after normal hours, weekends & holidays); Collect information for board meeting about upcoming bid	\$8.00	\$33.10	\$17.82	\$0.00	\$58.92	N
	9/20/2021	2660562	19441 W Lake Houston Pkwy	General Repairs of an Asset at a Water Plant; Inspected hpt	\$20.00	\$82.75	\$0.00	\$0.00	\$102.75	Ν
	9/21/2021	2663235	19441 W Lake Houston Pkwy	Investigate a Problem at a Water Plant; low system pressure	\$52.00	\$322.74	\$0.00	\$0.00	\$374.74	Ν
	9/23/2021	2665018	19441 W Lake Houston Pkwy	Cleaning at a Water Plant; Collect trash clean restroom	\$8.00	\$33.10	\$0.00	\$0.00	\$41.10	Ν

Work Type / Sub Category	Date Complete	WO Number	Address	Task Details	Equipment Costs	Labor Costs	Materials/Other Service Costs	Sales Tax Total	Total Costs	B/C
	9/25/2021	2666279	19441 W Lake Houston Pkwy	Investigate a Problem at a Water Plant; Water plant run time imbalance	\$24.00	\$148.95	\$0.00	\$0.00	\$172.95	N
	9/27/2021	2667167	19441 W Lake Houston Pkwy	Investigate a Problem at a Water Plant; Low cl2	\$8.00	\$33.10	\$0.00	\$0.00	\$41.10	Ν
				General Maintenance & Repairs Total	\$216.00	\$1,067.49	\$22.31	\$0.00	\$1,305.80	
Maintenance										
	9/14/2021	2521694	19441 W Lake Houston Pkwy	General Repair of a Water Plant Asset; Replace suction isolation valve on booster pump 2	\$275.00	\$750.35	\$1,041.25	\$0.00	\$2,066.60	N
	8/31/2021	2627893	19441 W Lake Houston Pkwy	General Repair of a Water Plant Asset; check control room air conditioner not cooling	\$208.00	\$727.94	\$720.57	\$0.00	\$1,656.51	Ν
	9/17/2021	2660359	19441 W Lake Houston Pkwy	General Repair of a Water Plant Asset; Pull BP2 for repair	\$385.00	\$1,050.49	\$5.84	\$0.00	\$1,441.33	Ν
			,	Maintenance Total	\$868.00	\$2,528.78	\$1,767.66	\$0.00	\$5,164.44	
Predictive Maintenance										
	9/9/2021	2645913	19441 W Lake Houston Pkwy	One Month Generator Load Test PM (Mechanical) must verify work type; Sched#: 7312 SchedType: ELEC DateSched: 09/01/21	\$48.00	\$122.22	\$2.62	\$0.00	\$172.84	N
				Predictive Maintenance Total	\$48.00	\$122.22	\$2.62	\$0.00	\$172.84	
Preventative										
Maintenance	5/4/2021	2506652	19441 W Lake Houston Pkwy	Annual Chemical Feed System PM (Chlorination) must verify work type; Sched#: 3292 SchedType: DateSched: 04/01/21	\$128.00	\$501.68	\$869.71	\$0.00	\$1,499.39	N
	9/21/2021	2641925	19441 W Lake Houston Pkwy	Six Month Mechanical Lubrication PM (Mechanical); Sched#: 4939 SchedType: MECH DateSched: 09/01/21	\$256.00	\$996.38	\$251.06	\$0.00	\$1,503.44	N
				Preventative Maintenance Total	\$384.00	\$1,498.06	\$1,120.77	\$0.00	\$3,002.83	
				WP2 Total	\$1,516.00	\$5,297.00	\$6,391.67	\$0.00	\$13,204.68	
				WP Total	\$2,600.00	\$9,426.93	\$11,638.43	\$0.00	\$23,665.37	
ewer Tap,										
Taps & Inspections										
	8/11/2021	2627232	7351 Fm 1960 E	Sewer Tap Inspection - Custom BID - Commercial;	\$0.00	\$0.00	\$150.00	\$0.00	\$150.00	Ν
				Taps & Inspections Total	\$0.00	\$0.00	\$150.00	\$0.00	\$150.00	
				TSC Total	\$0.00	\$0.00	\$150.00	\$0.00	\$150.00	
torm Sewer										
Inspections										
	8/3/2021	2620286	7351 Fm 1960 E	Storm Water Inspection to Install Connection (Custom BID) Commercial;	\$0.00	\$0.00	\$150.00	\$0.00	\$150.00	N

Work Type / Sub	Date	WO	Address	Task Details	Equipment	Labor	Materials/Other	Sales Tax	Total Costs	B/C
Category	Complete	Number			Costs	Costs	Service Costs	Total		
	8/4/2021	2622109	7351 Fm 1960 E	Storm Water Inspection to Install Connection (Custom BID) Commercial;	\$0.00	\$0.00	\$150.00	\$0.00	\$150.00	N
	8/5/2021	2623688	7351 Fm 1960 E	Storm Water Inspection to Install Connection (Custom BID) Commercial;	\$0.00	\$0.00	\$150.00	\$0.00	\$150.00	N
	8/11/2021	2626510	7351 Fm 1960 E	Storm Water Inspection to Install Connection (Custom BID) Commercial;	\$0.00	\$0.00	\$150.00	\$0.00	\$150.00	N
				Inspections Total	\$0.00	\$0.00	\$600.00	\$0.00	\$600.00	
				SS Total	\$0.00	\$0.00	\$600.00	\$0.00	\$600.00	
Water Tap Inspection										
Taps & Inspections										
	9/30/2021	2668271	8230 1/2 Magnolia Glen Dr Irr	Install 5/8"x3/4" Residential Tap and Set Meter;	\$0.00	\$0.00	\$500.00	\$0.00	\$500.00	N
				Taps & Inspections Total	\$0.00	\$0.00	\$500.00	\$0.00	\$500.00	
				TW Total	\$0.00	\$0.00	\$500.00	\$0.00	\$500.00	
Water Tap,										
Taps & Inspections										
	8/17/2021	2632236	7351 Fm 1960 E	Water Tap Inspection Custom BID - Commercial;	\$0.00	\$0.00	\$150.00	\$0.00	\$150.00	N
				Taps & Inspections Total	\$0.00	\$0.00	\$150.00	\$0.00	\$150.00	
				TWC Total	\$0.00	\$0.00	\$150.00	\$0.00	\$150.00	
				Invoice Total	\$26,939.32	\$46,120.22	\$99,707.36	\$0.00	\$172,766.90	

Work Type / Sub Category	Date Complete	WO Number	Address	Task Details	Equipment Costs	Labor Costs	Materials/Other Service Costs	Sales Tax Total	Total Costs	B/C
Maintenance, Lift	Complete	Number			00313	00515	Service Costs	Total		
LS1										
General Maintenance & Repairs										
	8/27/2021	2642847	8411 Fm 1960 Rd E	Meet and/or Assist Consultants or Contractors at a Lift Station; take lift station offline	\$164.00	\$968.21	\$4.49	\$0.00	\$1,136.70	N
				General Maintenance & Repairs Total	\$164.00	\$968.21	\$4.49	\$0.00	\$1,136.70	
				LS1 Total	\$164.00	\$968.21	\$4.49	\$0.00	\$1,136.70	
				LS Total	\$164.00	\$968.21	\$4.49	\$0.00	\$1,136.70	
Maintenance, Water										
Construction Maintenance										
	7/30/2021	2616471	7069 Fm 1960 E	Repair, Replace, Adjust, Recondition a Water System Asset; Shogun - Replace 2" meter with smart meter and reconnect service line	\$837.50	\$1,899.87	\$140.27	\$0.00	\$2,877.64	Ν
	8/3/2021	2618528	7353 Fm 1960 E	Repair, Replace, Adjust, Recondition a Water System Asset; IHOP - Replace 2" meter with smart meter and reconnect service line	\$2,085.00	\$2,694.54	\$2,748.48	\$0.00	\$7,528.03	N
	8/3/2021	2620222	7411 Fm 1960 E	Repair, Replace, Adjust, Recondition a Water System Asset; Wells Fargo - Replace 2" meter with smart meter and reconnect service line	\$394.87	\$648.78	\$82.16	\$0.00	\$1,125.81	N
	8/2/2021	2620227	HC132 District Area	Repair, Replace, Adjust, Recondition a Water System Asset; HEB Car wash- Replace 1 1/2" meter with smart meter and reconnect service line	\$526.50	\$865.06	\$31.10	\$0.00	\$1,422.66	N

Work Type / Sub Category	Date Complete	WO Number	Address	Task Details	Equipment Costs	Labor Costs	Materials/Other Service Costs	Sales Tax Total	Total Costs	B/C
	8/5/2021	2621691	7355 Fm 1960 E	Repair, Replace, Adjust, Recondition a Water System Asset; Lowe's - Replace 2" meter with smart meter and reconnect service line	\$1,633.13	\$2,429.90			\$5,028.10	N
	8/9/2021	2621698	7208 Fm 1960 E	Repair, Replace, Adjust, Recondition a Water System Asset; NTB - Make 1 1/2" tap, set smart meter and reconnect service line	\$2,507.00	\$2,833.32	\$1,750.60	\$0.00	\$7,090.91	Ν
	8/5/2021	2623881	7208 Fm 1960 E Irr 1	Repair, Replace, Adjust, Recondition a Water System Asset; NTB - Make 1" tap and set smart meter	\$940.00	\$944.44	\$233.42	\$0.00	\$2,117.86	Ν
	8/23/2021	2634438	HC132 District Area	Repair, Replace, Adjust, Recondition a Water System Asset; Scottish Inn (8602 FM- 1960) - Dig up water line for Webber survey group	\$670.00	\$769.87	\$2.97	\$0.00	\$1,442.84	Ν
	8/23/2021	2634443	HC132 District Area	Repair, Replace, Adjust, Recondition a Water System Asset; Lodge at Westlake apt (8710 Fm 1960) - Dig up water line for Webber survey group	\$711.88	\$817.98	\$15.99	\$0.00	\$1,545.84	Ν
	8/24/2021	2639505	HC132 District Area	Repair, Replace, Adjust, Recondition a Water System Asset; Locate water line at abandon building between Lodge at Westlake and Scottish Inn	\$460.63	\$529.29	\$2.97	\$0.00	\$992.88	Ν
	9/2/2021	2648216	HC132 District Area	Repair, Replace, Adjust, Recondition a Water System Asset; Abandon Burger King old service line	\$335.00	\$506.63	\$7.43	\$0.00	\$849.05	N
	9/2/2021	2648217	HC132 District Area	Repair, Replace, Adjust, Recondition a Water System Asset; Abandon Panda express old service line	\$335.00	\$506.63	\$7.43	\$0.00	\$849.05	N

Work Type / Sub	Date	WO	Address	Task Details	Equipment	Labor	Materials/Other	Sales Tax	Total Costs	B/C
Category	Complete	Number			Costs	Costs	Service Costs	Total		
	9/2/2021	2648218	HC132 District Area	Repair, Replace, Adjust, Recondition a Water System Asset; Abandon McDonald's old service line	\$335.00	\$506.63	\$7.43	\$0.00	\$849.06	N
	9/9/2021	2653050	7126 Fm 1960 E	Repair, Replace, Adjust, Recondition a Water System Asset; Remove old tap line and capped off 4" line	\$1,228.50	\$1,322.22	\$145.43	\$0.00	\$2,696.15	N
				Construction Maintenance Total	\$13,000.00	\$17,275.15	\$6,140.74	\$0.00	\$36,415.88	
General Maintenance & Repairs										
	8/26/2021	2642831	HC132 District Area	Meet and/or Assist Consultants or Contractors at a Water System; Checking for valves for tie	\$112.00	\$402.30	\$4.49	\$0.00	\$518.79	N
	9/2/2021	2648117	HC132 District Area	Meet and/or Assist Consultants or Contractors at a Water System; Met with contractor	\$312.00	\$1,683.79	\$8.98	\$0.00	\$2,004.77	N
	9/3/2021	2649342	HC132 District Area	Meet and/or Assist Consultants or Contractors at a Water System; met with contractors	\$72.00	\$257.10	\$0.00	\$0.00	\$329.10	N
	9/9/2021	2653352	HC132 District Area	Meet and/or Assist Consultants or Contractors at a Water System; Task details: new tie in	\$348.00	\$1,800.92	\$1.49	\$0.00	\$2,150.41	N
	9/10/2021	2654765	HC132 District Area	Meet and/or Assist Consultants or Contractors at a Water System; met with contractor for new tie in	\$216.00	\$1,163.82	\$1.49	\$0.00	\$1,381.31	N
	9/23/2021	2664367	7525 Fm 1960 E	Meet and/or Assist Consultants or Contractors at a Water System; assist contractors	\$112.00	\$488.88	\$2.97	\$0.00	\$603.85	Y
				General Maintenance & Repairs Total	\$1,172.00	\$5,796.81	\$19.41	\$0.00	\$6,988.22	
Subcontract Services										
	8/23/2021	2645604	7355 Fm 1960 E	Purchase Subcontracted Services for Construction; Relocate vault	\$0.00	\$0.00	\$17,825.23	\$0.00	\$17,825.23	N

Work Type / Sub	Date	WO	Address	Task Details	Equipment	Labor	Materials/Other	Sales Tax	Total Costs	B/C
Category	Complete	Number			Costs	Costs	Service Costs	Total		
	8/23/2021	2645605	7359 Fm 1960	Purchase Subcontracted Services	\$0.00	\$0.00	\$11,855.50	\$0.00	\$11,855.50	Ν
			E	for Construction; Relocate vault						l
	8/23/2021	2645610	7208 Fm 1960	Purchase Subcontracted Services	\$0.00	\$0.00	\$17,315.57	\$0.00	\$17,315.57	Ν
			E	for Construction; Relocate vault						l
				Subcontract Services Total	\$0.00	\$0.00	\$46,996.30	\$0.00	\$46,996.30	
				MW Total	\$14,172.00	\$23,071.96	\$53,156.45	\$0.00	\$90,400.40	
				Invoice Total	\$14,336.00	\$24,040.17	\$53,160.94	\$0.00	\$91,537.10	

Web - CC	CC ACH	Cinctana	IVR - CC	Web - Eck	Instanay - Esk	Bank ACH	IVR - Eck	Uscan	Ureceivables	Walk ins
225	132	CC Instapay 33	49	82	Instapay - Eck 4	442	52 52	388	388	waik in
225	132	- 33	49			442 or 2/1/21 - 2/28/2:	Total Pa	-	1800	5
					- ,				I	
Web - CC	CC ACH	CC Instapay	IVR - CC		Instapay - Eck	Bank ACH	IVR - Eck	Uscan	Ureceivables	Walk in:
211	140	33	44	93	4	444	53	365	367	6
					HC 132 Pymts fo	or 3/1/21 - 3/31/21	Total Pay	yments	1760	
Web - CC	CC ACH	CC Instapay	IVR - CC	Web - Eck	Instapay - Eck	Bank ACH	IVR - Eck	Uscan	Ureceivables	Walk in:
237	139	28	35	92	11	444	48	421	380	8
					HC 132 Pymts fo	or 4/1/21 - 4/30/22	Total Pay	yments	1843	
Web - CC	CC ACH	CC Instapay	IVR - CC	Web - Eck	Instapay - Eck	Bank ACH	IVR - Eck	Uscan	Ureceivables	Walk in:
217	138	30	36	87	4	449	47	396	373	6
					HC 132 Pymts fo	or 5/1/21 - 5/31/21	Total Pay	yments	1783	
Web - CC	CC ACH	CC Instapay	IVR - CC	Web - Eck	Instapay - Eck	Bank ACH	IVR - Eck	Uscan	Ureceivables	Walk in:
226	140	34	39	89	8	456	55	377	371	9
					HC 132 Pymts fo	or 6/1/21 - 6/30/22	Total Pay	yments	1804	
Web - CC	CC ACH	CC Instapay	IVR - CC	Web - Eck	Instapay - Eck	Bank ACH	IVR - Eck	Uscan	Ureceivables	Walk ins
235	149	30	46	85	7	450	50	381	353	5
										,
				HC 13	2 Pymts for 7/1/	/21 - 7/31/21	Total Pay	yments	1791	
Web - CC	CC ACH	C Instapa	IVR - CC	-	2 Pymts for 7/1/ Instapay - Eck	21 - 7/31/21 Bank ACH	Total Pay	yments Uscan	1791 Ureceivables	
Web - CC 232	CC ACH	CC Instapay	IVR - CC 41	-						
				Web - Eck 89	Instapay - Eck	Bank ACH 453	IVR - Eck	Uscan 396	Ureceivables	
				Web - Eck 89 HC 13	Instapay - Eck 6 2 Pymts for 8/1/	Bank ACH 453	IVR - Eck 49	Uscan 396	Ureceivables 365	
232	159	31	41	Web - Eck 89 HC 13	Instapay - Eck 6	Bank ACH 453 /21 - 8/31/21	IVR - Eck 49 Total Pay	Uscan 396 yments	Ureceivables 365 1821	
232 Web - CC	159 CC ACH	31 CC Instapay	41 IVR - CC	Web - Eck 89 HC 13 Web - Eck 85	Instapay - Eck 6 2 Pymts for 8/1/ Instapay - Eck	Bank ACH 453 21 - 8/31/21 Bank ACH 460	IVR - Eck 49 Total Pay	Uscan 396 yments Uscan 393	Ureceivables 365 1821 Ureceivables	
232 Web - CC	159 CC ACH	31 CC Instapay 28	41 IVR - CC	Web - Eck 89 HC 13 Web - Eck 85 HC 13	Instapay - Eck 6 2 Pymts for 8/1/ Instapay - Eck 10 2 Pymts for 9/1/	Bank ACH 453 21 - 8/31/21 Bank ACH 460	IVR - Eck 49 Total Pay IVR - Eck 50	Uscan 396 yments Uscan 393	Ureceivables 365 1821 Ureceivables 367	
232 Web - CC 226	159 CC ACH 155	31 CC Instapay	41 IVR - CC 43	Web - Eck 89 HC 13 Web - Eck 85 HC 13	Instapay - Eck 6 2 Pymts for 8/1/ Instapay - Eck 10	Bank ACH 453 221 - 8/31/21 Bank ACH 460 221 - 9/30/21	IVR - Eck 49 Total Pay IVR - Eck 50 Total Pay	Uscan 396 yments Uscan 393 yments	Ureceivables 365 1821 Ureceivables 367 1817	

CC Instapay = Customer used the scan code on bill to make a payment with credit card

IVR - CC = Customer made a credit card payment by phone

Web - Eck = Customer made a payment by check online

Instapay Eck Customer used the scan code on bill to make a payment with check

Bank ACH = Customers set up for recurring draft with their bank account

IVR - Eck = Customer made a payment by check by phone

Uscan = Customer mailed in payment to PO Box on remit stub

Ureceivables Customer has set up payment through their bank and it is a wire transfer

Walk-in = Customer came in to one of our payment offices and made payment with check, cashiers check or money order

19 Oct 2021 10:09:18AM CST

Sched#	District	Asset ID	Asset Description	Asset Address	Activity Code		Interval	Last Comp	Next Schec
<u>1394</u>	HC132	HC132-LS1	Harris County MUD # 132 - Lift		PM3MADLR	Three Month	3-M	8/31/2021	11/1/202
			Station # 1	Rd E		Communication & Alarm			
4672	HC132	HC132-LS1	Harris County MUD # 132 - Lift	9411 Em 1060	MTXCCCOM	System PM (Electrical) Cellular Communications	1-M	9/9/2021	11/1/202
4075	IIC 132	HC132-L31	Station # 1	Rd E		Monthly Service Fee	1-111	9/9/2021	11/1/202
3151	HC132	HC132-LS1	Harris County MUD # 132 - Lift	8411 Fm 1960	PM1YIFRSRY	Annual Infrared Survey	12-M	11/16/2020	11/1/202
			Station # 1	Rd E		PM (Electrical) must			
						verify work type			
<u>7308</u>	HC132	HC132-LS1	Harris County MUD # 132 - Lift		PM1MGENLD	One Month Generator	1-M	9/9/2021	11/1/202
			Station # 1	Rd E		Load Test PM			
						(Mechanical) must verify		0/00/000/	
<u>7057</u>	HC132	HC132-LS1	Harris County MUD # 132 - Lift		PMLSCLEAN	Lift Station Cleanup	1-M	9/28/2021	11/1/202
1205	HC132	HC132-LS2	Station # 1 Harris County MUD # 132 - Lift	Rd E	PM3MADLR	Three Month	3-M	8/31/2021	11/1/202
1393	110132	110132-L32	Station # 2	Pt	FINISINADER	Communication & Alarm	3-101	0/31/2021	11/1/202
						System PM (Electrical)			
3152	HC132	HC132-LS2	Harris County MUD # 132 - Lift	7603 Kings River	PM1YIFRSRY	Annual Infrared Survey	12-M	11/16/2020	11/1/202
			Station # 2	Pt		PM (Electrical) must			
						verify work type			
<u>7309</u>	HC132	HC132-LS2	Harris County MUD # 132 - Lift	-	PM1MGENLD		1-M	9/9/2021	11/1/202
			Station # 2	Pt		Load Test PM			
1000	110400				PM3MADLR	(Mechanical) must verify	3-M	0/40/2024	44/4/000
1396	HC132	HC132-LS3	Harris County MUD # 132 - Lift Station # 3	Point Dr	PM3MADLR	Three Month Communication & Alarm	3-11/1	8/16/2021	11/1/202
			Station # 3	Point Di		System PM (Electrical)			
7310	HC132	HC132-LS3	Harris County MUD # 132 - Lift	21310 Atascocita	PM1MGENLD	One Month Generator	1-M	9/9/2021	11/1/202
			Station # 3	Point Dr		Load Test PM		0,0,2021	
						(Mechanical) must verify			
<u>3153</u>	HC132	HC132-LS3	Harris County MUD # 132 - Lift	21310 Atascocita	PM1YIFRSRY	Annual Infrared Survey	12-M	11/16/2020	11/1/202
			Station # 3	Point Dr		PM (Electrical) must			
						verify work type		0/10/000/	
<u>4676</u>	HC132	HC132-WP1	Harris County MUD # 132 -	8502 Rebawood	MTXCCCOM	Cellular Communications	1-M	6/12/2021	11/1/202
2154	HC132	HC132-WP1	Water Plant # 1 Harris County MUD # 132 -	Dr 8502 Rebawood		Monthly Service Fee Annual Infrared Survey	12-M	11/24/2020	11/1/202
<u>3134</u>	HC132	HC132-WF1	Water Plant # 1	Dr	FINITIFRONT	PM (Electrical) must	12-11	11/24/2020	11/1/202
						verify work type			
7311	HC132	HC132-WP1	Harris County MUD # 132 -	8502 Rebawood	PM1MGENLD	One Month Generator	1-M	9/9/2021	11/1/202
			Water Plant # 1	Dr	-	Load Test PM			
						(Mechanical) must verify			
1397	HC132	HC132-WP1	Harris County MUD # 132 -	8502 Rebawood	PM3MADLR	Three Month	3-M	8/31/2021	11/1/202
			Water Plant # 1	Dr		Communication & Alarm			
						System PM (Electrical)			
<u>3155</u>	HC132	HC132-WP2	Harris County MUD # 132 -	19441 W Lake	PM1YIFRSRY	Annual Infrared Survey	12-M	11/12/2020	11/1/202
			Water Plant # 2	Houston Pkwy		PM (Electrical) must			
					L	verify work type			

19 Oct 2021 10:09:18AM CST

Sched#	District	Asset ID	Asset Description	Asset Address	Activity Code		Interval	Last Comp	Next Sched
<u>7312</u>	HC132	HC132-WP2	Harris County MUD # 132 - Water Plant # 2	19441 W Lake Houston Pkwy	PM1MGENLD	One Month Generator Load Test PM (Mechanical) must verify	1-M	9/9/2021	11/1/2021
<u>1398</u>	HC132	HC132-WP2	Harris County MUD # 132 - Water Plant # 2	19441 W Lake Houston Pkwy	PM3MADLR	Three Month Communication & Alarm System PM (Electrical)	3-M	8/13/2021	11/1/202 ⁻
	HC132	HC132-LS1	Harris County MUD # 132 - Lift Station # 1	Rd E	PM1YTRSW	Annual Transfer Switch PM (Electrical) must verify work type	12-M	2/7/2020	2/1/2022
	HC132	HC132-LS1	Harris County MUD # 132 - Lift Station # 1	Rd E		Six Month Check Valve PM (Mechanical) must verify work type	6-M	8/16/2021	2/1/2022
<u>7478</u>	HC132	HC132-LS1	Harris County MUD # 132 - Lift Station # 1	Rd E		Lift Station Cleanup	6-M	8/30/2021	2/1/2022
	HC132	HC132-LS2	Harris County MUD # 132 - Lift Station # 2	Pt		Six Month Check Valve PM (Mechanical) must verify work type	6-M	8/16/2021	2/1/2022
<u>5070</u>	HC132	HC132-LS2	Harris County MUD # 132 - Lift Station # 2	7603 Kings River Pt	PM1YTRSW	Annual Transfer Switch PM (Electrical) must verify work type	12-M	3/12/2021	2/1/2022
<u>5071</u>	HC132	HC132-LS3	Harris County MUD # 132 - Lift Station # 3	21310 Atascocita Point Dr	PM1YTRSW	Annual Transfer Switch PM (Electrical) must verify work type	12-M	3/12/2021	2/1/2022
	HC132	HC132-WP1	Harris County MUD # 132 - Water Plant # 1	8502 Rebawood Dr	PM1YTRSW	Annual Transfer Switch PM (Electrical) must verify work type	12-M	3/12/2021	2/1/2022
<u>5073</u>	HC132	HC132-WP2	Harris County MUD # 132 - Water Plant # 2	19441 W Lake Houston Pkwy	PM1YTRSW	Annual Transfer Switch PM (Electrical) must verify work type	12-M	3/12/2021	2/1/2022
<u>3645</u>	HC132	HC132-LS1	Harris County MUD # 132 - Lift Station # 1	Rd E	PM1YGNLDE L	Annual Generator Electrical Load Test for a	12-M	3/25/2020	3/1/2022
	HC132	HC132-LS1	Harris County MUD # 132 - Lift Station # 1	Rd E		Annual Submersible Pump PM (Mechanical) must verify work type	12-M	4/14/2021	3/1/2022
	HC132	HC132-LS1	Harris County MUD # 132 - Lift Station # 1	8411 Fm 1960 Rd E	PM6MMECHL	Six Month Mechanical Lubrication PM (Mechanical)	6-M	5/26/2021	3/1/2022
<u>3635</u>	HC132	HC132-LS1	Harris County MUD # 132 - Lift Station # 1	8411 Fm 1960 Rd E	PM1YMCHL	Annual Mechanical Lubrication PM (Mechanical)	12-M	5/26/2021	3/1/2022
	HC132	HC132-LS2	Harris County MUD # 132 - Lift Station # 2	Pt	L	Annual Generator Electrical Load Test for a		3/30/2021	3/1/2022
<u>3115</u>	HC132	HC132-LS2	Harris County MUD # 132 - Lift Station # 2	7603 Kings River Pt	PM1YSUBPM	Annual Submersible Pump PM (Mechanical) must verify work type	12-M	3/15/2021	3/1/2022

19 Oct 2021 10:09:18AM CST

Sched#	District	Asset ID	Asset Description		Activity Code		Interval	Last Comp	Next Sched
	HC132	HC132-LS2	Harris County MUD # 132 - Lift Station # 2	Pt		Six Month Mechanical Lubrication PM (Mechanical)	6-M	9/10/2021	3/1/2022
	HC132	HC132-LS2	Harris County MUD # 132 - Lift Station # 2	Pt	PM1YMCHL	Annual Mechanical Lubrication PM (Mechanical)	12-M	3/24/2021	3/1/2022
	HC132	HC132-LS3	Harris County MUD # 132 - Lift Station # 3	Point Dr		Six Month Mechanical Lubrication PM (Mechanical)	6-M	9/9/2021	3/1/2022
	HC132	HC132-LS3	Harris County MUD # 132 - Lift Station # 3	Point Dr	L	Annual Generator Electrical Load Test for a	12-M	3/30/2021	3/1/2022
	HC132	HC132-LS3	Harris County MUD # 132 - Lift Station # 3	Point Dr	PM1YMCHL	Annual Mechanical Lubrication PM (Mechanical)	12-M	3/24/2021	3/1/2022
	HC132	HC132-LS3	Harris County MUD # 132 - Lift Station # 3	Point Dr		Annual Submersible Pump PM (Mechanical) must verify work type	12-M	3/15/2021	3/1/2022
	HC132	HC132-WP1	Harris County MUD # 132 - Water Plant # 1	8502 Rebawood Dr	PM1YMCHL	Annual Mechanical Lubrication PM (Mechanical)	12-M	3/23/2021	3/1/2022
	HC132	HC132-WP1	Harris County MUD # 132 - Water Plant # 1	8502 Rebawood Dr	L	Annual Generator Electrical Load Test for a	12-M	3/29/2021	3/1/202
	HC132	HC132-WP1	Harris County MUD # 132 - Water Plant # 1	8502 Rebawood Dr		Six Month Mechanical Lubrication PM (Mechanical)	6-M	9/14/2021	3/1/2022
<u>4939</u>	HC132	HC132-WP2	Harris County MUD # 132 - Water Plant # 2	19441 W Lake Houston Pkwy	PM6MMECHL	Six Month Mechanical Lubrication PM (Mechanical)	6-M	9/21/2021	3/1/2022
	HC132	HC132-WP2	Harris County MUD # 132 - Water Plant # 2	19441 W Lake Houston Pkwy	L	Annual Generator Electrical Load Test for a	12-M	3/26/2021	3/1/202
	HC132	HC132-WP2	Harris County MUD # 132 - Water Plant # 2	19441 W Lake Houston Pkwy	PM1YMCHL	Annual Mechanical Lubrication PM (Mechanical)	12-M	3/23/2021	3/1/2022
	HC132	HC132-LS1	Station # 1	8411 Fm 1960 Rd E	PM1YESCN	Annual Electrical System & MCC PM (Electrical)	12-M	4/15/2021	4/1/202
	HC132	HC132-LS2	Harris County MUD # 132 - Lift Station # 2	Pt	PM1YESCN	Annual Electrical System & MCC PM (Electrical)	12-M	4/2/2021	4/1/202
	HC132	HC132-LS2	Harris County MUD # 132 - Lift Station # 2	Pt		Lift Station Cleanup	6-M	4/24/2021	4/1/202
	HC132	HC132-LS3	Harris County MUD # 132 - Lift Station # 3	Point Dr		Lift Station Cleanup	6-M	4/28/2021	4/1/202
	HC132	HC132-LS3	Harris County MUD # 132 - Lift Station # 3	Point Dr	PM1YESCN	Annual Electrical System & MCC PM (Electrical)	12-M	4/2/2021	4/1/202
<u>3104</u>	HC132	HC132-WP1	Harris County MUD # 132 - Water Plant # 1	8502 Rebawood Dr	PM1YESCN	Annual Electrical System & MCC PM (Electrical)	12-M	4/13/2021	4/1/2022

19 Oct 2021 10:09:18AM CST

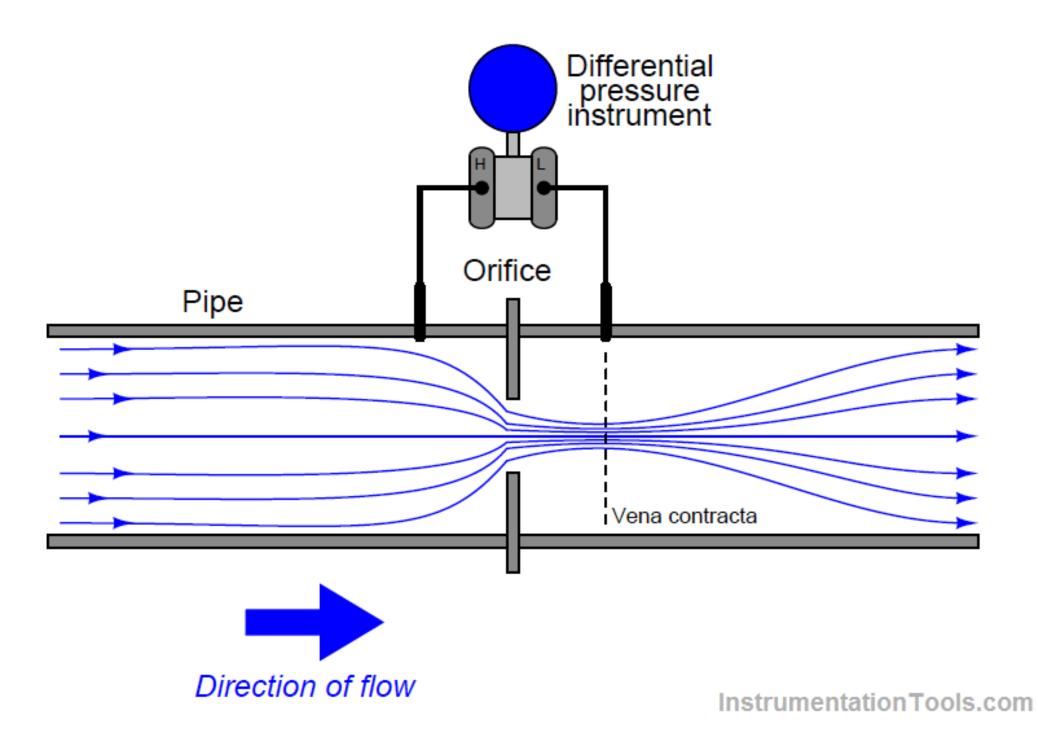
Sched#	District	Asset ID	Asset Description	Asset Address	Activity Code	Activity Description	Interval	Last Comp	Next Sched
<u>3291</u>	HC132	HC132-WP1	Harris County MUD # 132 -	8502 Rebawood	PM1YCHMFD	Annual Chemical Feed	12-M	5/4/2021	4/1/2022
			Water Plant # 1	Dr		System PM			
						(Chlorination) must verify			
<u>3105</u>	HC132	HC132-WP2	Harris County MUD # 132 -	19441 W Lake	PM1YESCN	Annual Electrical System	12-M	4/14/2021	4/1/2022
			Water Plant # 2	Houston Pkwy		& MCC PM (Electrical)			
<u>3292</u>	HC132	HC132-WP2	Harris County MUD # 132 -	19441 W Lake	PM1YCHMFD	Annual Chemical Feed	12-M	5/4/2021	4/1/2022
			Water Plant # 2	Houston Pkwy		System PM			
						(Chlorination) must verify			

Harris County Municipal Ut	ility Distrie	ct No. 132
DISPOSITION	NUMBER OF CALLS	PERCENTAGE
Adjustment Requests	3	1.51%
Billing Inquiries	26	13.07%
Call Back no Answer	2	1.01%
COVID19	0	0.00%
Current Resident/Pulled Meter	2	1.01%
Delinquency	19	9.55%
Do Not Select	74	37.19%
Escalation	0	0.00%
General Account Inquiries	25	12.56%
High Consumption	3	1.51%
IVR/AVR Payment Inquiries	1	0.50%
Misapplied Payment	0	0.00%
Miscellaneous	8	4.02%
MVI	8	4.02%
MVI/MVO	2	1.01%
MVO	8	4.02%
New Service	3	1.51%
No Water	4	2.01%
Outbound call to Area Manager/ Other De	0	0.00%
Password Reset	1	0.50%
Payment Plan	0	0.00%
Policy Dispute	0	0.00%
Reread	3	1.51%
Service Outages/Leaks	5	2.51%
Smart Meter Inquiries	0	0.00%
Tax Assessor	0	0.00%
Trash Inquiry	0	0.00%
Water Quality Concern	2	1.01%

Sample ID	PWSID	PWS Name	Sample Site	County	Collection Date	Collection Time	Collector	Analysis Time	System Type	Sample Type	Source	Chlorine mg/L	Total Coliform	E. coli
9210487	1010616	HC MUD 132	7722 Twelth Fairway	Harris	09/03/21	11:36	RD	18:00	Public	Distribution	Well	1.95	not found	not found
9210488	1010616	HC MUD 132	20327 Sunny Shore	Harris	09/03/21	11:43	RD	18:00	Public	Distribution	Well	1.91	not found	not found
9210489	1010616	HC MUD 132	20335 Atascocita Shores	Harris	09/03/21	11:51	RD	18:00	Public	Distribution	Well	2.15	not found	not found
9210490	1010616	HC MUD 132	8338 Bunker Bend	Harris	09/03/21	11:59	RD	18:00	Public	Distribution	Well	2.07	not found	not found
9210491	1010616	HC MUD 132	8702 Summit Pines	Harris	09/03/21	12:06	RD	18:00	Public	Distribution	Well	2.11	not found	not found
9212097	1010616	HC MUD 132	7722 Twelfth Fairway	Harris	09/16/21	10:22	AH	18:00	Public	Distribution	Well	3.80	not found	not found
9212098	1010616	HC MUD 132	Woods on Fairway 16	Harris	09/16/21	10:32	AH	18:00	Public	Distribution	Well	3.10	not found	not found
9212099	1010616	HC MUD 132	8602 Pine Shores	Harris	09/16/21	10:38	AH	18:00	Public	Distribution	Well	2.90	not found	not found
9212100	1010616	HC MUD 132	8702 Summit Pines	Harris	09/16/21	10:42	AH	18:00	Public	Distribution	Well	2.90	not found	not found
9212109	1010616	HC MUD 132	7068 FM 1960 24 Fitness	Harris	09/16/21	11:52	AH	18:00	Public	Distribution	Well	3.30	not found	not found

port			Timing Difference?	Timing N	Natch?	Cos	t of water =>	\$5.25 ost Production	<= \$/Mgal		mated Measured		imated Measured		nated Aeasured	Can be I	Measured		Inmeasured ses
		Number of	Calendar	Master	Billed Use,	Billed Use,		Prod. Lost,		Flushing,	Flushing,	Interconnect	Interconnect	Construction	Construction	Off-System	Off-System	Leaks,	
Month	Read Date	Connections	Month	Meters, Gal	Gal	%	Gal	%	\$	Gal	\$	Exch., Gal +/-	Exch., \$ +/-	Use, Gal	Use, \$	Sales, Gal	Sales, \$	Gal	Leaks, \$
												-							
May-20	5/27/20	1943	31,384,000	32,118,000	27,778,000	86.49%	4,340,000		\$22,785										
Jun-20	6/25/20	1944	35,672,000	32,954,000	28,214,000	85.62%	4,740,000	14.38%	\$24,885	1,342,000	\$7,046								
Jul-20	7/24/20	1944	39,084,000	37,312,000	32,659,000	87.53%	4,653,000	12.47%	\$24,428	1,258,500	\$6,607								
Aug-20	8/25/20	1943	38,992,000	36,043,000	31,124,000	86.35%	4,919,000	13.65%	\$25,825	1,117,600	\$5,867								
Sep-20	9/25/20	1944	30,690,000	32,264,000	29,052,000	90.04%	3,212,000	9.96%	\$16,863	306,000	\$1,607								
Oct-20	10/27/20	1945	33,821,000	34,748,000	29,778,000	85.70%	4,970,000	14.30%	\$26,093	829,200	\$4,353								
Nov-20	11/25/20	1946	30,395,000	28,806,000	25,215,000	87.53%	3,591,000	12.47%	\$18,853	354,750	\$1,862								
Dec-20	12/29/20	1945	23,429,000	25,328,000	21,950,000	86.66%	3,378,000	13.34%	\$17,735	472,500	\$2,481								
Jan-21	1/27/21	1945	20,074,000	19,717,000	16,864,000	85.53%	2,853,000	14.47%	\$14,978	358,500	\$1,882								
Feb-21	2/26/21	1945	28,426,000	28,424,000	22,027,000	77.49%	6,397,000	22.51%	\$33,584	1,460,500	\$7,668								
Mar-21	3/26/21	1946	27,324,000	22,842,000	17,485,000	76.55%	5,357,000	23.45%	\$28,124	2,857,500	\$15,002								
Apr-21	4/28/21	1947	29,032,000	30,081,000	25,480,000	84.70%	4,601,000	15.30%	\$24,155	324,600	\$1,704								
May-21	5/28/21	1947	31,582,000	28,727,000	20,964,000	72.98%	7,763,000	27.02%	\$40,756		\$26,120								
Jun-21	6/29/21	1947	32,241,000	33,746,000	25,649,000	76.01%	8,097,000	23.99%	\$42,509		\$18,330								
Jul-21	7/28/21	1947	31,582,000	27,910,000	25,946,000	92.96%	1,964,000	7.04%	\$10,311	531,200	\$2,789								
Aug-21	8/30/21	1947	42,426,000	42,668,000	36,488,000	85.52%	6,180,000	14.48%	\$32,445	1,105,500	\$5,804								
			,,	,,	,,		.,,		,	,,	, ,,,,,,,,,,,,,,,,,,,,,,,,,,,,,,,,,,,,,								

506,154,000 493,688,000 416,673,000 84.40% 77,015,000 15.60% \$404,329 22,209,270 \$116,599 Difference => 12,466,000 \$22,209,270 \$116,599 \$/M Avg.





ENGINEER'S REPORT

Date: October 21, 2021

To: Harris County MUD No. 132 Board of Directors

From: Nicholas N. Bailey, P.E. BGE, Inc.

10. Approve Engineer's Report:

a. Annual Tank Evaluations: Update

Tank	Next	Age/Last	Comments
	Evaluation	Recoat	
WP2 welded GST	N/A	2011/2012	2020: Interior and exterior inspected. Full rehab planned during upcoming winter.
WP1 HPT1	Aug-21	1997/2018	2020: Exterior and interior. Good overall condition.
WP1 HPT3	Aug-21	2010/2018	2020: Exterior and interior. Good overall condition.
WP1 bolted GST	Aug-21	1996/2018	2020: Exterior and interior. Fair overall condition.
WP2 HPT1	Oct-21	2014/2014	2020: Exterior and interior. Fair overall condition. No corrective action recommended at this time.
WP1 HPT2	N/A	1998/2010	2020: Exterior and interior. Full rehab planned during upcoming winter.
WP2 bolted GST	Sep-21	1994/Unknown	2020: Overall fair exterior condition with mild corrosion present. Exterior inspection only.
WP1 welded GST	Sep-21	2010/2010	2020: Exterior only. Fair overall condition.
WP2 HPT2	May-22	2019	2021: Exterior and interior: Good overall condition.

We performed additional tank inspections this summer and are preparing the evaluation reports.

b. Capital Improvement Projects:

A schedule for the current projects is attached.

Engineer's Report Harris County MUD No. 132 October 21, 2021 Page 2 of 4

i. Waterline Replacement, Phase 2: ACTION ITEM

The contractor, Android Construction Services, LLC, continues waterline installation on the project. We are presenting and recommending payment of Pay Estimate No. 6 in the amount of **\$101,019.78** to Android Construction Services, LLC (copy attached).

The scope of Phase 2 includes replacement of the waterlines in the Pinehurst of Atascocita Sect 2, Atascocita Villas Sect 1, Club Point at Pinehurst of Atascocita Sect 3, and Atascocita Shores Section 2 platted subdivision sections.

ii. Waterline Replacement, Phase 3: Update

We have resubmitted construction plans to Harris County and City of Houston for final approvals. The scope of Phase 3 includes Pinehurst of Atascocita Section 1, Pinehurst of Atascocita Section 9, and Golf Villas of Atascocita (Pinehurst of Atascocita Section 3, Reserve A).

iii. Rehabilitation of Lift Station Nos. 2 and 3: Update

The contractor, T. Gray Utility & Rehab, has completed work at Lift Station No. 3 and is still waiting on material to arrive to proceed with Lift Station No. 2. We do not have a pay estimate to present at today's meeting.

iv. Rehabilitation of Water Plant Facilities: Update

We held a preconstruction meeting last week with the contractor, D&M Tank, LLC, and the Notice to Proceed was issued on Monday. The contractor should be mobilizing to start work at Water Plant No. 1. The scope of the project includes rehabilitation of the Welded Ground Storage Tank (GST) at Water Plant No. 2 (WP2) and the Hydropneumatic Tank No. 2 (HPT2) at Water Plant No. 1 (WP1).

v. Kings River Road Drainage: Update

As authorized at last month's meeting, we are moving forward on design of the lowering of the roadside ditch on the south side of Kings River Road, which will help facilitate drainage in the areas behind the houses on the east side of Kings Crown Ct. The construction plans will need to be approved and permitted through Harris County, as the proposed work will be located within the county road ROW.

Engineer's Report Harris County MUD No. 132 October 21, 2021 Page 3 of 4

vi. Point Holes 8 and 9 Drainage Improvements: Update

The project as currently designed involves drainage improvements with swales (no pipe) across Point Holes 8 and 9, which will help take flow out of the Sunny Shores drainage system. We presented the golf course staff with the draft easement agreement, and they had a few questions and comments on it. I will discuss some of the comments and cost estimate numbers at today's meeting.

Additional Drainage Areas: ACTION ITEM

Below is our list of areas of potential drainage improvements:

- 1. Storm Sewer on Kings River Point T. Gray Utility has finished the work for the point repairs on the damaged 24" CGMP outfall pipe and restoration of the sink hole areas on the surface. They have now submitted an invoice in the amount of \$10,810, which we recommend for payment.
- 2. Drainage Channel Outfall to Atascocita Shores We remain concerned about the area of the drainage channel between the bulkhead/weir and the outfall at Atascocita Shores Drive, especially in light of the recent fill that has been placed on the adjacent parcel to its south. There are a number of areas where a significant amount of dirt and silt have built up, which impedes the drainage capabilities of the channel and reduces the amount of storage capacity in the channel during large rainfall events. I will keep an eye out for partnership programs with the Harris County precinct, which might provide partial funding for this type of drainage improvement project.

c. AWIA 2018 Requirements: Update

We are putting together a draft Emergency Response Plan (ERP), which I would like to present to the board for review at next month's meeting. I am also requesting that an agenda item be added for authorization to submit the certification of completion for the ERP, which has a December 31, 2021 deadline.

d. Atascocita Joint Operations Board: Update

The board met on Tuesday. Design on rehabilitation work on the WWTP continues.

e. Development Plan Reviews: No Update

Engineer's Report Harris County MUD No. 132 October 21, 2021 Page 4 of 4

f. Review and Authorize Capacity Commitments: No Update

ACTION ITEMS:

- 1. Approve Pay Estimate No. 6 to Android Construction Services, LLC for the Waterline Replacement, Phase 2.
- 2. Approve invoice to T. Gray Utility for storm sewer repair on Kings River Point.



October 7, 2021

Harris County MUD No. 132 c/o Myrtle Cruz Inc 3401 Louisiana Street, Suite 400 Houston, Texas 77002

Attention: Karrie Kay

Re: Pay Estimate No. 6 Harris County MUD 132 Waterline Replacement Phase 2 BGE Job No. 7587-00

Dear Ms. Kay:

Enclosed herewith is Pay Estimate No. 6 from Android Construction Services, LLC for work performed on the referenced project for the period indicated. I have reviewed the quantities completed and submitted for payment, and recommend that this estimate be processed for payment. The enclosed estimate is for your further handling and processing.

Should you have any questions regarding this pay estimate, please contact me at 281-558-8700.

Sincerely,

Gary L. Goessler, PE Project Manager, Construction Management

TBPE Registration No. F-1046

cc: Joe Gordin – Android Construction Services, LLC Kathleen Ellison – Norton Rose Fulbright US LLP Jane Maher – Norton Rose Fulbright US LLP Nick Bailey, PE – BGE Kyle Adams, PE – BGE

G:\TXH\ProJects\Districts\HCMUD132\7587-00_WL_Replacement_PH2\LD\03_Constr\07_Pay_Est\PE6.docx

Waterline Replacement Phase 2

 e^{i}

 \mathbf{y}

.32 uite 400	Wendi Devita		1,875,397.00	28,635.00	1,904,032.00	1,020,876.00	102,087.60	918,788.40	(1,036,432.49)	329,824.00 188,367.44 (299,527.56)	101,019.78
ID No. 1 c treet, Si 77002	Wend	9	69	69	ŝ	69	69	\$	\$	የ የ የ የ	\$
Owner: Harris County MUD No. 132 c/o Myrte Cruz Inc 3401 Louisiana Street, Suite 400 Houston, Texas 77002	Attention:	Pay Estimate No.	Original Contract Amount:	Change Orders:	Current Contract Amount:	Completed to Date:	Retainage 10%	Bałance:	Less Previous Payments:	Materials on Hand from PE1 Materials on Hand from PE5 Less Materials on Hand:	Current Payment Due:

24 Calendar Days 0 Calendar Days 210 Calendar Days 172 Calendar Days 38 Calendar Days Contractor: Android Construction Services, LLC 09/01/21 - 09/30/21 March 29, 2021 April 12, 2021 Joe Gordin 7587-00 Angleton, Texas 77515 16195 S Hwy 288 Requested Time Extensions: Approved Extensions: Attention: Notice to Proceed: Estimate Period: Time Remaining: Contract Date: Contract Time: Time Charged: BGE Job No.

Gary L. Goessler, PE Project Manager, Construction Management TBPE Registration No. F-1046

10/7/21 XXXX

Recommended for Approval:



T. Gray Utility & Rehab Co., LLC P.O. Box 2176

Invoice

 Date
 Invoice #

 9/24/2021
 HCMUD132.03

Bill To

HC MUD No. 132 c/o BGE, Inc.

Ship To

District Maintenance Services Harris Co. MUD No. 132 PM: Chase Harmon

		P.O. No.	Terms	5	Due	e Date	Sh	nip Via
		Nick Bailey	Net 30		10/2	24/2021	T. G	iray Crew
Item	Description		Qty	Rate	e	Pay Un	it	Amount
Mobilization 001	Mobilization 24" CMP Storm Sewer Outfall Point Repai Includes labor, materials, equipment for th CMP up to 8 LF	r e repair of existing 24"	1	500 9,310	0.00 L 0.00 L	.S .S		500.0 9,310.0
Clean & C	Post -TV of 24" CMP repair on storm sewe	r, per LS	- 1	1,000	D.00 L	S		1,000.00
	, v							
	ä		K					
	5							
hank you for	your business.		h	To	otal			\$10,810.00

Phone #	Fax #
2814550899	7133534141